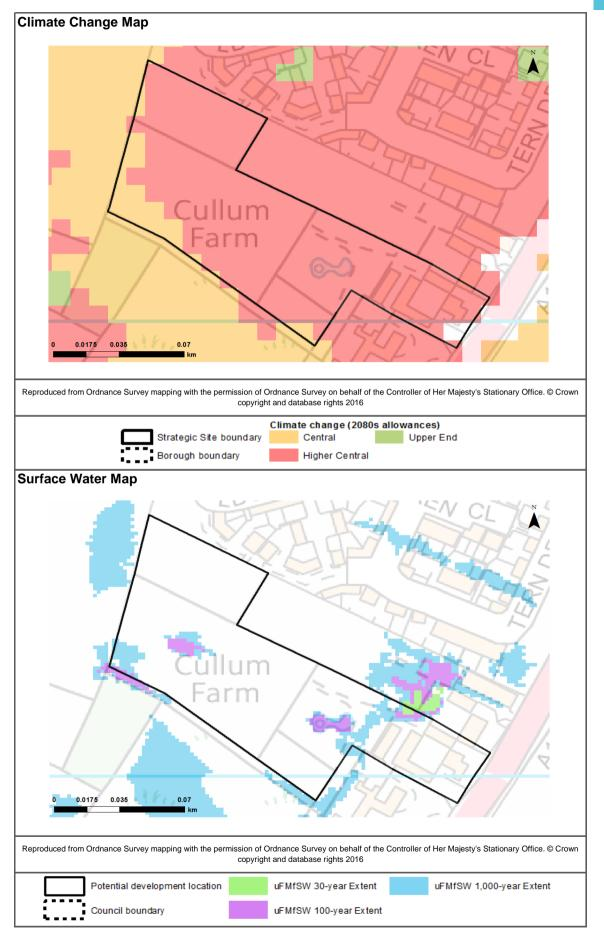
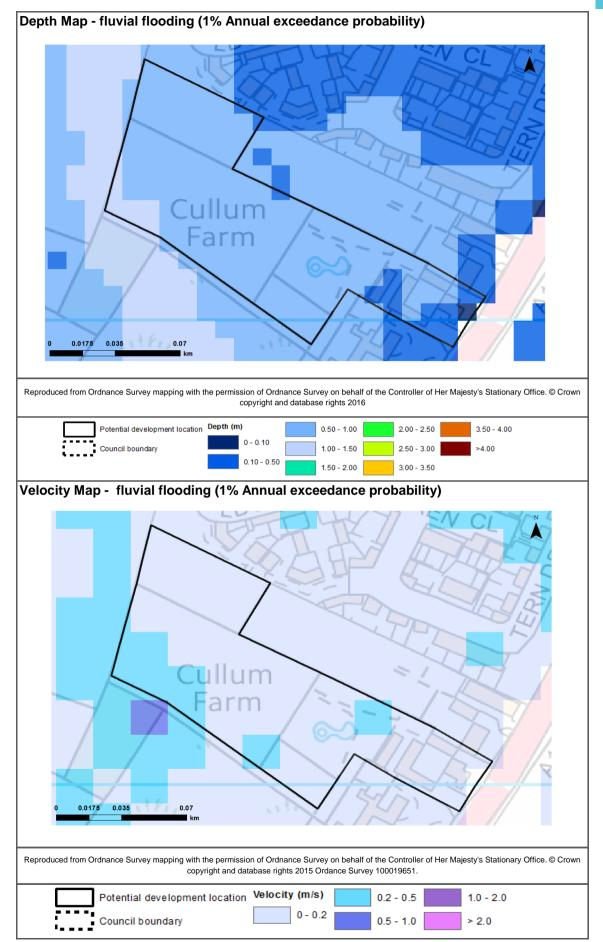


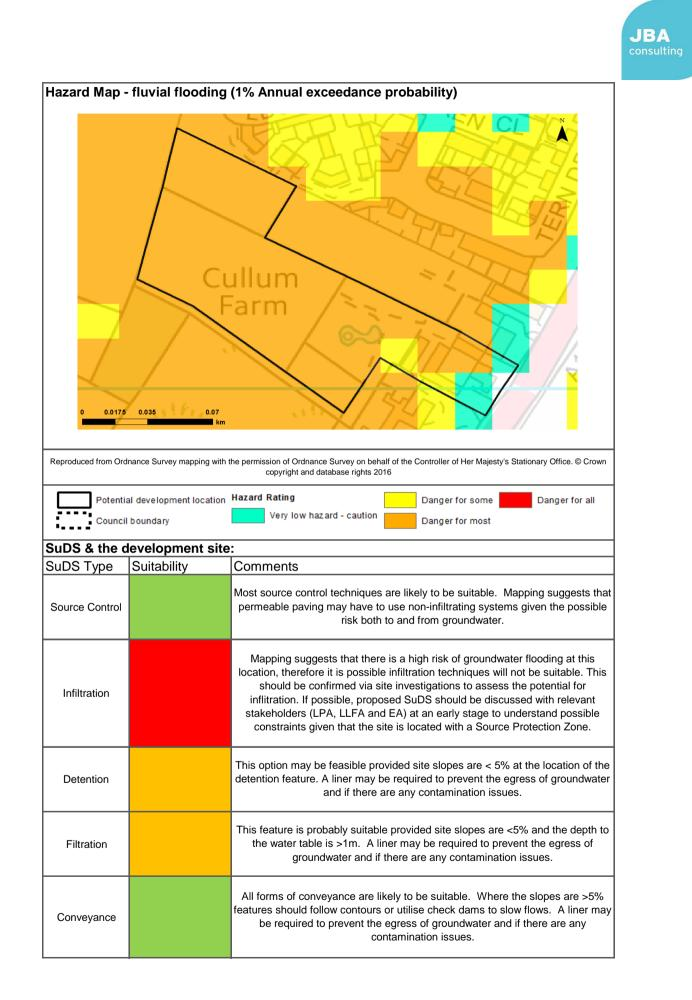
JBA











Drainage strategies should demonstrate that an appropriate number of treatment stages have been delivered. This depends on the factors such as the type of development, primary source of runoff and likelihood of contamination. Guidance should be sought from the LLFA and other guidance documents such as the CIRIA SuDS Manual (C753).

The site is located within a Source Protection Zone. As such, infiltration techniques should only be used where there are suitable levels of treatment, although it is possible that infiltration may not be permitted. Proposed SuDS should be discussed with relevant stakeholders (LPA, LLFA and EA) at an early stage to understand possible constraints

# Flood Defences:

There are no flood defences at this site, but there are defences with a 1% AEP Standard of Protection on the right bank of the River Great Ouse.

### **Emergency Planning:**

This site is covered by the St Ives Flood Warning Area.

#### Access & Egress:

Access to the site will be affected during a 0.1% AEP event.

#### **Climate Change:**

Modelling shows the site is currently unaffected by flooding from a 1% AEP **defended** event; howver, when the 2080s climate change allowances are applied the site is shown to be inndated by flood water as a result of the defences being overtopped.

## Implications for Development:

The whole of the site is located in Flood Zone 2 and 3; therefore the amount and type of development may be limited. This is partcularly important due to the lack of safe access and egress when the River Great Ouse is in flood. Given the whole of the site is within flood zone 2 and 3 flood compensation will be required on a level for level volume for volume basis for any proposed loss of floodplain. Therefore land within the vicinity and outside the proposed site may be required for flood compensation, see section 8.3.4 of the SFRA main report. Prospects for effective mitigation would need to be established before taking the site forward.

The site is, to some extent, afforded some protection from flood defences. These defences have a standard of protection of 1% AEP and therefore it is unlikely the site will flood until events of a magnitude higher than the 1% AEP flood. However, there is still a residual risk of flooding should the defence fail (breach) due to the potential for rapid inundation of water to the site. Climate change modelling also suggests that the defences may be overtopped in the future. Therefore, it is important that the defences in this area continue to be maintained in line with catchment poilicy and that any development accounts for the potential residual risk.

There is limited ability to apply the Sequential Approach within the site. Climate change may result in parts of the site becoming Functional Floodplain in the future.

Broadscale assessment of suitable SuDS has indicated a number of different types may be possible; however, given the whole of the site at risk from flooding, the type of SuDS system used may be influenced by amount of land available; depending on the system used there may be an impact on the amount of land available for development and the cost of development. Currently there is no surface water risk in the site therefore development will need to ensure that the level of surface water does not increase and that there is no impact on land elsewhere or on levels in the receiving watercourse.

The site is covered by the Environment Agency's Flood Warning Service. Should development take place, it should be signed up the the Flood Warning Service; however, it should be noted that warnings can not be provided in the event of failure of a defence. Given the risk to access and egress, development should consider provision of safe refuge in the event that evcuation is not possible.

## **Guidance for Developers:**

Mapping in this table is based on results from the Environment Agency's Downstream Ouse 1D-2D model.

At the planning application stage, a site-specific flood risk assessment will be required if any development is located within Flood Zones 2 and 3. Where a site specific FRA has produced modelling outlines which differ from the Flood Map for Planning then a full evidence based review would be required; where this is acceptable to the EA then amendments to the Flood Map for Planning may take place.

Resilience measures will be required if buildings are situated in the flood risk area.

The peak flows on the River Great Ouse should be considered when considering drainage.

Assessment for runoff should include allowance for climate change effects.

New or re-development should adopt exemplar source control SuDS techniques to reduce the risk of frequent low impact flooding due to post-development runoff.

Onsite attenuation schemes would need to be tested against the hydrographs of the River Great Ouse to ensure flows are not exacerbated downstream within the catchment.

Safe access and egress will need to be demonstrated particularly in the event of failure of flood defences; currently access and egress is affected by fluvial flooding from a 1% AEP event (undefended).

New development must seek opportunities to reduce overall level of flood risk at the site, for example by:

- o Reducing volume and rate of runoff
- o Relocating development to zones with lower flood risk

o Creating space for flooding.

- o Green infrastructure should be considered within the mitigation measures for surface water runoff
- from potential development and consider using Flood Zones 2 and 3 as public open space.

Consultation with the Local Authority and the Environment Agency should be undertaken at an early stage.

JBA