Huntingdonshire Local Plan to 2036 Examination

EXAM/46: Representations to the Proposed Main Modifications 2018 Consultation (in Document Order)

Part 2 of 3 – MM2 to MM2

Huntingdonshire District Council February 2018



Family or Company Name: Anglian Water PMM: MM2

Comment

Consultee	Mr Stewart Patience (875884)
Email Address	
Company / Organisation	Anglian Water
Address	
	· ·
Event Name	Proposed Main Modifications 2018
Comment by	Anglian Water (Mr Stewart Patience - 875884)
Comment ID	PMM2018:6
Response Date	08/01/19 14:14
Consultation Point	Proposed Main Modification 2 (View)
Status	Processed
Submission Type	Web
Version	0.3

Please tell us whether you support or object to this proposed main modification. Please note: **Support:** if you select support you will be stating that you think this proposed main modification is both **sound** and **legally compliant**. **Object:** if you select object you will be stating that you think this proposed main modification is either **unsound** and/ or is **not legally compliant**.

Do you

Support

It is important to understand how you think this proposed main modification is not sound. Please refer to the 'Proposed Submission Representations Advice Note' for more information about the options here. Please tick all that apply.

Do you consider this proposed main modification is not sound because it is not...

Please enter your representation here. You should say why you either support this proposed main modification or why you think it is not sound and/ or not legally compliant.

Please note: There are no limits on the length of representations but please be as concise as possible, including only that which is necessary to explain your representation. You can support your representation with supporting documents if you wish (see below) but please include clear references and reasoning as to why any attachments support your representation.

Note: Any representations that rely entirely on supporting documents and state 'See attached report' or similar for this question will not be accepted.

Please enter your representation here.

Anglian Water welcomes the proposed modification to the wording of second paragraph of Policy LP3. The proposed wording is consistent with that suggested by Anglian Water as part of our response to the Proposed Submission Local Plan and included in the agreed Statement of Common Ground for Policy LP3. This modification addresses our previous concerns relating to Policy LP3 of Proposed Submission Local Plan.

Summary

Support Main Modification 2.

Family or Company Name: Anglian Water PMM: MM3

Comment

Consultee	Mr Stewart Patience (875884)
Email Address	
Company / Organisation	Anglian Water
Address	
	· ·
Event Name	Proposed Main Modifications 2018
Comment by	Anglian Water (Mr Stewart Patience - 875884)
Comment ID	PMM2018:7
Response Date	08/01/19 14:14
Consultation Point	Proposed Main Modification 3 (View)
Status	Processed
Submission Type	Web
Version	0.4

Please tell us whether you support or object to this proposed main modification. Please note: **Support:** if you select support you will be stating that you think this proposed main modification is both **sound** and **legally compliant**. **Object:** if you select object you will be stating that you think this proposed main modification is either **unsound** and/ or is **not legally compliant**.

Do you	Object

Do you consider this proposed main modification Not Sound **to be sound?**

It is important to understand how you think this proposed main modification is not sound. Please refer to the 'Proposed Submission Representations Advice Note' for more information about the options here. Please tick all that apply.

Do you consider this proposed main modification . Effective is not sound because it is not...

Please say whether you think this proposed main modification is legally compliant. Please refer to the 'Proposed Submission Representations Advice Note' for more information about the issues covered by legal compliance.

Do you consider this proposed main modification Legally compliant **to be legally compliant?**

Please enter your representation here. You should say why you either support this proposed main modification or why you think it is not sound and/ or not legally compliant.

Please note: There are no limits on the length of representations but please be as concise as possible, including only that which is necessary to explain your representation. You can support your representation with supporting documents if you wish (see below) but please include clear references and reasoning as to why any attachments support your representation.

Note: Any representations that rely entirely on supporting documents and state 'See attached report' or similar for this question will not be accepted.

Please enter your representation here.

We note that a modification is proposed in response to comments from the Environment Agency and Cambridgeshire County Council as LLFA to include additional supporting text relating to surface water management. Anglian Water is generally supportive of the proposed new paragraph as currently drafted. The term rainwater harvesting is used in relation to surface water attenuation (first bullet point of the new paragraph). Both stormwater and rainwater harvesting can contribute to surface water attenuation, if they are designed to do so. It is suggested that reference should also be made to stormwater harvesting (which is collecting the surface water runoff) as well as rainwater harvesting (which only collects the rainwater from roof areas) for the reasons set out above.

Please tell us whether changes can be made to address the issue(s) you have identified.

Can the issue(s) you have identified be addressed Yes by making changes to the proposed main modification?

Please tell us what changes would address the issue(s) that you have identified.

You should say why these changes will make this proposed main modification sound and/ or legally compliant.

It would be helpful if you could include revised wording of any policy or text. Please identify additional text by underlining it (**U**) and identifying any text to be deleted by striking it through (**ABC**).

What changes would address the issue(s) that you have identified?

- It is therefore proposed that the text of the first bullet point of new paragraph be amended as follows:
- '• additional surface water attenuation through SuDS and rainwater and stormwater harvesting;'

Summary

Generally supportive of Main Modification 3, although the text of the first bullet point of new paragraph be amended as follows: 'additional surface water attenuation through SuDS and rainwater and stormwater harvesting;'

Family or Company Name: Natural England PMM: MM3

Comment

Consultee	Janet Nuttall (34468)
Email Address	
Company / Organisation	Natural England
Address	
Event Name	Proposed Main Modifications 2018
Comment by	Natural England (Janet Nuttall - 34468)
Comment ID	PMM2018:68
Response Date	29/01/19 15:51
Consultation Point	Proposed Main Modification 3 (View)
Status	Processed
Submission Type	Email
Version	0.5
Files	Nuttall for Natural England Redacted.pdf

Please tell us whether you support or object to this proposed main modification. Please note: **Support:** if you select support you will be stating that you think this proposed main modification is both **sound** and **legally compliant**. **Object:** if you select object you will be stating that you think this proposed main modification is either **unsound** and/ or is **not legally compliant**.

Do you

Support

It is important to understand how you think this proposed main modification is not sound. Please refer to the 'Proposed Submission Representations Advice Note' for more information about the options here. Please tick all that apply.

Do you consider this proposed main modification is not sound because it is not...

Please enter your representation here. You should say why you either support this proposed main modification or why you think it is not sound and/ or not legally compliant.

Please note: There are no limits on the length of representations but please be as concise as possible, including only that which is necessary to explain your representation. You can support your representation with supporting documents if you wish (see below) but please include clear references and reasoning as to why any attachments support your representation.

Note: Any representations that rely entirely on supporting documents and state 'See attached report' or similar for this question will not be accepted.

Please enter your representation here.

MM3 – Natural England supports the inclusion of an additional paragraph within Policy LP 5 Flood Risk to require development to demonstrate how opportunities for flood risk management, multi-functional flood storage, SUDS and rainwater harvesting have been considered. This will help to ensure the delivery additional benefits to the natural environment including biodiversity enhancements and climate change mitigation.

Summary

Natural England supports the inclusion of the additional paragraph. This will help to ensure the delivery of additional benefits to the natural environment including biodiversity enhancements and climate change mitigation.



Local Plans Team Huntingdonshire District Council

Customer Services Hornbeam House Crewe Business Park Electra Way Crewe Cheshire CW1 6GJ

T 0300 060 3900

Dear Sir/Madam

Thank you for consulting Natural England on the above in your email of 10 December 2018.

You will be aware that Natural England has provided comments during earlier consultation stages of the Huntingdonshire Local Plan preparation process including comments at the submission stage, in our letter dated 5 February 2018 (ref. 234429), and written representations submitted for the examination. Our comments on proposed modifications relevant to our natural environment, and the accompanying HRA and SA, are provided below.

MM3 – Natural England supports the inclusion of an additional paragraph within Policy LP 5 Flood Risk to require development to demonstrate how opportunities for flood risk management, multi-functional flood storage, SUDS and rainwater harvesting have been considered. This will help to ensure the delivery additional benefits to the natural environment including biodiversity enhancements and climate change mitigation.

MM14 - we welcome inclusion of additional text within policy LP 32 Biodiversity and Geodiversity to clarify the package of on and off-site mitigation and monitoring measures that developers may be expected to deliver, or provide a contribution towards their delivery, to address impacts to designated sites.

MM21 – Natural England is disappointed with the amendment to Policy HU10 to significantly reduce the Hinchingbrooke Country Park Extension area from 44ha to 27.5ha. We have provided further comments on this in response to the Habitats Regulations Assessment. However, we welcome the proposed provision of additional pedestrian paths, including a north to south route via the eastern edge of the island.

The Proposed Main Modifications 2018 Habitats Regulations Assessment identifies marginally positive effects for European sites, particularly Portholme Special Area of Conservation (SAC). This is considered to be largely due to MM1 which reduces the anticipated number of housing completions within the plan period, particularly around the Huntingdon Spatial Planning Area. The HRA indicates that this will have potentially positive effects for Portholme in terms of reduced airborne pollution, reduced pressure for recreational use, reduced overall risk of flooding and reduced risk of impacts from reduced water quality. Natural England's advice is that the HRA should assess the effects of significantly reducing the area of the Hinchingbrooke Country Park Extension, through MM21, given that this is a key measure for mitigating the recreational impacts

of Plan development on Portholme SAC. Clarification should be provided to demonstrate that this 'reduced mitigation' is proportionately offset by a reduction in the number of housing completions through the plan period.

We agree that the clearer guidance on flood risk assessments and requirement for climate change predictions to be taken into account, introduced through MM3, will have potentially positive effects on Portholme SAC and the Ouse Washes SAC, SPA and Ramsar site through reduced impact on water quality.

Subject to clarification relating to MM21, discussed above, Natural England is generally supportive of the HRA conclusion that proposed main modifications will not result in any adverse effect on the ecological integrity of any designated site addressed in the HRA. Since the proposed main modifications do not introduce any new development site allocations the no adverse effect conclusion of the Local Plan HRA therefore remains unchanged.

The Proposed Main Modifications 2018 Sustainability Appraisal identifies the need for further appraisal of the sustainability implications of a number of the proposed main modifications. Whilst we are satisfied that most of the modifications will not give rise to additional significant environmental impact we are not convinced that MM21, which significantly reduces the area of the proposed Hinchingbrooke Country Park Extension, does not reduce the social and environmental benefits that could be achieved. Natural England welcomes the recommendation for further appraisal of the effects of MM21 given the 'mitigation' that the Country Park Extension is expected to provide through creation of alternative open space: this seeks to divert additional recreational pressure, through Plan development, away from more sensitive areas of the green infrastructure network, including European and nationally designated sites. The need for developments to deliver additional green infrastructure, in lieu of that 'lost' through MM21, should be considered in light of the need for adequate mitigation to address the effects of recreational pressure on European and nationally designated sites. The Sustainability Appraisal should be revised to provide clarification on this issue.

I hope you will find our detailed comments helpful. For any queries relating to the specific advice in this letter <u>only</u> please contact **and the specific advice**. For any new consultations, or to provide further information on this consultation please send your correspondences to <u>consultations@naturalengland.org.uk</u>.

Yours sincerely

Janet Nuttall Sustainable Land Use Adviser Family or Company Name: Endurance Estates and Edmund Thornhill Agent: Bidwells (Skinner, Lisa) PMM: MM4

Comment

Agent	Mrs Lisa Skinner (1057031)
Email Address	
Company / Organisation	Bidwells
Address	
Consultee	Endurance Estates &Edmund Thornhill (1152129)
Company / Organisation	Endurance Estates and Edmund Thornhill
Address	c/o agent * *
Event Name	Proposed Main Modifications 2018
Comment by	Endurance Estates and Edmund Thornhill (Endurance Estates &Edmund Thornhill - 1152129)
Comment ID	PMM2018:44
Response Date	28/01/19 10:08
Consultation Point	Proposed Main Modification 4 (View)
Status	Processed
Submission Type	Email
Version	0.7
Files	Skinner for Endurance Estates Redacted.pdf Skinner for Endurance Estates - Appendix 1.pdf Skinner for Endurance Estates - Appendix 2.pdf

Please tell us whether you support or object to this proposed main modification. Please note: **Support:** if you select support you will be stating that you think this proposed main modification is both **sound** and **legally compliant**. **Object:** if you select object you will be stating that you think this proposed main modification is either **unsound** and/ or is **not legally compliant**.

Do you

Object

Do you consider this proposed main modification Not Sound **to be sound?**

Page 321

It is important to understand how you think this proposed main modification is not sound. Please refer to the 'Proposed Submission Representations Advice Note' for more information about the options here. Please tick all that apply.

Do you consider this proposed main modification is not sound because it is not		Positively prepared Justified Effective Consistent with national policy
	•	Concisione war national policy

Please enter your representation here. You should say why you either support this proposed main modification or why you think it is not sound and/ or not legally compliant.

Please note: There are no limits on the length of representations but please be as concise as possible, including only that which is necessary to explain your representation. You can support your representation with supporting documents if you wish (see below) but please include clear references and reasoning as to why any attachments support your representation.

Note: Any representations that rely entirely on supporting documents and state 'See attached report' or similar for this question will not be accepted.

Please enter your representation here.

We continue to support the broad strategy for growth that seeks to meet the objectively assessed needs for development through a strategy that aims to balance providing a deliverable, sustainable pattern of future development whilst ensuring choice and diversity in the market. In a rural district, the distribution of growth is critical to achieve a balanced, sustainable pattern of development that allows rural growth that would complement the main strategic sites and key service centres. The local service centre hierarchy included site allocations and with the removal of this category, there are no allocated sites within the wider rural area. We believe the approach within the main modification will restrict the growth and vitality of the rural settlements and adversely impact diversity in the housing supply. It will have a negative impact on the sustainability of rural villages. We therefore believe the fundamental aims of the Council's housing strategy will not be achieved or the requirements to promote sustainable development in rural areas. The following paragraphs of NPPF 2018 are directly relevant: Paragraph 78: "To promote sustainable development in rural areas, housing should be located where it will enhance or maintain the vitality of rural communities. Planning policies should identify opportunities for villages to grow and thrive, especially where this will support local services. Where there are groups of smaller settlements, development in one village may support services in a village nearby." Paragraph 84 "Planning policies and decisions should recognise that sites to meet local business and community needs in rural areas may have to be found adjacent to or beyond existing settlements, and in locations that are not well served by public transport. In these circumstances it will be important to ensure that development is sensitive to its surroundings, does not have an unacceptable impact on local roads and exploits any opportunities to make a location more sustainable (for example by improving the scope for access on foot, by cycling or by public transport). The use of previously developed land, and sites that are physically well-related to existing settlements, should be encouraged where suitable opportunities exist." During the Examination in Public, the Council produced up to date evidence of the services and facilities at the Local Service Centres and other key small settlements such as Offord D'Arcy. The Council accepted that within the small settlement category, the level of services and facilities available in the villages varied significantly with the largest supporting a primary school, village shop and public hall etc and the smallest having virtually none at all. The distinction between the local service centre and small settlements was seen as key to delivering development in the rural area, as sites were allocated for housing developments within the local service centre but not the small settlements. The main modifications suggest the deletion of the local service centres but without modifying the approach to development within the small settlements. The suggested approach restricts development to strategic sites and seven key service centres. In a rural area, this strategy fails to identify growth within other settlements and therefore will act as a constraint to development within what is a rural district. This will restrict and not support the approach identified to support a thriving rural economy and the guidance provided within the NPPF. This is particularly relevant in the case of Offord D'Arcy given the range of services and facilities that are already available in the settlement. Our client's site is available to deliver now and there are no constraints to development as identified in the supporting documents that formed part of our previous submission for the Regulation 19

consultation. Whilst we support the broad approach to a settlement hierarchy, we strongly object to the distribution of growth and believe this is contrary to the aim to support a thriving rural economy. The removal of the Local Service Centre Category, without differentiation within the small settlements policy and the fact that no allocations are included within this policy, is considered not to be the most appropriate strategy or is justified against reasonable alternatives. The deletion of allocated sites other than the higher settlement hierarchies will not deliver a balanced approach to housing delivery or meet the aims of the Local Plan. The Plan relies heavily on the larger sites coming forward to deliver housing and this can often be restricted due to the delivery of infrastructure. Smaller site allocations would provide a variety of delivery without such constraints and a broader market offering. We therefore believe this policy should be amended and a tiered approach introduced that accurately reflects the sustainability of each village in respect of services and facilities. In the higher order villages, such as Offord D'Arcy, allocations should be included that would allow some development to come forward other than solely rural exception sites. This would provide certainty and ensure deliverability for the overall housing strategy and support rural communities. Without such allocations, the policy for development in small settlements reverts to a rural housing exceptions policy. As stated in our previous representations, there is a limited housing stock in rural areas and this is acknowledged in the document, Towards a one nation economy, 2015. The Council has also accepted that new dwellings would be required to maintain services due to the decline in household size. This is further expanded upon in the document produced by the County Land & Business Association (CLA), Sustainable Villages -Making Rural Communities Fit for the Future, that is attached as an Appendix 2 to this letter. In summary, the document looks at sustainable villages and making rural communities fit for the future. The Council has stated at paragraph 4.105 that that no allocations were made within small settlements due to the need to travel to access services and facilities elsewhere on a regular basis. However, it was clear at the Examination in Public that the assessments for each village were inaccurate. The latest evidence clearly demonstrates that small settlements such as Offord D'Arcy are sustainable, and they support the day to day needs of their residents, providing key services such as a primary school and also support other villages. In the case of Offord D'Arcy, there is a wide range of community facilities that include a primary school, a public house, village hall, village shop, recreation ground, three churches, children's clothes shop, gift shop, two garages that operate MOT's and services and a nursery school. Paragraph 78 of the NPPF clearly supports development in a village of this nature and acknowledges that in rural areas development in one village may support services in a village nearby. Conclusion The main modifications are therefore considered to be contrary to Government Guidance and would not deliver the housing as required to meet the Council's overall strategy. We believe the amendments requested to the small settlements policy are essential to ensure the Plan meets the four tests: • Positively prepared; • Justified; • Effective; and • Consistent with National Policy Without the amendments requested, the Plan in our view is not sound. The current approach would: • Not support a thriving rural area; • Adversely affect the choice and availability of housing in a rural area; • Restrict development in small settlements that are clearly sustainable and already support other villages within the community that offer practically no services or facilities. The amendments requested would lead to a positive approach being taken to deliver sustainable development in the in the rural area. It would avoid uncertainty and create equal opportunities.

Please tell us whether changes can be made to address the issue(s) you have identified.

Can the issue(s) you have identified be addressed Yes by making changes to the proposed main modification?

Please tell us what changes would address the issue(s) that you have identified.

You should say why these changes will make this proposed main modification sound and/ or legally compliant.

It would be helpful if you could include revised wording of any policy or text. Please identify additional text by underlining it (**U**) and identifying any text to be deleted by striking it through (**ABC**).

What changes would address the issue(s) that you have identified?

We therefore believe this policy should be amended and a tiered approach introduced that accurately reflects the sustainability of each village in respect of services and facilities. In the higher order villages, such as Offord D'Arcy, allocations should be included that would allow some development to come forward other than solely rural exception sites. This would provide certainty and ensure deliverability

for the overall housing strategy and support rural communities. Without such allocations, the policy for development in small settlements reverts to a rural housing exceptions policy.

Summary

The main modifications are contrary to Government Guidance (NPPF 78 and 84) and would not deliver the housing to meet the Council's overall strategy. As stated in our previous representations, there is a limited housing stock in rural areas and this is acknowledged in the document, Towards a one nation economy, 2015. The following amendments to the small settlements policy are essential to ensure the Plan meets the four tests of soundness. • Identify growth within other settlements. • Introduce a tiered approach that accurately reflects the sustainability of each village in respect of services and facilities. Higher order villages should then include allocations. • Offord D'Arcy has a range of services and facilities. Land off Graveley Road, Offord D'Arcy should be included as an allocation is available to deliver now and there are no constraints to development as identified in the supporting documents that formed part of our previous submission for the Regulation 19 consultation. Without the amendments requested, the Plan in our view is not sound. The current approach would: • Not support a thriving rural area; • Adversely affect the choice and availability of housing in a rural area; • Restrict development in small settlements that are clearly sustainable and already support other villages within the community that offer practically no services or facilities. Family or Company Name: Godfrey, Jane Agent: PlanSurv Ltd (Hendry, Michael) PMM: MM4

Comment

Agent	Mr Michael Hendry (772729)
Email Address	
Company / Organisation	PlanSurv Ltd
Address	
Consultee	Ms Jane Godfrey (1196923)
Address	
Event Name	Proposed Main Modifications 2018
Comment by	Ms Jane Godfrey (1196923)
Comment ID	PMM2018:14
Response Date	22/01/19 15:41
Consultation Point	Proposed Main Modification 4 (View)
Status	Processed
Submission Type	Web
Version	0.3

Please tell us whether you support or object to this proposed main modification. Please note: **Support:** if you select support you will be stating that you think this proposed main modification is both **sound** and **legally compliant**. **Object:** if you select object you will be stating that you think this proposed main modification is either **unsound** and/ or is **not legally compliant**.

Do you

Object

Do you consider this proposed main modification Not Sound to be sound?

It is important to understand how you think this proposed main modification is not sound. Please refer to the 'Proposed Submission Representations Advice Note' for more information about the options here. Please tick all that apply.

Do you consider this proposed main modification	•	Justified
is not sound because it is not	•	Effective

Page 325

Please enter your representation here. You should say why you either support this proposed main modification or why you think it is not sound and/ or not legally compliant.

Please note: There are no limits on the length of representations but please be as concise as possible, including only that which is necessary to explain your representation. You can support your representation with supporting documents if you wish (see below) but please include clear references and reasoning as to why any attachments support your representation.

Note: Any representations that rely entirely on supporting documents and state 'See attached report' or similar for this question will not be accepted.

Please enter your representation here.

The removal of the reference to Local Service Centres in Main Modification 4 that reflects the proposed removal of that tier of the settlement hierarchy in Main Modification 1 should not be made as the removal is considered unjustified and will negatively affect the Plan's effectiveness in delivering the necessary growth and maintaining and enhancing the sustainability of the settlements.

Please tell us whether changes can be made to address the issue(s) you have identified.

Can the issue(s) you have identified be addressed Yes by making changes to the proposed main modification?

Please tell us what changes would address the issue(s) that you have identified.

You should say why these changes will make this proposed main modification sound and/ or legally compliant.

It would be helpful if you could include revised wording of any policy or text. Please identify additional text by underlining it (**U**) and identifying any text to be deleted by striking it through (**ABC**).

What changes would address the issue(s) that you have identified?

Main Modification 4 should not be made.

Summary

Object to Main Modification 4. It is considered unjustified and will negatively affect the Plan's effectiveness in delivering the necessary growth and maintaining and enhancing the sustainability of the settlements.

Family or Company Name: Homes England Agent: AECOM (Carlisle, David) PMM: MM5

Comment

Agent	David Carlisle (1098957)
Email Address	
Company / Organisation	AECOM
Address	
Consultee	Claire Hupton (1095549)
Email Address	
Company / Organisation	Homes Engalnd (formerly Homes and Communities Agency)
Address	* * *
Event Name	Proposed Main Modifications 2018
Comment by	Homes Engalnd (formerly Homes and Communities Agency) (Claire Hupton - 1095549)
Comment ID	PMM2018:80
Response Date	29/01/19 14:28
Consultation Point	Proposed Main Modification 5 (View)
Status	Processed
Submission Type	Email
Version	0.6
Files	Carlisle, AECOM for Homes England.pdf

Please tell us whether you support or object to this proposed main modification. Please note: **Support:** if you select support you will be stating that you think this proposed main modification is both **sound** and **legally compliant**. **Object:** if you select object you will be stating that you think this proposed main modification is either **unsound** and/ or is **not legally compliant**.

Do you

Object

It is important to understand how you think this proposed main modification is not sound. Please refer to the 'Proposed Submission Representations Advice Note' for more information about the options here. Please tick all that apply.

Page 327

Do you consider this proposed main modification is not sound because it is not...

Please enter your representation here. You should say why you either support this proposed main modification or why you think it is not sound and/ or not legally compliant.

Please note: There are no limits on the length of representations but please be as concise as possible, including only that which is necessary to explain your representation. You can support your representation with supporting documents if you wish (see below) but please include clear references and reasoning as to why any attachments support your representation.

Note: Any representations that rely entirely on supporting documents and state 'See attached report' or similar for this question will not be accepted.

Please enter your representation here.

Proposed Main Modification reference number: MM29; and MM5 Local Plan page: 209 - 210; and page 49. Policy/paragraph: SI4 Former Car Showroom and paragraphs 11.20 to 11.28; and Figure 2 Key Diagram. The removal of allocation SI4 (Former Car Showroom) from the Local Plan (MM29) leaves the St Ives SPA with only two recognised residential allocations in which to deliver circa 150 dwellings. The modification would result in an overall reduction of 50 units for the St Ives SPA to 430 units. The related modifications to Figure 2: Key Diagram (MM5) illustrate that proportionally the St Ives SPA is contributing very few new homes in comparison to the other SPAs and in light of the services available within the settlement. In this respect, Homes England disagrees with the conclusion of the 'Proposed Main Modifications 2018 Sustainability Appraisal' ('the SA') which does not explicitly address this 50 unit reduction in relation to the wider SPA and development strategy (p4): "No change to the SA findings." However, the SA did find when assessing the removal of SI4 in isolation (MM29) that: "The removal of the allocation reduces the certainty of housing provision within St Ives". Following the removal SI4 (Former Car Showroom), the Field site (SI 1) is St Ives principal allocation for major new housing growth. The SA reaffirms that (p87): 'This area [SI1] offers a sustainable opportunity for growing St Ives together with providing additional green infrastructure'. Of the approximately 400 new homes allocated in SI 1 (St Ives West), planning permission is in place for 281 dwellings that make up the wider allocation. As such the Field site is the only available allocated parcel in the SPA that can make a meaningful contribution to meeting the District's housing needs over the coming plan period and is available now. The other much smaller allocation (SI 2) is contingent on alternative improved provision of pitches, whereas Homes England's land does not carry any such constraints or dependencies. This greater reliance on SI1, as a consequence of S14's removal, intensifies the issues raised previously in Homes England's representations and hearing statements - namely the embargo on development placed on the entire eastern extent of the Field site. Homes England's view is that this makes the plan less effective and more inflexible. The only options available to make the plan more effective at this stage of the examination would be to: (1) improve the clarity of SI1's supporting text and diagram; and (2) maintain St Ives SPA housing target at 480 units as submitted (with the 50 units from SI4 to be delivered on SI1). Critically, the illustrative diagram that accompanies policy SI1 should either be deleted or altered (see overleaf) via minor modifications. Homes England's landscape appraisal and preliminary masterplanning exercise demonstrates that the site could comfortably provide for the 50 units lost as a result of SI4's removal and still remain in conformity with the Development Plan. It is noted that it is outside the Inspector's remit to identify, or recommend changes to the Local Plan Policies Maps (namely the Proposals Map and Map 5). However, it is within the Inspector's gift (via the Inspector's Report) and Huntingdonshire District Council's ('HDC') remit (via the proposal of minor modifications) to help ensure the Development Plan remains internally consistent and provides clear guidance to both applicants and decision makers. The SI1 illustrative diagram predetermines the masterplanning exercise required under SI1 (clause a) and LP14, making the plan internally inconsistent. With the removal of SI4 it is even more important that SI1 is not unnecessarily hampered by onerous supporting text or the current depiction of the illustrative diagram. Extant policy within the Houghton Wyton Neighbourhood Plan (Policy HWNP 3: Anti - Coalescence) in combination with SI1 (clause g) provides the statutory framework for informing future applications and the development management process for this site. In the submitted Statement of Consultation (see p109-110 and p455-457), in respect of the Field Site, HDC state: 'detailed landscape negotiations' and 'further community involvement' are required. This flexibility is not reflected in policy SI 1's supporting text at present. In addition, the Local Plan was not amended following the detailed analysis provided by the Houghton and Wyton Neighbourhood Plan examiners. The two examiners both proposed modifications

that removed references to a strategic gap on the Field Site and both resisted wording and maps that would place an 'embargo' on development for the Field Site. Yet the submitted SI 1 illustrative diagram does place an embargo on the eastern side of the site without any statutory policy hooks and contrary to the landscape evidence and SI (clause g) - this is unjustified. How the plan can be made sound and the precise changes/wording that is being sought MM5 should be altered and maintain the St Ives SPA housing target as 480 units (as submitted). The use of the word 'approximately' under SI1 (1) allows sufficient flexibility for the allocation to help achieve this plan period SPA target. The plan would also benefit from minor modifications that would afford Homes England the flexibility to continue to explore development options for the most optimal use of the site, in compliance with the provisions of SI 1, LP2, LP11-LP14 and extant policy contained within the Houghton and Wyton Neighbourhood Plan (Policy HWNP3 Anti -coalescence). This will ensure the physical and visual separation of the Field Site and The Spires whilst still delivering much needed housing in St Ives. Placing an embargo on a large swathe of Homes England's landholding is not justified by the evidence (for the detailed reasons set out in our earlier Regulation 19 representations and Matter 8 Hearing Statement). Amending the illustrative diagram to provide greater flexibility would improve the effectiveness of the plan. The following minor modifications to the supporting text are also recommended: 11.4 ... The indicative illustration below summarises detailed urban design work setting out how development of the area could take place. Detailed scheme designs shall be established via a masterplan and public consultation in accordance with policies SI 1 and LP 14. 11.9 ... A substantial band of greenspace should be retained through the portion of the BBSRC field to the eastern of the derelict buildings extent of the Field site and up to the western edge of residential development at 'The Spires'... Finally, the illustrative diagram should be amended as follows (see overleaf - an enlarged 'New residential development' is proposed in compliance with SI1 clause g): Figure 1 SI 1 Proposed amendment to Illustrated Diagram

Supporting documents

If you would like you can support your representation with supporting documents. Please provide a description for any documents you upload and clearly reference them in your representation.

If you want to refer to a publication that is available elsewhere or that is subject to copyright that you do not control please provide a link to a website where it is available or give a full reference (including author(s), full title and date of publication) in your comment.

By submitting a supporting document you give permission for the council to use it for the purposes of drawing up planning policy for Huntingdonshire and to reproduce the document for such purposes.

Please note: There is no limit to the size of documents that can be uploaded but please only upload relevant documents and consider the use of extracts for long documents.

To upload more than one document first select your first document and upload it, then save your comment using the button at the bottom of the page. You can then select another document to upload.

Carlisle, AECOM for Homes England.pdf

Please tell us whether changes can be made to address the issue(s) you have identified.

Can the issue(s) you have identified be addressed Yes by making changes to the proposed main modification?

Please tell us what changes would address the issue(s) that you have identified.

You should say why these changes will make this proposed main modification sound and/ or legally compliant.

It would be helpful if you could include revised wording of any policy or text. Please identify additional text by underlining it (**U**) and identifying any text to be deleted by striking it through (**ABC**).

What changes would address the issue(s) that you have identified?

MM5 should be altered and maintain the St Ives SPA housing target as 480 units (as submitted). The use of the word 'approximately' under SI1 (1) allows sufficient flexibility for the allocation to help achieve this plan period SPA target.

Summary

Object to Main Modification 5. The removal of allocation SI4 (Former Car Showroom) from the Local Plan (MM29) leaves the St Ives SPA with only two recognised residential allocations. The modification would result in an overall reduction of 50 units for the St Ives SPA to 430 units. This greater reliance on SI1, as a consequence of S14's removal, intensifies the issues raised previously in Homes England's representations and hearing statements - namely the embargo on development placed on the entire eastern extent of the Field site. Homes England's view is that this makes the plan less effective and more inflexible. Modifications should be made to SI1 to address these issues. MM5 should be altered and maintain the St Ives SPA housing target as 480 units (as submitted).

Family or Company Name: Houghton & Wyton Parish Council PMM: MM5

Comment

Consultee	Miss Lois Dale (836660)
Email Address	
Company / Organisation	Houghton & Wyton Parish Council
Address	
Event Name	Proposed Main Modifications 2018
Comment by	Houghton & Wyton Parish Council (Miss Lois Dale - 836660)
Comment ID	PMM2018:30
Response Date	28/01/19 13:09
Consultation Point	Proposed Main Modification 5 (View)
Status	Processed
Submission Type	Web
Version	0.3

Please tell us whether you support or object to this proposed main modification. Please note: **Support:** if you select support you will be stating that you think this proposed main modification is both **sound** and **legally compliant**. **Object:** if you select object you will be stating that you think this proposed main modification is either **unsound** and/ or is **not legally compliant**.

Do you

Support

It is important to understand how you think this proposed main modification is not sound. Please refer to the 'Proposed Submission Representations Advice Note' for more information about the options here. Please tick all that apply.

Do you consider this proposed main modification is not sound because it is not...

Please enter your representation here. You should say why you either support this proposed main modification or why you think it is not sound and/ or not legally compliant.

Please note: There are no limits on the length of representations but please be as concise as possible, including only that which is necessary to explain your representation. You can support your representation with supporting documents if you wish (see below) but please include clear references and reasoning as to why any attachments support your representation.

Note: Any representations that rely entirely on supporting documents and state 'See attached report' or similar for this question will not be accepted.

Please enter your representation here.

Houghton & Wyton Parish Council support the reduction in housing in the St Ives SPA from 480 to 430 dwellings

Summary

Support Main Modification 5 and the reduction in housing from 480 to 430 dwellings.

Family or Company Name: Godfrey, Jane Agent: PlanSurv Ltd (Hendry, Michael) PMM: MM6

Comment

Agent	Mr Michael Hendry (772729)
Email Address	
Company / Organisation	PlanSurv Ltd
Address	
Consultee	Ms Jane Godfrey (1196923)
Address	
Event Name	Proposed Main Modifications 2018
Comment by	Ms Jane Godfrey (1196923)
Comment ID	PMM2018:16
Response Date	22/01/19 15:42
Consultation Point	Proposed Main Modification 6 (View)
Status	Processed
Submission Type	Web
Version	0.3

Please tell us whether you support or object to this proposed main modification. Please note: **Support:** if you select support you will be stating that you think this proposed main modification is both **sound** and **legally compliant**. **Object:** if you select object you will be stating that you think this proposed main modification is either **unsound** and/ or is **not legally compliant**.

Do you

Object

Do you consider this proposed main modification Not Sound to be sound?

It is important to understand how you think this proposed main modification is not sound. Please refer to the 'Proposed Submission Representations Advice Note' for more information about the options here. Please tick all that apply.

Do you consider this proposed main modification	•	Justified
is not sound because it is not	•	Effective

Page 333

Please enter your representation here. You should say why you either support this proposed main modification or why you think it is not sound and/ or not legally compliant.

Please note: There are no limits on the length of representations but please be as concise as possible, including only that which is necessary to explain your representation. You can support your representation with supporting documents if you wish (see below) but please include clear references and reasoning as to why any attachments support your representation.

Note: Any representations that rely entirely on supporting documents and state 'See attached report' or similar for this question will not be accepted.

Please enter your representation here.

The removal of the reference to Local Service Centres in Main Modification 6 that reflects the proposed removal of that tier of the settlement hierarchy in Main Modification 1 should not be made as the removal is unjustified and will negatively affect the Plan's effectiveness in delivering the necessary growth and maintaining and enhancing the sustainability of the settlements.

Please tell us whether changes can be made to address the issue(s) you have identified.

Can the issue(s) you have identified be addressed Yes by making changes to the proposed main modification?

Please tell us what changes would address the issue(s) that you have identified.

You should say why these changes will make this proposed main modification sound and/ or legally compliant.

It would be helpful if you could include revised wording of any policy or text. Please identify additional text by underlining it (**U**) and identifying any text to be deleted by striking it through (**ABC**).

What changes would address the issue(s) that you have identified?

Main Modification 6 should not be made.

Summary

Object to Main Modification 6. The removal of Local Service Centres is unjustified and will negatively affect the Plan's effectiveness in delivering the necessary growth and maintaining and enhancing the sustainability of the settlements.

Family or Company Name: Bluntisham Parish Council PMM: MM7

Comment

Consultee	Mrs Tracey Davidson (251454)
Email Address	
Company / Organisation	Bluntisham Parish Council
Address	
Event Name	Proposed Main Modifications 2018
Comment by	Bluntisham Parish Council (Mrs Tracey Davidson - 251454)
Comment ID	PMM2018:3
Response Date	08/01/19 11:46
Consultation Point	Proposed Main Modification 7 (View)
Status	Processed
Submission Type	Web
Version	0.4

Please tell us whether you support or object to this proposed main modification. Please note: **Support:** if you select support you will be stating that you think this proposed main modification is both **sound** and **legally compliant**. **Object:** if you select object you will be stating that you think this proposed main modification is either **unsound** and/ or is **not legally compliant**.

Do you

Support

It is important to understand how you think this proposed main modification is not sound. Please refer to the 'Proposed Submission Representations Advice Note' for more information about the options here. Please tick all that apply.

Do you consider this proposed main modification is not sound because it is not...

Please enter your representation here. You should say why you either support this proposed main modification or why you think it is not sound and/ or not legally compliant.

Please note: There are no limits on the length of representations but please be as concise as possible, including only that which is necessary to explain your representation. You can support your representation with supporting documents if you wish (see below) but please include clear references and reasoning as to why any attachments support your representation.

Note: Any representations that rely entirely on supporting documents and state 'See attached report' or similar for this question will not be accepted.

Please enter your representation here.

Bluntisham Parish Council support the following changes to the Local Plan 2036: MM7 - removal of the pages describing the Local Service Centre definition

Summary

Support Main Modification 7 and the removal of the Local Service Centre definition.

Family or Company Name: Conroy, Messrs M & N Agent: Brown & Co. (Pravin, Lydia) PMM: MM7

Comment

Agent	Lydia Pravin (1198346)
Email Address	
Address	
Consultee	Messrs M & N Conroy (1151536)
Address	
Event Name	Proposed Main Modifications 2018
Comment by	Messrs M & N Conroy (1151536)
Comment ID	PMM2018:38
Response Date	28/01/19 16:02
Consultation Point	Proposed Main Modification 7 (View)
Status	Processed
Submission Type	Email
Version	0.5
Files	<u>Pravin, Lydia for M</u>

Please tell us whether you support or object to this proposed main modification. Please note: **Support:** if you select support you will be stating that you think this proposed main modification is both **sound** and **legally compliant**. **Object:** if you select object you will be stating that you think this proposed main modification is either **unsound** and/ or is **not legally compliant**.

Do you

Object

Do you consider this proposed main modification Not Sound **to be sound?**

It is important to understand how you think this proposed main modification is not sound. Please refer to the 'Proposed Submission Representations Advice Note' for more information about the options here. Please tick all that apply.

Do you consider this proposed main modification is not sound because it is not...

Page 337

Please enter your representation here. You should say why you either support this proposed main modification or why you think it is not sound and/ or not legally compliant.

Please note: There are no limits on the length of representations but please be as concise as possible, including only that which is necessary to explain your representation. You can support your representation with supporting documents if you wish (see below) but please include clear references and reasoning as to why any attachments support your representation.

Note: Any representations that rely entirely on supporting documents and state 'See attached report' or similar for this question will not be accepted.

Please enter your representation here.

The deletion of the Local Service Centre designation (and associated allocations) reduces the flexibility of the plan, by limiting the opportunities for development to come forward at three villages. In order to ensure there is sufficient flexibility within the Local Plan further allocations should come forward in the most sustainable locations, such as the Spatial Planning Area of Huntingdon. Land at Green End, Great Stukeley is a logical extension that is well related to Huntingdon and is considered to be in a sustainable location for housing growth and should be allocated to ensure the Plan can be considered sound.

Supporting documents

If you would like you can support your representation with supporting documents. Please provide a description for any documents you upload and clearly reference them in your representation.

If you want to refer to a publication that is available elsewhere or that is subject to copyright that you do not control please provide a link to a website where it is available or give a full reference (including author(s), full title and date of publication) in your comment.

By submitting a supporting document you give permission for the council to use it for the purposes of drawing up planning policy for Huntingdonshire and to reproduce the document for such purposes.

Please note: There is no limit to the size of documents that can be uploaded but please only upload relevant documents and consider the use of extracts for long documents.

To upload more than one document first select your first document and upload it, then save your comment using the button at the bottom of the page. You can then select another document to upload.

Pravin, Lydia for M

Please tell us whether changes can be made to address the issue(s) you have identified.

Can the issue(s) you have identified be addressed Yes by making changes to the proposed main modification?

Please tell us what changes would address the issue(s) that you have identified.

You should say why these changes will make this proposed main modification sound and/ or legally compliant.

It would be helpful if you could include revised wording of any policy or text. Please identify additional text by underlining it (U) and identifying any text to be deleted by striking it through (**ABC**).

What changes would address the issue(s) that you have identified?

Include the Land at Green End, Great Stukeley as an allocation.

Summary

Object to Main Modification 7. The deletion of the Local Service Centre designation (and associated allocations) reduces the flexibility of the plan, by limiting the opportunities for development to come forward at three villages. To ensure flexibility within the Local Plan further allocations should come

forward in the most sustainable locations. Land at Green End, Great Stukeley is is considered to be in a sustainable location for housing growth and should be allocated to ensure the Plan can be considered sound.

Family or Company Name: Endurance Estates and Edmund Thornhill Agent: Bidwells (Skinner, Lisa) PMM: MM7

Comment

Agent	Mrs Lisa Skinner (1057031)
Email Address	
Company / Organisation	Bidwells
Address	
Consultee	Endurance Estates &Edmund Thornhill (1152129)
Company / Organisation	Endurance Estates and Edmund Thornhill
Address	c/o agent * *
Event Name	Proposed Main Modifications 2018
Comment by	Endurance Estates and Edmund Thornhill (Endurance Estates &Edmund Thornhill - 1152129)
Comment ID	PMM2018:45
Response Date	28/01/19 10:11
Consultation Point	Proposed Main Modification 7 (View)
Status	Processed
Submission Type	Email
Version	0.8
Files	Skinner for Endurance Estates - Appendix 1.pdf Skinner for Endurance Estates - Appendix 2.pdf Skinner for Endurance Estates Redacted.pdf

Please tell us whether you support or object to this proposed main modification. Please note: **Support:** if you select support you will be stating that you think this proposed main modification is both **sound** and **legally compliant**. **Object:** if you select object you will be stating that you think this proposed main modification is either **unsound** and/ or is **not legally compliant**.

Do you

Object

Do you consider this proposed main modification Not Sound **to be sound?**

Page 340

It is important to understand how you think this proposed main modification is not sound. Please refer to the 'Proposed Submission Representations Advice Note' for more information about the options here. Please tick all that apply.

Do you consider this proposed main modification is not sound because it is not		Positively prepared Justified Effective Consistent with national policy
	•	Concisione war national policy

Please enter your representation here. You should say why you either support this proposed main modification or why you think it is not sound and/ or not legally compliant.

Please note: There are no limits on the length of representations but please be as concise as possible, including only that which is necessary to explain your representation. You can support your representation with supporting documents if you wish (see below) but please include clear references and reasoning as to why any attachments support your representation.

Note: Any representations that rely entirely on supporting documents and state 'See attached report' or similar for this question will not be accepted.

Please enter your representation here.

We continue to support the broad strategy for growth that seeks to meet the objectively assessed needs for development through a strategy that aims to balance providing a deliverable, sustainable pattern of future development whilst ensuring choice and diversity in the market. In a rural district, the distribution of growth is critical to achieve a balanced, sustainable pattern of development that allows rural growth that would complement the main strategic sites and key service centres. The local service centre hierarchy included site allocations and with the removal of this category, there are no allocated sites within the wider rural area. We believe the approach within the main modification will restrict the growth and vitality of the rural settlements and adversely impact diversity in the housing supply. It will have a negative impact on the sustainability of rural villages. We therefore believe the fundamental aims of the Council's housing strategy will not be achieved or the requirements to promote sustainable development in rural areas. The following paragraphs of NPPF 2018 are directly relevant: Paragraph 78: "To promote sustainable development in rural areas, housing should be located where it will enhance or maintain the vitality of rural communities. Planning policies should identify opportunities for villages to grow and thrive, especially where this will support local services. Where there are groups of smaller settlements, development in one village may support services in a village nearby." Paragraph 84 "Planning policies and decisions should recognise that sites to meet local business and community needs in rural areas may have to be found adjacent to or beyond existing settlements, and in locations that are not well served by public transport. In these circumstances it will be important to ensure that development is sensitive to its surroundings, does not have an unacceptable impact on local roads and exploits any opportunities to make a location more sustainable (for example by improving the scope for access on foot, by cycling or by public transport). The use of previously developed land, and sites that are physically well-related to existing settlements, should be encouraged where suitable opportunities exist." During the Examination in Public, the Council produced up to date evidence of the services and facilities at the Local Service Centres and other key small settlements such as Offord D'Arcy. The Council accepted that within the small settlement category, the level of services and facilities available in the villages varied significantly with the largest supporting a primary school, village shop and public hall etc and the smallest having virtually none at all. The distinction between the local service centre and small settlements was seen as key to delivering development in the rural area, as sites were allocated for housing developments within the local service centre but not the small settlements. The main modifications suggest the deletion of the local service centres but without modifying the approach to development within the small settlements. The suggested approach restricts development to strategic sites and seven key service centres. In a rural area, this strategy fails to identify growth within other settlements and therefore will act as a constraint to development within what is a rural district. This will restrict and not support the approach identified to support a thriving rural economy and the guidance provided within the NPPF. This is particularly relevant in the case of Offord D'Arcy given the range of services and facilities that are already available in the settlement. Our client's site is available to deliver now and there are no constraints to development as identified in the supporting documents that formed part of our previous submission for the Regulation 19

consultation. Whilst we support the broad approach to a settlement hierarchy, we strongly object to the distribution of growth and believe this is contrary to the aim to support a thriving rural economy. The removal of the Local Service Centre Category, without differentiation within the small settlements policy and the fact that no allocations are included within this policy, is considered not to be the most appropriate strategy or is justified against reasonable alternatives. The deletion of allocated sites other than the higher settlement hierarchies will not deliver a balanced approach to housing delivery or meet the aims of the Local Plan. The Plan relies heavily on the larger sites coming forward to deliver housing and this can often be restricted due to the delivery of infrastructure. Smaller site allocations would provide a variety of delivery without such constraints and a broader market offering. We therefore believe this policy should be amended and a tiered approach introduced that accurately reflects the sustainability of each village in respect of services and facilities. In the higher order villages, such as Offord D'Arcy, allocations should be included that would allow some development to come forward other than solely rural exception sites. This would provide certainty and ensure deliverability for the overall housing strategy and support rural communities. Without such allocations, the policy for development in small settlements reverts to a rural housing exceptions policy. As stated in our previous representations, there is a limited housing stock in rural areas and this is acknowledged in the document, Towards a one nation economy, 2015. The Council has also accepted that new dwellings would be required to maintain services due to the decline in household size. This is further expanded upon in the document produced by the County Land & Business Association (CLA), Sustainable Villages -Making Rural Communities Fit for the Future, that is attached as an Appendix 2 to this letter. In summary, the document looks at sustainable villages and making rural communities fit for the future. The Council has stated at paragraph 4.105 that that no allocations were made within small settlements due to the need to travel to access services and facilities elsewhere on a regular basis. However, it was clear at the Examination in Public that the assessments for each village were inaccurate. The latest evidence clearly demonstrates that small settlements such as Offord D'Arcy are sustainable, and they support the day to day needs of their residents, providing key services such as a primary school and also support other villages. In the case of Offord D'Arcy, there is a wide range of community facilities that include a primary school, a public house, village hall, village shop, recreation ground, three churches, children's clothes shop, gift shop, two garages that operate MOT's and services and a nursery school. Paragraph 78 of the NPPF clearly supports development in a village of this nature and acknowledges that in rural areas development in one village may support services in a village nearby. Conclusion The main modifications are therefore considered to be contrary to Government Guidance and would not deliver the housing as required to meet the Council's overall strategy. We believe the amendments requested to the small settlements policy are essential to ensure the Plan meets the four tests: • Positively prepared; • Justified; • Effective; and • Consistent with National Policy Without the amendments requested, the Plan in our view is not sound. The current approach would: • Not support a thriving rural area; • Adversely affect the choice and availability of housing in a rural area; • Restrict development in small settlements that are clearly sustainable and already support other villages within the community that offer practically no services or facilities. The amendments requested would lead to a positive approach being taken to deliver sustainable development in the in the rural area. It would avoid uncertainty and create equal opportunities.

Please tell us whether changes can be made to address the issue(s) you have identified.

Can the issue(s) you have identified be addressed Yes by making changes to the proposed main modification?

Please tell us what changes would address the issue(s) that you have identified.

You should say why these changes will make this proposed main modification sound and/ or legally compliant.

It would be helpful if you could include revised wording of any policy or text. Please identify additional text by underlining it (**U**) and identifying any text to be deleted by striking it through (**ABC**).

What changes would address the issue(s) that you have identified?

We therefore believe this policy should be amended and a tiered approach introduced that accurately reflects the sustainability of each village in respect of services and facilities. In the higher order villages, such as Offord D'Arcy, allocations should be included that would allow some development to come forward other than solely rural exception sites. This would provide certainty and ensure deliverability

for the overall housing strategy and support rural communities. Without such allocations, the policy for development in small settlements reverts to a rural housing exceptions policy.

Summary

The main modifications are contrary to Government Guidance (NPPF 78 and 84) and would not deliver the housing to meet the Council's overall strategy. As stated in our previous representations, there is a limited housing stock in rural areas and this is acknowledged in the document, Towards a one nation economy, 2015. The following amendments to the small settlements policy are essential to ensure the Plan meets the four tests of soundness. • Identify growth within other settlements. • Introduce a tiered approach that accurately reflects the sustainability of each village in respect of services and facilities. Higher order villages should then include allocations. • Offord D'Arcy has a range of services and facilities. Land off Graveley Road, Offord D'Arcy should be included as an allocation is available to deliver now and there are no constraints to development as identified in the supporting documents that formed part of our previous submission for the Regulation 19 consultation. Without the amendments requested, the Plan in our view is not sound. The current approach would: • Not support a thriving rural area; • Adversely affect the choice and availability of housing in a rural area; • Restrict development in small settlements that are clearly sustainable and already support other villages within the community that offer practically no services or facilities.

Family or Company Name: Godfrey, Jane Agent: PlanSurv Ltd (Hendry, Michael) PMM: MM7

Comment

Agent	Mr Michael Hendry (772729)
Email Address	
Company / Organisation	PlanSurv Ltd
Address	
Consultee	Ms Jane Godfrey (1196923)
Address	
Event Name	Proposed Main Modifications 2018
Comment by	Ms Jane Godfrey (1196923)
Comment ID	PMM2018:15
Response Date	22/01/19 15:42
Consultation Point	Proposed Main Modification 7 (View)
Status	Processed
Submission Type	Web
Version	0.8
Files	Cage Lane Gt Staughton SketchSitePlan-S3-P1.pdf Transport Statement (1) Cage Lane FRA and Drainage Strategy For Submission.pdf

Please tell us whether you support or object to this proposed main modification. Please note: **Support:** if you select support you will be stating that you think this proposed main modification is both **sound** and **legally compliant**. **Object:** if you select object you will be stating that you think this proposed main modification is either **unsound** and/ or is **not legally compliant**.

Do you

Object

Do you consider this proposed main modification Not Sound **to be sound?**

It is important to understand how you think this proposed main modification is not sound. Please refer to the 'Proposed Submission Representations Advice Note' for more information about the options here. Please tick all that apply.

Do you consider this proposed main modification	Justified
is not sound because it is not	Effective

Please enter your representation here. You should say why you either support this proposed main modification or why you think it is not sound and/ or not legally compliant.

Please note: There are no limits on the length of representations but please be as concise as possible, including only that which is necessary to explain your representation. You can support your representation with supporting documents if you wish (see below) but please include clear references and reasoning as to why any attachments support your representation.

Note: Any representations that rely entirely on supporting documents and state 'See attached report' or similar for this question will not be accepted.

Please enter your representation here.

The proposed Main Modification 7 (MM7) to remove Policy LP9 from the Local Plan risks the sustainability and currently available services of the existing settlements of Alconbury, Bluntisham and Great Staughton. The greater distribution of new dwellings across a wider number of settlements, proportionate to their size, helps to ensure the effectiveness and deliverability of the Plan and the housing growth contained therein. The removal of Policy LP9 makes the Local Plan more vulnerable to economic change and the deliver rates of fewer larger sites, where delays can often be significant. The deletion of Policy LP9 therefore negatively impacts the promotion of growth in sustainable locations and retaining the quiet rural character of the area (SA objective 8 and 10) by relying of larger allocations rather than a more disbursed approach. In addition the removal of Policy LP9 and its associated residential allocations fails to match population and employment growth (SA objective 18) the Local Service Centres and therefore encourages commuting and prevents a critical mass of population in these settlement that might ultimately help to sustain existing services and attract new services to these Local Service Centres thereby improving their overall sustainability. Main Modification 7 should note be made and Policy LP9 along with its residential allocations should be reinstated in order to deliver proportionate growth to the Local Service Centres to ensure they remain vibrant communities. If the Inspector continues to feel that it is necessary to remove this tier of the settlement hierarchy careful consideration should be given to the retention of the emerging allocations in the villages Alconbury, Bluntisham and Great Staughton within the Small Settlement tier so as to help maintain and improve the sustainability and vitality of theses communities. An indicative layout plan, Transport Statement and Flood Risk Assessment accompany the representation to demonstrate the deliverability and sustainability of the Land Between 20 Cage Lane and Averyhill, Great Staughton (Emerging Allocation GS 2).

Supporting documents

If you would like you can support your representation with supporting documents. Please provide a description for any documents you upload and clearly reference them in your representation.

If you want to refer to a publication that is available elsewhere or that is subject to copyright that you do not control please provide a link to a website where it is available or give a full reference (including author(s), full title and date of publication) in your comment.

By submitting a supporting document you give permission for the council to use it for the purposes of drawing up planning policy for Huntingdonshire and to reproduce the document for such purposes.

Please note: There is no limit to the size of documents that can be uploaded but please only upload relevant documents and consider the use of extracts for long documents.

To upload more than one document first select your first document and upload it, then save your comment using the button at the bottom of the page. You can then select another document to upload.

Transport Statement (1)

Please tell us whether changes can be made to address the issue(s) you have identified.

Can the issue(s) you have identified be addressed Yes by making changes to the proposed main modification?

Please tell us what changes would address the issue(s) that you have identified.

You should say why these changes will make this proposed main modification sound and/ or legally compliant.

It would be helpful if you could include revised wording of any policy or text. Please identify additional text by underlining it (**U**) and identifying any text to be deleted by striking it through (**ABC**).

What changes would address the issue(s) that you have identified?

Main Modification 7 (MM7) should not be made or if it is the allocations within proposed allocations in the villages of Alconbury, Bluntisham and Great Staughton should be retained.

Summary

Object to Main Modification 7. Removal of Policy LP 9 is contrary to Sustainability objectives 8,10 and 18. It impacts upon the promotion of growth in sustainable locations, forces the Plan to rely on the delivery of large allocations, encourages commuting and reduces ability to retain existing services and attract new ones to the area. Allocations in the Local Service Centre Category should be retained. Allocation GS 2 is deliverable and sustainable; supporting documents are supplied.

Family or Company Name: Linden Homes Strategic Land Agent: Pegasus Group (Roberts, Jamie) PMM: MM7

Comment

Agent	Mr Jamie Roberts (1032205)
Email Address	
Company / Organisation	Pegasus Group
Address	
Consultee	Linden Homes Strategic Land (1140444)
Company / Organisation	Linden Homes Strategic Land
Address	
Event Name	Proposed Main Modifications 2018
Comment by	Linden Homes Strategic Land (Linden Homes Strategic Land - 1140444)
Comment ID	PMM2018:28
Response Date	25/01/19 16:23
Consultation Point	Proposed Main Modification 7 (View)
Status	Processed
Submission Type	Web
Version	0.5
Files	Representations - Full Text (1)

Please tell us whether you support or object to this proposed main modification. Please note: **Support:** if you select support you will be stating that you think this proposed main modification is both **sound** and **legally compliant**. **Object:** if you select object you will be stating that you think this proposed main modification is either **unsound** and/ or is **not legally compliant**.

Do you

Object

Do you consider this proposed main modification Not Sound **to be sound?**

Page 347

It is important to understand how you think this proposed main modification is not sound. Please refer to the 'Proposed Submission Representations Advice Note' for more information about the options here. Please tick all that apply.

Do you consider this proposed main modification . Effective is not sound because it is not...

Please enter your representation here. You should say why you either support this proposed main modification or why you think it is not sound and/ or not legally compliant.

Please note: There are no limits on the length of representations but please be as concise as possible, including only that which is necessary to explain your representation. You can support your representation with supporting documents if you wish (see below) but please include clear references and reasoning as to why any attachments support your representation.

Note: Any representations that rely entirely on supporting documents and state 'See attached report' or similar for this question will not be accepted.

Please enter your representation here.

The deletion of the Local Service Centre designation (and associated allocations) reduces the flexibility of the plan, by limiting the opportunities for development to come forward at three villages. As explained in our response to Proposed Modification 1, additional flexibility should be allowed for within the Local Plan to ensure it is effective, with land at Lodge Farm being an appropriate option for allocation.

Supporting documents

If you would like you can support your representation with supporting documents. Please provide a description for any documents you upload and clearly reference them in your representation.

If you want to refer to a publication that is available elsewhere or that is subject to copyright that you do not control please provide a link to a website where it is available or give a full reference (including author(s), full title and date of publication) in your comment.

By submitting a supporting document you give permission for the council to use it for the purposes of drawing up planning policy for Huntingdonshire and to reproduce the document for such purposes.

Please note: There is no limit to the size of documents that can be uploaded but please only upload relevant documents and consider the use of extracts for long documents.

To upload more than one document first select your first document and upload it, then save your comment using the button at the bottom of the page. You can then select another document to upload.

Representations - Full Text (1)

Please tell us whether changes can be made to address the issue(s) you have identified.

Can the issue(s) you have identified be addressed Yes by making changes to the proposed main modification?

Please tell us what changes would address the issue(s) that you have identified.

You should say why these changes will make this proposed main modification sound and/ or legally compliant.

It would be helpful if you could include revised wording of any policy or text. Please identify additional text by underlining it (**U**) and identifying any text to be deleted by striking it through (**ABC**).

What changes would address the issue(s) that you have identified?

Additional flexibility should be allowed for within the Local Plan to ensure it is effective, with land at Lodge Farm being an appropriate option for allocation.

Summary

Object to Main Modification 7. The deletion of the Local Service Centre designation (and associated allocations) reduces the flexibility of the plan, by limiting the opportunities for development to come forward at three villages. Additional flexibility should be allowed within the Local Plan to ensure it is effective, with land at Lodge Farm being an appropriate option for allocation.

Family or Company Name: R2 Developments PMM: MM7

Comment

Consultee	Mr Jeffrey Dummett (1198427)
Email Address	
Company / Organisation	R2 Developments Limited
Address	
Event Name	Proposed Main Modifications 2018
Comment by	R2 Developments Limited (Mr Jeffrey Dummett - 1198427)
Comment ID	PMM2018:61
Response Date	29/01/19 16:13
Consultation Point	Proposed Main Modification 7 (View)
Status	Processed
Submission Type	Web
Version	0.3

Please tell us whether you support or object to this proposed main modification. Please note: **Support:** if you select support you will be stating that you think this proposed main modification is both **sound** and **legally compliant**. **Object:** if you select object you will be stating that you think this proposed main modification is either **unsound** and/ or is **not legally compliant**.

Do you

Object

Do you consider this proposed main modification Not Sound **to be sound?**

It is important to understand how you think this proposed main modification is not sound. Please refer to the 'Proposed Submission Representations Advice Note' for more information about the options here. Please tick all that apply.

Do you consider this proposed main modification	•	Positively prepared
is not sound because it is not	•	Justified
	•	Consistent with national policy

Please say whether you think this proposed main modification is legally compliant. Please refer to the 'Proposed Submission Representations Advice Note' for more information about the issues covered by legal compliance.

Do you consider this proposed main modification Not legally compliant **to be legally compliant?**

Please enter your representation here. You should say why you either support this proposed main modification or why you think it is not sound and/ or not legally compliant.

Please note: There are no limits on the length of representations but please be as concise as possible, including only that which is necessary to explain your representation. You can support your representation with supporting documents if you wish (see below) but please include clear references and reasoning as to why any attachments support your representation.

Note: Any representations that rely entirely on supporting documents and state 'See attached report' or similar for this question will not be accepted.

Please enter your representation here.

The proposed Main Modification 7 (MM7) is not sound or legally compliant. The modification fails to show due regard to National Policy and Guidance and the principles of sustainable development. This representation concerns MM7 - however is directly relevant to other Main Modifications which are amended as a result of MM7 being implemented, and should be read as such. MM7 proposes to delete Draft Local Plan Policy LP9 and the settlement classification of Local Service Centres with the effect of downgrading the existing settlements of Bluntisham, Alconbury and Great Staughton to 'small settlements'. The deletion threatens to undermine the ability of the Local Plan to deliver sustainable development across the plan area, the long terms sustainability of the three settlements and housing delivery throughout the plan period. The result of the deletion of the Local Service Centre ('LSC') classification is to direct the overwhelming majority of housing growth towards a small number of strategic growth sites. This is illogical and irrational given the predominantly rural nature of Huntingdonshire and risks undermining the sustainability of the LSC settlements - positively planned growth improves the sustainability of these communities by meeting housing need, allowing for planned community facilities and amenities and improving the viability of local businesses and services. Paragraph 78 of the NPPF demands that Local Plans identify opportunities for villages to grow and thrive, especially this will support local services. The site west of Longacres, Bluntisham would deliver sustainable transport and recreation improvements. The site has been tested at planning application and can deliver suitable access and transport. MM1 fails in regard for the above and is contrary to NPPF Paragraph 78. The deletion of LP9 leads to the three settlements being lumped in with the single designation of 'Smaller Settlements' - this singular category fails to show any regard for the diversity in size, location, services and ability for growth and housing needs. The LSC classification ensured a mechanism for delivering planned development within the rural areas and to meet rural need. This is contrary to the requirement to ensure a Thriving Rural Economy and is therefore inconsistent with the remaining Local Plan together with the NPPF when read as a whole. MM7 and the deletion of the LP9 threatens the ability of the plan to deliver the OAN housing figures throughout the plan period. The housing trajectory places a heavy reliance on fast delivery at large strategic sites and the deliverability of these is questioned given they are more susceptible to market fluctuations and reliant upon infrastructure provision. MM7 creates a gap whereby reliance is placed upon small rural exceptions sites and prior approval conversions. This reliance is flawed considering that the supply of prior approvals would decrease as opportunities are used. Similarly, exception sites are often put forward at a specific point to meet a specific need with a willing landowner and local community and are therefore too specific to be relied upon for the housing trajectory figures. Para.48 of the NPPF says that windfall sites can be included where there is 'compelling evidence' - the evidence has not been put forward as being so compelling. The site west of Longacres, Bluntisham, is deliverable, has a willing landowner and developer, and an absence of technical constraints to a live planning application. The removal of LP9 takes away predicable housing supply that would serve to ensure predictable growth and improve the sustainability of this location - the current approach of MM7 (and the related policy amendments) takes a position from housing trajectory assumptions leading to a Policy decision which is not effective and not positively prepared, and threatens the long term sustainability of rural Huntingdonshire by directing planned growth to a small number of large sites. The modification MM7 is therefore not legally compliant and is not sound as it is irrational, it fails to have regard to the National

Planning Policy Framework and the objectives of Sustainable Development and the Local Plan when read as a whole.

Please tell us whether changes can be made to address the issue(s) you have identified.

Can the issue(s) you have identified be addressed Yes by making changes to the proposed main modification?

Please tell us what changes would address the issue(s) that you have identified.

You should say why these changes will make this proposed main modification sound and/ or legally compliant.

It would be helpful if you could include revised wording of any policy or text. Please identify additional text by underlining it (**U**) and identifying any text to be deleted by striking it through (**ABC**).

What changes would address the issue(s) that you have identified?

Reject MM7 and reinstate Policy LP9 and classification of Local Services Centres, thereby reinstating the site allocations at these settlements - in particular BL1 Land West of Longacres, Bluntisham.

Summary

Deletion of the Local Service Centres category threatens to undermine the ability of the Local Plan to deliver sustainable development across the plan area, the long terms sustainability of the three settlements and housing delivery throughout the plan period. Continues to promote site BL1 wst of Longacres, Bluntisham

Family or Company Name: Bluntisham Parish Council PMM: MM8

Comment

Consultee	Mrs Tracey Davidson (251454)	
Email Address		
Company / Organisation	Bluntisham Parish Council	
Address		
Event Name	Proposed Main Modifications 2018	
Comment by	Bluntisham Parish Council (Mrs Tracey Davidson - 251454)	
Comment ID	PMM2018:4	
Response Date	08/01/19 11:47	
Consultation Point	Proposed Main Modification 8 (View)	
Status	Processed	
Submission Type	Web	
Version	0.4	

Please tell us whether you support or object to this proposed main modification. Please note: **Support:** if you select support you will be stating that you think this proposed main modification is both **sound** and **legally compliant**. **Object:** if you select object you will be stating that you think this proposed main modification is either **unsound** and/ or is **not legally compliant**.

Do you

Support

It is important to understand how you think this proposed main modification is not sound. Please refer to the 'Proposed Submission Representations Advice Note' for more information about the options here. Please tick all that apply.

Do you consider this proposed main modification is not sound because it is not...

Please enter your representation here. You should say why you either support this proposed main modification or why you think it is not sound and/ or not legally compliant.

Please note: There are no limits on the length of representations but please be as concise as possible, including only that which is necessary to explain your representation. You can support your representation with supporting documents if you wish (see below) but please include clear references and reasoning as to why any attachments support your representation.

Note: Any representations that rely entirely on supporting documents and state 'See attached report' or similar for this question will not be accepted.

Please enter your representation here.

Bluntisham Parish Council support the following changes to the Local Plan 2036: MM8 - support the reinstate classification of Bluntisham as a Small Settlement

Summary

Support Main Modification 8 and the reinstatement of Bluntisham as a small settlement.

Family or Company Name: Endurance Estates and Edmund Thornhill Agent: Bidwells (Skinner, Lisa) PMM: MM8

Comment

Agent	Mrs Lisa Skinner (1057031)	
Email Address		
Company / Organisation	Bidwells	
Address		
Consultee	Endurance Estates &Edmund Thornhill (1152129)	
Company / Organisation	Endurance Estates and Edmund Thornhill	
Address	c/o agent * *	
Event Name	Proposed Main Modifications 2018	
Comment by	Endurance Estates and Edmund Thornhill (Endurance Estates &Edmund Thornhill - 1152129)	
Comment ID	PMM2018:46	
Response Date	28/01/19 10:15	
Consultation Point	Proposed Main Modification 8 (View)	
Status	Processed	
Submission Type	Email	
Version	0.6	
Files	Skinner for Endurance Estates Redacted.pdf Skinner for Endurance Estates - Appendix 1.pdf Skinner for Endurance Estates - Appendix 2.pdf	

Please tell us whether you support or object to this proposed main modification. Please note: **Support:** if you select support you will be stating that you think this proposed main modification is both **sound** and **legally compliant**. **Object:** if you select object you will be stating that you think this proposed main modification is either **unsound** and/ or is **not legally compliant**.

Do you

Object

Do you consider this proposed main modification Not Sound **to be sound?**

Page 355

It is important to understand how you think this proposed main modification is not sound. Please refer to the 'Proposed Submission Representations Advice Note' for more information about the options here. Please tick all that apply.

Do you consider this proposed main modification is not sound because it is not		Positively prepared Justified Effective Consistent with national policy
	•	Concisioner with hational policy

Please enter your representation here. You should say why you either support this proposed main modification or why you think it is not sound and/ or not legally compliant.

Please note: There are no limits on the length of representations but please be as concise as possible, including only that which is necessary to explain your representation. You can support your representation with supporting documents if you wish (see below) but please include clear references and reasoning as to why any attachments support your representation.

Note: Any representations that rely entirely on supporting documents and state 'See attached report' or similar for this question will not be accepted.

Please enter your representation here.

We continue to support the broad strategy for growth that seeks to meet the objectively assessed needs for development through a strategy that aims to balance providing a deliverable, sustainable pattern of future development whilst ensuring choice and diversity in the market. In a rural district, the distribution of growth is critical to achieve a balanced, sustainable pattern of development that allows rural growth that would complement the main strategic sites and key service centres. The local service centre hierarchy included site allocations and with the removal of this category, there are no allocated sites within the wider rural area. We believe the approach within the main modification will restrict the growth and vitality of the rural settlements and adversely impact diversity in the housing supply. It will have a negative impact on the sustainability of rural villages. We therefore believe the fundamental aims of the Council's housing strategy will not be achieved or the requirements to promote sustainable development in rural areas. The following paragraphs of NPPF 2018 are directly relevant: Paragraph 78: "To promote sustainable development in rural areas, housing should be located where it will enhance or maintain the vitality of rural communities. Planning policies should identify opportunities for villages to grow and thrive, especially where this will support local services. Where there are groups of smaller settlements, development in one village may support services in a village nearby." Paragraph 84 "Planning policies and decisions should recognise that sites to meet local business and community needs in rural areas may have to be found adjacent to or beyond existing settlements, and in locations that are not well served by public transport. In these circumstances it will be important to ensure that development is sensitive to its surroundings, does not have an unacceptable impact on local roads and exploits any opportunities to make a location more sustainable (for example by improving the scope for access on foot, by cycling or by public transport). The use of previously developed land, and sites that are physically well-related to existing settlements, should be encouraged where suitable opportunities exist." During the Examination in Public, the Council produced up to date evidence of the services and facilities at the Local Service Centres and other key small settlements such as Offord D'Arcy. The Council accepted that within the small settlement category, the level of services and facilities available in the villages varied significantly with the largest supporting a primary school, village shop and public hall etc and the smallest having virtually none at all. The distinction between the local service centre and small settlements was seen as key to delivering development in the rural area, as sites were allocated for housing developments within the local service centre but not the small settlements. The main modifications suggest the deletion of the local service centres but without modifying the approach to development within the small settlements. The suggested approach restricts development to strategic sites and seven key service centres. In a rural area, this strategy fails to identify growth within other settlements and therefore will act as a constraint to development within what is a rural district. This will restrict and not support the approach identified to support a thriving rural economy and the guidance provided within the NPPF. This is particularly relevant in the case of Offord D'Arcy given the range of services and facilities that are already available in the settlement. Our client's site is available to deliver now and there are no constraints to development as identified in the supporting documents that formed part of our previous submission for the Regulation 19

consultation. Whilst we support the broad approach to a settlement hierarchy, we strongly object to the distribution of growth and believe this is contrary to the aim to support a thriving rural economy. The removal of the Local Service Centre Category, without differentiation within the small settlements policy and the fact that no allocations are included within this policy, is considered not to be the most appropriate strategy or is justified against reasonable alternatives. The deletion of allocated sites other than the higher settlement hierarchies will not deliver a balanced approach to housing delivery or meet the aims of the Local Plan. The Plan relies heavily on the larger sites coming forward to deliver housing and this can often be restricted due to the delivery of infrastructure. Smaller site allocations would provide a variety of delivery without such constraints and a broader market offering. We therefore believe this policy should be amended and a tiered approach introduced that accurately reflects the sustainability of each village in respect of services and facilities. In the higher order villages, such as Offord D'Arcy, allocations should be included that would allow some development to come forward other than solely rural exception sites. This would provide certainty and ensure deliverability for the overall housing strategy and support rural communities. Without such allocations, the policy for development in small settlements reverts to a rural housing exceptions policy. As stated in our previous representations, there is a limited housing stock in rural areas and this is acknowledged in the document, Towards a one nation economy, 2015. The Council has also accepted that new dwellings would be required to maintain services due to the decline in household size. This is further expanded upon in the document produced by the County Land & Business Association (CLA), Sustainable Villages -Making Rural Communities Fit for the Future, that is attached as an Appendix 2 to this letter. In summary, the document looks at sustainable villages and making rural communities fit for the future. The Council has stated at paragraph 4.105 that that no allocations were made within small settlements due to the need to travel to access services and facilities elsewhere on a regular basis. However, it was clear at the Examination in Public that the assessments for each village were inaccurate. The latest evidence clearly demonstrates that small settlements such as Offord D'Arcy are sustainable, and they support the day to day needs of their residents, providing key services such as a primary school and also support other villages. In the case of Offord D'Arcy, there is a wide range of community facilities that include a primary school, a public house, village hall, village shop, recreation ground, three churches, children's clothes shop, gift shop, two garages that operate MOT's and services and a nursery school. Paragraph 78 of the NPPF clearly supports development in a village of this nature and acknowledges that in rural areas development in one village may support services in a village nearby. Conclusion The main modifications are therefore considered to be contrary to Government Guidance and would not deliver the housing as required to meet the Council's overall strategy. We believe the amendments requested to the small settlements policy are essential to ensure the Plan meets the four tests: • Positively prepared; • Justified; • Effective; and • Consistent with National Policy Without the amendments requested, the Plan in our view is not sound. The current approach would: • Not support a thriving rural area; • Adversely affect the choice and availability of housing in a rural area; • Restrict development in small settlements that are clearly sustainable and already support other villages within the community that offer practically no services or facilities. The amendments requested would lead to a positive approach being taken to deliver sustainable development in the in the rural area. It would avoid uncertainty and create equal opportunities.

Please tell us whether changes can be made to address the issue(s) you have identified.

Can the issue(s) you have identified be addressed Yes by making changes to the proposed main modification?

Please tell us what changes would address the issue(s) that you have identified.

You should say why these changes will make this proposed main modification sound and/ or legally compliant.

It would be helpful if you could include revised wording of any policy or text. Please identify additional text by underlining it (**U**) and identifying any text to be deleted by striking it through (**ABC**).

What changes would address the issue(s) that you have identified?

We therefore believe this policy should be amended and a tiered approach introduced that accurately reflects the sustainability of each village in respect of services and facilities. In the higher order villages, such as Offord D'Arcy, allocations should be included that would allow some development to come forward other than solely rural exception sites. This would provide certainty and ensure deliverability

for the overall housing strategy and support rural communities. Without such allocations, the policy for development in small settlements reverts to a rural housing exceptions policy.

Summary

The main modifications are contrary to Government Guidance (NPPF 78 and 84) and would not deliver the housing to meet the Council's overall strategy. As stated in our previous representations, there is a limited housing stock in rural areas and this is acknowledged in the document, Towards a one nation economy, 2015. The following amendments to the small settlements policy are essential to ensure the Plan meets the four tests of soundness. • Identify growth within other settlements. • Introduce a tiered approach that accurately reflects the sustainability of each village in respect of services and facilities. Higher order villages should then include allocations. • Offord D'Arcy has a range of services and facilities. Land off Graveley Road, Offord D'Arcy should be included as an allocation is available to deliver now and there are no constraints to development as identified in the supporting documents that formed part of our previous submission for the Regulation 19 consultation. Without the amendments requested, the Plan in our view is not sound. The current approach would: • Not support a thriving rural area; • Adversely affect the choice and availability of housing in a rural area; • Restrict development in small settlements that are clearly sustainable and already support other villages within the community that offer practically no services or facilities.

Family or Company Name: Godfrey, Jane Agent: PlanSurv Ltd (Hendry, Michael) PMM: MM8

Comment

Agent	Mr Michael Hendry (772729)
Email Address	
Company / Organisation	PlanSurv Ltd
Address	
Consultee	Ms Jane Godfrey (1196923)
Address	
Event Name	Proposed Main Modifications 2018
Comment by	Ms Jane Godfrey (1196923)
Comment ID	PMM2018:17
Response Date	22/01/19 15:43
Consultation Point	Proposed Main Modification 8 (View)
Status	Processed
Submission Type	Web
Version	0.7
Files	Cage Lane Gt Staughton SketchSitePlan-S3-P1.pdf Final Transport Statement for Cage Lane.pdf FRA and Drainage Statement

Please tell us whether you support or object to this proposed main modification. Please note: **Support:** if you select support you will be stating that you think this proposed main modification is both **sound** and **legally compliant**. **Object:** if you select object you will be stating that you think this proposed main modification is either **unsound** and/ or is **not legally compliant**.

Do you

Object

Do you consider this proposed main modification Not Sound **to be sound?**

Page 359

It is important to understand how you think this proposed main modification is not sound. Please refer to the 'Proposed Submission Representations Advice Note' for more information about the options here. Please tick all that apply.

Do you consider this proposed main modification	Positively prepared
is not sound because it is not	Justified
	Effective

Please enter your representation here. You should say why you either support this proposed main modification or why you think it is not sound and/ or not legally compliant.

Please note: There are no limits on the length of representations but please be as concise as possible, including only that which is necessary to explain your representation. You can support your representation with supporting documents if you wish (see below) but please include clear references and reasoning as to why any attachments support your representation.

Note: Any representations that rely entirely on supporting documents and state 'See attached report' or similar for this question will not be accepted.

Please enter your representation here.

The insertion of Alconbury, Bluntisham and Great Staughton as part of the Small Settlements proposed by Main Modification 8 should not be made and the Local Service Centre tier should be retained to ensure the effectiveness of the plan in delivering growth and maintaining and improving the sustainability and vitality of these settlements. If the Local Service Centre tier of the hierarchy is to be removed then the proposed allocations in the settlements of Alconbury, Bluntisham and Great Staughton should be retained as deliverable development in sustainable locations. An indicative layout plan, Transport Statement and Flood Risk Assessment accompany the representation to demonstrate the deliverability and sustainability of the Land Between 20 Cage Lane and Averyhill, Great Staughton (Emerging Allocation GS 2).

Supporting documents

If you would like you can support your representation with supporting documents. Please provide a description for any documents you upload and clearly reference them in your representation.

If you want to refer to a publication that is available elsewhere or that is subject to copyright that you do not control please provide a link to a website where it is available or give a full reference (including author(s), full title and date of publication) in your comment.

By submitting a supporting document you give permission for the council to use it for the purposes of drawing up planning policy for Huntingdonshire and to reproduce the document for such purposes.

Please note: There is no limit to the size of documents that can be uploaded but please only upload relevant documents and consider the use of extracts for long documents.

To upload more than one document first select your first document and upload it, then save your comment using the button at the bottom of the page. You can then select another document to upload.

FRA and Drainage Statement

Please tell us whether changes can be made to address the issue(s) you have identified.

Can the issue(s) you have identified be addressed Yes by making changes to the proposed main modification?

Please tell us what changes would address the issue(s) that you have identified.

You should say why these changes will make this proposed main modification sound and/ or legally compliant.

It would be helpful if you could include revised wording of any policy or text. Please identify additional text by underlining it (U) and identifying any text to be deleted by striking it through (**ABC**).

What changes would address the issue(s) that you have identified?

Main Modification 8 should not be made; however, if it is then the proposed allocations in the settlements of Alconbury, Bluntisham and Great Staughton should be retained as deliverable development in sustainable locations.

Summary

Object to Main Modification 8. Proposed allocations should be retained to ensure the effectiveness of the plan in delivering growth and maintaining and improving the sustainability and vitality of these settlements. Allocation GS 2 is deliverable and sustainable; supporting documents are supplied.

Family or Company Name: Gladman Developments Agent: Hourigan, Marc PMM: MM9

Comment	
---------	--

Agent	Marc Hourigan (1198382)
Email Address	
Address	
Consultee	Gladman Developments (1118265)
Email Address	
Company / Organisation	Gladman Developments
Address	
Event Name	Proposed Main Modifications 2018
Comment by	Gladman Developments (Gladman Developments - 1118265)
Comment ID	PMM2018:52
Response Date	28/01/19 10:58
Consultation Point	Proposed Main Modification 9 (View)
Status	Processed
Submission Type	Email
Version	0.5
Files	Hourigan for Gladman Developments.pdf

Please tell us whether you support or object to this proposed main modification. Please note: **Support:** if you select support you will be stating that you think this proposed main modification is both **sound** and **legally compliant**. **Object:** if you select object you will be stating that you think this proposed main modification is either **unsound** and/ or is **not legally compliant**.

Do you

Support

It is important to understand how you think this proposed main modification is not sound. Please refer to the 'Proposed Submission Representations Advice Note' for more information about the options here. Please tick all that apply.

Do you consider this proposed main modification is not sound because it is not...

Please enter your representation here. You should say why you either support this proposed main modification or why you think it is not sound and/ or not legally compliant.

Please note: There are no limits on the length of representations but please be as concise as possible, including only that which is necessary to explain your representation. You can support your representation with supporting documents if you wish (see below) but please include clear references and reasoning as to why any attachments support your representation.

Note: Any representations that rely entirely on supporting documents and state 'See attached report' or similar for this question will not be accepted.

Please enter your representation here.

3.1 In line with previous submissions made independently by our client regarding the unnecessarily restrictive nature of Policy LP11 Gladman support the wording change in LP11b) from 'protect' to 'recognise'.

Supporting documents

If you would like you can support your representation with supporting documents. Please provide a description for any documents you upload and clearly reference them in your representation.

If you want to refer to a publication that is available elsewhere or that is subject to copyright that you do not control please provide a link to a website where it is available or give a full reference (including author(s), full title and date of publication) in your comment.

By submitting a supporting document you give permission for the council to use it for the purposes of drawing up planning policy for Huntingdonshire and to reproduce the document for such purposes.

Please note: There is no limit to the size of documents that can be uploaded but please only upload relevant documents and consider the use of extracts for long documents.

To upload more than one document first select your first document and upload it, then save your comment using the button at the bottom of the page. You can then select another document to upload.

Hourigan for Gladman Developments.pdf

Summary

Support the wording change in LP11b) from 'protect' to 'recognise'.

Family or Company Name: Homes England Agent: AECOM (Carlisle, David) PMM: MM9

Comment

Agent	David Carlisle (1098957)
Email Address	
Company / Organisation	AECOM
Address	
Consultee	Claire Hupton (1095549)
Email Address	
Company / Organisation	Homes Engalnd (formerly Homes and Communities Agency)
Address	* * *
Event Name	Proposed Main Modifications 2018
Comment by	Homes Engalnd (formerly Homes and Communities Agency) (Claire Hupton - 1095549)
Comment ID	PMM2018:77
Response Date	29/01/19 14:28
Consultation Point	Proposed Main Modification 9 (View)
Status	Processed
Submission Type	Email
Version	0.3
Files	Carlisle, AECOM for Homes England.pdf

Please tell us whether you support or object to this proposed main modification. Please note: **Support:** if you select support you will be stating that you think this proposed main modification is both **sound** and **legally compliant**. **Object:** if you select object you will be stating that you think this proposed main modification is either **unsound** and/ or is **not legally compliant**.

Do you

Support

It is important to understand how you think this proposed main modification is not sound. Please refer to the 'Proposed Submission Representations Advice Note' for more information about the options here. Please tick all that apply.

Do you consider this proposed main modification is not sound because it is not...

Please enter your representation here. You should say why you either support this proposed main modification or why you think it is not sound and/ or not legally compliant.

Please note: There are no limits on the length of representations but please be as concise as possible, including only that which is necessary to explain your representation. You can support your representation with supporting documents if you wish (see below) but please include clear references and reasoning as to why any attachments support your representation.

Note: Any representations that rely entirely on supporting documents and state 'See attached report' or similar for this question will not be accepted.

Please enter your representation here.

RE: Huntingdonshire Local Plan to 2036: Proposed Modifications 2018 for Consultation On behalf of Homes England, the attached representations respond to all relevant main modifications pertaining to our client's landholding (Houghton Grange and the Field Site - part of allocation SI 1 St Ives West) and the wider St Ives Spatial Planning Area. Proposed Main Modification reference number: MM1; and MM9. Local Plan page: 32; and 61-62. Policy/paragraph: LP 2 Strategy for Development; and LP11 The Countryside. Homes England supports the insertion of the word 'recognise' before 'the intrinsic character and beauty of the countryside' in policy LP2 and in policy LP11 (clause b). 'Recognise' is preferable to 'protect' when read in combination with the detailed implementation guidance table that follows paragraph 4.84 (Built up Area definition). In addition, 'recognise' is internally consistent with the supporting text set out in paragraph 4.117. This modification makes the plan more effective in dealing with land that forms part of allocations in Spatial Planning Areas ('SPA') but which currently falls outside of the Built up Areas (as per the definition). The modifications in combination with the Built up Area implementation guidance table, permits development for limited and specific opportunities as provided for in other policies in the plan.

Supporting documents

If you would like you can support your representation with supporting documents. Please provide a description for any documents you upload and clearly reference them in your representation.

If you want to refer to a publication that is available elsewhere or that is subject to copyright that you do not control please provide a link to a website where it is available or give a full reference (including author(s), full title and date of publication) in your comment.

By submitting a supporting document you give permission for the council to use it for the purposes of drawing up planning policy for Huntingdonshire and to reproduce the document for such purposes.

Please note: There is no limit to the size of documents that can be uploaded but please only upload relevant documents and consider the use of extracts for long documents.

To upload more than one document first select your first document and upload it, then save your comment using the button at the bottom of the page. You can then select another document to upload.

Carlisle, AECOM for Homes England.pdf

Summary

Support Main Modification MM9. Insertion of the word 'recognise' is preferable when read in combination with the detailed implementation guidance table that follows paragraph 4.84 (Built up Area definition) and is internally consistent with the supporting text set out in paragraph 4.117.

Family or Company Name: Godfrey, Jane Agent: PlanSurv Ltd (Hendry, Michael) PMM: MM11

Comment

Agent	Mr Michael Hendry (772729)	
Email Address		
Company / Organisation	PlanSurv Ltd	
Address		
Consultee	Ms Jane Godfrey (1196923)	
Address		
Event Name	Proposed Main Modifications 2018	
Comment by	Ms Jane Godfrey (1196923)	
Comment ID	PMM2018:18	
Response Date	22/01/19 15:44	
Consultation Point	Proposed Main Modification 11 (View)	
Status	Processed	
Submission Type	Web	
Version	0.3	

Please tell us whether you support or object to this proposed main modification. Please note: **Support:** if you select support you will be stating that you think this proposed main modification is both **sound** and **legally compliant**. **Object:** if you select object you will be stating that you think this proposed main modification is either **unsound** and/ or is **not legally compliant**.

Do youObjectDo you consider this proposed main modification
to be sound?Not Sound

It is important to understand how you think this proposed main modification is not sound. Please refer to the 'Proposed Submission Representations Advice Note' for more information about the options here. Please tick all that apply.

Do you consider this proposed main modification		Justified
is not sound because it is not	•	Effective

Please enter your representation here. You should say why you either support this proposed main modification or why you think it is not sound and/ or not legally compliant.

Please note: There are no limits on the length of representations but please be as concise as possible, including only that which is necessary to explain your representation. You can support your representation with supporting documents if you wish (see below) but please include clear references and reasoning as to why any attachments support your representation.

Note: Any representations that rely entirely on supporting documents and state 'See attached report' or similar for this question will not be accepted.

Please enter your representation here.

The removal of the reference to Local Service Centre proposed by Main Modification 11 should not be made as it risks the effectiveness of the Plan's delivery of the growth in sustainable locations.

Please tell us whether changes can be made to address the issue(s) you have identified.

Can the issue(s) you have identified be addressed Yes by making changes to the proposed main modification?

Please tell us what changes would address the issue(s) that you have identified.

You should say why these changes will make this proposed main modification sound and/ or legally compliant.

It would be helpful if you could include revised wording of any policy or text. Please identify additional text by underlining it (**U**) and identifying any text to be deleted by striking it through (**ABC**).

What changes would address the issue(s) that you have identified?

Main Modification 11 should not be made

Summary

Object to Main Modification 11. The removal of Local Service Centres risks the effectiveness of the Plan's delivery of the growth in sustainable locations.

Family or Company Name: Houghton & Wyton Parish Council PMM: MM12

Comment

Consultee	Miss Lois Dale (836660)
Email Address	
Company / Organisation	Houghton & Wyton Parish Council
Address	
Event Name	Proposed Main Modifications 2018
Comment by	Houghton & Wyton Parish Council (Miss Lois Dale - 836660)
Comment ID	PMM2018:31
Response Date	28/01/19 13:15
Consultation Point	Proposed Main Modification 12 (View)
Status	Processed
Submission Type	Web
Version	0.3

Please tell us whether you support or object to this proposed main modification. Please note: **Support:** if you select support you will be stating that you think this proposed main modification is both **sound** and **legally compliant**. **Object:** if you select object you will be stating that you think this proposed main modification is either **unsound** and/ or is **not legally compliant**.

Do you

Support

It is important to understand how you think this proposed main modification is not sound. Please refer to the 'Proposed Submission Representations Advice Note' for more information about the options here. Please tick all that apply.

Do you consider this proposed main modification is not sound because it is not...

Please enter your representation here. You should say why you either support this proposed main modification or why you think it is not sound and/ or not legally compliant.

Please note: There are no limits on the length of representations but please be as concise as possible, including only that which is necessary to explain your representation. You can support your representation with supporting documents if you wish (see below) but please include clear references and reasoning as to why any attachments support your representation.

Note: Any representations that rely entirely on supporting documents and state 'See attached report' or similar for this question will not be accepted.

Please enter your representation here.

Houghton & Wyton Parish Council support this modification and feel that tourism and recreation areas are routinely neglected at the expense of economic growth strategies.

Summary

Support Main Modification 12. Tourism and recreation areas are routinely neglected at the expense of economic growth strategies.

Family or Company Name: Natural England PMM: MM14

Comment

Consultee	Janet Nuttall (34468)
Email Address	
Company / Organisation	Natural England
Address	
Event Name	Proposed Main Modifications 2018
Comment by	Natural England (Janet Nuttall - 34468)
Comment ID	PMM2018:69
Response Date	29/01/19 15:51
Consultation Point	Proposed Main Modification 14 (View)
Status	Processed
Submission Type	Email
Version	0.3
Files	Nuttall for Natural England Redacted.pdf

Please tell us whether you support or object to this proposed main modification. Please note: **Support:** if you select support you will be stating that you think this proposed main modification is both **sound** and **legally compliant**. **Object:** if you select object you will be stating that you think this proposed main modification is either **unsound** and/ or is **not legally compliant**.

Do you

Support

It is important to understand how you think this proposed main modification is not sound. Please refer to the 'Proposed Submission Representations Advice Note' for more information about the options here. Please tick all that apply.

Do you consider this proposed main modification is not sound because it is not...

Please enter your representation here. You should say why you either support this proposed main modification or why you think it is not sound and/ or not legally compliant.

Please note: There are no limits on the length of representations but please be as concise as possible, including only that which is necessary to explain your representation. You can support your representation with supporting documents if you wish (see below) but please include clear references and reasoning as to why any attachments support your representation.

Note: Any representations that rely entirely on supporting documents and state 'See attached report' or similar for this question will not be accepted.

Please enter your representation here.

MM14 - we welcome inclusion of additional text within policy LP 32 Biodiversity and Geodiversity to clarify the package of on and off-site mitigation and monitoring measures that developers may be expected to deliver, or provide a contribution towards their delivery, to address impacts to designated sites.

Summary

Welcome inclusion of additional text.

Family or Company Name: Gladman Developments Agent: Hourigan, Marc PMM: MM15

Comment

Agent	Marc Hourigan (1198382)
Email Address	
Address	
Consultee	Gladman Developments (1118265)
Email Address	
Company / Organisation	Gladman Developments
Address	
Event Name	Proposed Main Modifications 2018
Comment by	Gladman Developments (Gladman Developments - 1118265)
Comment ID	PMM2018:53
Response Date	28/01/19 11:01
Consultation Point	Proposed Main Modification 15 (View)
Status	Processed
Submission Type	Email
Version	0.5
Files	Hourigan for Gladman Developments.pdf

Please tell us whether you support or object to this proposed main modification. Please note: **Support:** if you select support you will be stating that you think this proposed main modification is both **sound** and **legally compliant**. **Object:** if you select object you will be stating that you think this proposed main modification is either **unsound** and/ or is **not legally compliant**.

Do you

Object

It is important to understand how you think this proposed main modification is not sound. Please refer to the 'Proposed Submission Representations Advice Note' for more information about the options here. Please tick all that apply.

Do you consider this proposed main modification is not sound because it is not...

Please enter your representation here. You should say why you either support this proposed main modification or why you think it is not sound and/ or not legally compliant.

Please note: There are no limits on the length of representations but please be as concise as possible, including only that which is necessary to explain your representation. You can support your representation with supporting documents if you wish (see below) but please include clear references and reasoning as to why any attachments support your representation.

Note: Any representations that rely entirely on supporting documents and state 'See attached report' or similar for this question will not be accepted.

Please enter your representation here.

4.1 Whilst Gladman note that these modifications outline that the SEL's will not deliver in full within the Plan period and that some delivery will be beyond this it provides no further details within the Plan of the anticipated delivery rates for these key sites. Gladman recommend that the Council identify within the Plan the anticipated delivery from these sites within the plan period inline with the Inspectors recommendations. This will provide further clarity.

Supporting documents

If you would like you can support your representation with supporting documents. Please provide a description for any documents you upload and clearly reference them in your representation.

If you want to refer to a publication that is available elsewhere or that is subject to copyright that you do not control please provide a link to a website where it is available or give a full reference (including author(s), full title and date of publication) in your comment.

By submitting a supporting document you give permission for the council to use it for the purposes of drawing up planning policy for Huntingdonshire and to reproduce the document for such purposes.

Please note: There is no limit to the size of documents that can be uploaded but please only upload relevant documents and consider the use of extracts for long documents.

To upload more than one document first select your first document and upload it, then save your comment using the button at the bottom of the page. You can then select another document to upload.

Hourigan for Gladman Developments.pdf

Please tell us whether changes can be made to address the issue(s) you have identified.

Can the issue(s) you have identified be addressed Yes by making changes to the proposed main modification?

Please tell us what changes would address the issue(s) that you have identified.

You should say why these changes will make this proposed main modification sound and/ or legally compliant.

It would be helpful if you could include revised wording of any policy or text. Please identify additional text by underlining it (**U**) and identifying any text to be deleted by striking it through (**ABC**).

What changes would address the issue(s) that you have identified?

Gladman recommend that the Council identify within the Plan the anticipated delivery from these sites within the plan period inline with the Inspectors recommendations. This will provide further clarity.

Summary

Recommend anticipated delivery is identified within the plan.

Page 373

Family or Company Name: Urban & Civic Agent: David Lock Associates (Kimber, Tom) PMM: MM15

Comment

Agent	Tom Kimber (992838)
Email Address	
Company / Organisation	David Lock Associates
Address	
Consultee	Urban & Civic (992844)
Company / Organisation	Urban&Civic
Address	
Event Name	Proposed Main Modifications 2018
Comment by	Urban&Civic (Urban & Civic - 992844)
Comment ID	PMM2018:66
Response Date	29/01/19 16:40
Consultation Point	Proposed Main Modification 15 (View)
Status	Processed
Submission Type	Email
Version	0.7
Files	Kimber, David Lock for Urban

Please tell us whether you support or object to this proposed main modification. Please note: **Support:** if you select support you will be stating that you think this proposed main modification is both **sound** and **legally compliant**. **Object:** if you select object you will be stating that you think this proposed main modification is either **unsound** and/ or is **not legally compliant**.

Do you

Object

Do you consider this proposed main modification Not Sound **to be sound?**

It is important to understand how you think this proposed main modification is not sound. Please refer to the 'Proposed Submission Representations Advice Note' for more information about the options here. Please tick all that apply.

Do you consider this proposed main modification is not sound because it is not...

Please enter your representation here. You should say why you either support this proposed main modification or why you think it is not sound and/ or not legally compliant.

Please note: There are no limits on the length of representations but please be as concise as possible, including only that which is necessary to explain your representation. You can support your representation with supporting documents if you wish (see below) but please include clear references and reasoning as to why any attachments support your representation.

Note: Any representations that rely entirely on supporting documents and state 'See attached report' or similar for this question will not be accepted.

Please enter your representation here.

These representations are submitted on behalf of Urban&Civic by David Lock Associates. Urban&Civic own 100% of Alconbury Weald and are development partners of Wintringham Park, St Neots East as well as being master developer for both sites. Urban&Civic therefore have a long-term interest in the successful delivery of growth within Huntingdonshire. Urban&Civic welcome the opportunity to provide representations on the proposed Main Modifications of the draft Huntingdonshire Local Plan 2018. Urban&Civic have taken an active interest in the evolution of the plan and have commented on previous stages and iterations of the Huntingdonshire Local Plan. This representation relates to Proposed Main Modification 15 and 25 in relation to Strategic Expansion Locations 1.1 and 2. The representation highlights potential soundness and practical difficulties with the imposition of a 'delivery cap' and the proposed modification that not all dwellings will be built by the end of the plan period taking account of the proximity of other nearby allocations. SEL1.1 Former Alconbury Weald Proposed Modification 15 9.8a It is not anticipated that all of the proposed dwellings associated with this allocation will be built by the end of the plan period. When assessed against realistic rates of annual delivery, including taking into account the proximity of other nearby allocations, it is estimated that final completion of the site will be beyond 2036. This will be reviewed through the Council's annual housing trajectory. Whilst adjacent sites to Alconbury Weald are proposed to be allocated in the draft Local Plan neither SEL1.2 (RAF Alconbury) nor the two sites at HU1 (Ermine Street) have yet been granted Outline Planning Permission. As set out in the HDC Annual Monitoring Report 2018, SEL1.2 is currently programmed to start delivering dwellings until 2023/24 and HU1 in 2020/21 at the earliest. As a consequence, it is difficult to assess how these sites have been justified to impact current delivery at Alconbury Weald, given that Alconbury Weald has had Outline Planning Consent since 2014 and has been completing increasing numbers of dwellings year-on-year since 2016. The proposed addition of text to review delivery through the Council's annual housing trajectory is supported. Urban&Civic would like to reiterate the assertion made in the submitted Matter 6 Written Statement that a combination of factors (large site size, early provision of infrastructure, location of Enterprise Zone, potential for multiple delivery fronts) mean that the Alconbury Weald is well established to accelerate delivery and is likely to be relatively unaffected by adjacent allocations that are not yet consented. An average of 250 units per annum over the plan period at Alconbury Weald is not considered to be exceptional given the factors set out above and is a lower average than has been achieved on other comparable sites. There are likely to be additional practical consequences in relation to deliverability if the projected timescale for development is delayed beyond the end of the plan period: • The Alconbury Weald Outline Planning Permission (2014) contains a Condition that stipulates that all reserved matters applications shall be made to HDC within twenty years of Outline Planning Consent. Development must start within two years of the final reserved matters approval. Clearly therefore, any increase in the length of development would impact the ability to meet this Outline Planning Condition. • Furthermore, a slower rate of delivery would impact upon the projected timings and discussions regarding the delivery of those s106 obligations which are due to be discharged prior to a set number of residential occupations.

Summary

Highlights potential soundness and practical difficulties with the imposition of a 'delivery cap' and the proposed modification that not all dwellings will be built by the end of the plan period taking account of the proximity of other nearby allocations. Contends that delivery of an average of 250 dwellings per year at Alconbury Weald alone is not exceptional and is a lower average than has been achieved on

other comparable sites. Any increase in the length of development would impact the ability to meet the Outline Planning Condition.to submit all reserved matters within 20 years of outline consent anddevelopment to commence within 2 years of REM consent.



Mr A Moffat Planning Services Huntingdonshire District Council Pathfinder house St Mary's Street Huntingdon Cambridgeshire PE29 3TN

29 th	lar	nuar	v 20	119
23	Jai	Iuai	V 21	J I J

Dear Sir/Madam,

UAC013/TK

Modifications 2018 for Consultation

RE: Huntingdonshire Local Plan to 2036: Proposed Main

These representations are submitted on behalf of Urban&Civic by David Lock Associates.

Urban&Civic own 100% of Alconbury Weald and are development partners of Wintringham Park, St Neots East as well as being master developer for both sites. Urban&Civic therefore have a long-term interest in the successful delivery of growth within Huntingdonshire.

Urban&Civic welcome the opportunity to provide representations on the proposed Main Modifications of the draft Huntingdonshire Local Plan 2018. Urban&Civic have taken an active interest in the evolution of the plan and have commented on previous stages and iterations of the Huntingdonshire Local Plan.

This representation relates to Proposed Main Modification 15 and 25 in relation to Strategic Expansion Locations 1.1 and 2. The representation highlights potential soundness and practical difficulties with the imposition of a 'delivery cap' and the proposed modification that not all dwellings will be built by the end of the plan period taking account of *the proximity of other nearby allocations.*

Yours sincerely,



DAVID LOCK ASSOCIATES LIMITED 50 North Thirteenth Street Central Milton Keynes Buckinghamshire MK9 3BP

+44 (0) 1908 666276

mail@davidlock.com

www.davidlock.com

Tom Kimber Associate

Email: tkimber@davidlock.com

cc: Tim Leathes, James Scott, Joe Dawson (Urban&Civic)



SEL1.1 Former Alconbury Weald

Proposed Modification 15

9.8a It is not anticipated that all of the proposed dwellings associated with this allocation will be built by the end of the plan period. When assessed against realistic rates of annual delivery, including taking into account the proximity of other nearby allocations, it is estimated that final completion of the site will be beyond 2036. This will be reviewed through the Council's annual housing trajectory.

Whilst adjacent sites to Alconbury Weald are proposed to be allocated in the draft Local Plan neither SEL1.2 (RAF Alconbury) nor the two sites at HU1 (Ermine Street) have yet been granted Outline Planning Permission. As set out in the HDC Annual Monitoring Report 2018, SEL1.2 is currently programmed to start delivering dwellings until 2023/24 and HU1 in 2020/21 at the earliest. As a consequence, it is difficult to assess how these sites have been justified to impact current delivery at Alconbury Weald, given that Alconbury Weald has had Outline Planning Consent since 2014 and has been completing increasing numbers of dwellings year-on-year since 2016. The proposed addition of text to review delivery through the Council's annual housing trajectory is supported.

Urban&Civic would like to reiterate the assertion made in the submitted Matter 6 Written Statement that a combination of factors (large site size, early provision of infrastructure, location of Enterprise Zone, potential for multiple delivery fronts) mean that the Alconbury Weald is well established to accelerate delivery and is likely to be relatively unaffected by adjacent allocations that are not yet consented. An average of 250 units per annum over the plan period at Alconbury Weald is not considered to be exceptional given the factors set out above and is a lower average than has been achieved on other comparable sites.

There are likely to be additional practical consequences in relation to deliverability if the projected timescale for development is delayed beyond the end of the plan period:

- The Alconbury Weald Outline Planning Permission (2014) contains a Condition that stipulates that all reserved matters applications shall be made to HDC within twenty years of Outline Planning Consent. Development must start within two years of the final reserved matters approval. Clearly therefore, any increase in the length of development would impact the ability to meet this Outline Planning Condition.
- Furthermore, a slower rate of delivery would impact upon the projected timings and discussions regarding the delivery of those s106 obligations which are due to be discharged prior to a set number of residential occupations.

SEL2 St Neots East

Proposed modification 22:

10.4a It is not anticipated that all of the proposed dwellings associated with this allocation will be built by the end of the plan period. When assessed against realistic rates of annual delivery, including taking into account the proximity of other nearby allocations, it is estimated that final completion of the site will be beyond 2036. This will be reviewed through the Council's annual housing trajectory.

Given that the Strategic Expansion Location at St Neots East (SEL 2) consists of two sites (Wintringham Park and Land East of Loves Farm) it is unclear which other nearby allocations have been justified to have an impact upon delivery at St Neots East. As proposed by the Main Modifications, the other nearby allocations within the St Neots East Spatial Planning Area consist of the following:

SN1 St Mary's Urban Village, St Neots: approximately 45 homes
SN2 Loves Farm Reserved Site, St Neots: approximately 40 dwellings
SN3: Cromwell Road North, St Neots: approx. 80 dwellings
SN4: Cromwell Road Car Park, St Neots: approx. 20 dwellings
SN5: Former Youth Centre, Priory Road, St Neots approx.14 dwellings allocation to be deleted
SN6: North of St James Road, Little Paxton: approx. 35 homes

These relatively small-scale sites are not considered to materially impact upon delivery rates at SEL2.



Furthermore, the current trajectories for the sites at both Wintringham Park and Land East of Loves Farm have anticipated completion dates in advance of the end of the plan period in 2035/36 (currently 2033/34 for Wintringham Park and 2027/28 for Loves Farm East). If it is accepted that delivery rates at these two sites will be slower than anticipated - as proposed by the modifications – there is still potential for these sites to be completed within the plan period. The proposed addition of text to review delivery through the Council's annual housing trajectory is supported.

Similar to comments made above in relation to Alconbury Weald, there are likely to be practical consequences – which go to the heart of the effective deliverability of the site allocation - if the projected timescale is delayed in terms of meeting the Outline Planning Permission Condition (all reserved matters to be made within eighteen years at Wintringham Park) and potential for delayed projected timings for delivery of s106 obligations.

Family or Company Name: Gladman Developments Agent: Hourigan, Marc PMM: MM16

Comment	
Agent	Marc Hourigan (1198382)
Email Address	
Address	
Consultee	Gladman Developments (1118265)
Email Address	
Company / Organisation	Gladman Developments
Address	
Event Name	Proposed Main Modifications 2018
Comment by	Gladman Developments (Gladman Developments 1118265)
Comment ID	PMM2018:54
Response Date	28/01/19 11:03
Consultation Point	Proposed Main Modification 16 (View)
Status	Processed
Submission Type	Email
Version	0.5
Files	Hourigan for Gladman Developments.pdf

Please tell us whether you support or object to this proposed main modification. Please note: **Support:** if you select support you will be stating that you think this proposed main modification is both **sound** and **legally compliant**. **Object:** if you select object you will be stating that you think this proposed main modification is either **unsound** and/ or is **not legally compliant**.

Do you

Object

It is important to understand how you think this proposed main modification is not sound. Please refer to the 'Proposed Submission Representations Advice Note' for more information about the options here. Please tick all that apply.

Do you consider this proposed main modification is not sound because it is not...

Please enter your representation here. You should say why you either support this proposed main modification or why you think it is not sound and/ or not legally compliant.

Please note: There are no limits on the length of representations but please be as concise as possible, including only that which is necessary to explain your representation. You can support your representation with supporting documents if you wish (see below) but please include clear references and reasoning as to why any attachments support your representation.

Note: Any representations that rely entirely on supporting documents and state 'See attached report' or similar for this question will not be accepted.

Please enter your representation here.

4.1 Whilst Gladman note that these modifications outline that the SEL's will not deliver in full within the Plan period and that some delivery will be beyond this it provides no further details within the Plan of the anticipated delivery rates for these key sites. Gladman recommend that the Council identify within the Plan the anticipated delivery from these sites within the plan period inline with the Inspectors recommendations. This will provide further clarity.

Supporting documents

If you would like you can support your representation with supporting documents. Please provide a description for any documents you upload and clearly reference them in your representation.

If you want to refer to a publication that is available elsewhere or that is subject to copyright that you do not control please provide a link to a website where it is available or give a full reference (including author(s), full title and date of publication) in your comment.

By submitting a supporting document you give permission for the council to use it for the purposes of drawing up planning policy for Huntingdonshire and to reproduce the document for such purposes.

Please note: There is no limit to the size of documents that can be uploaded but please only upload relevant documents and consider the use of extracts for long documents.

To upload more than one document first select your first document and upload it, then save your comment using the button at the bottom of the page. You can then select another document to upload.

Hourigan for Gladman Developments.pdf

Please tell us whether changes can be made to address the issue(s) you have identified.

Can the issue(s) you have identified be addressed Yes by making changes to the proposed main modification?

Please tell us what changes would address the issue(s) that you have identified.

You should say why these changes will make this proposed main modification sound and/ or legally compliant.

It would be helpful if you could include revised wording of any policy or text. Please identify additional text by underlining it (**U**) and identifying any text to be deleted by striking it through (**ABC**).

What changes would address the issue(s) that you have identified?

Gladman recommend that the Council identify within the Plan the anticipated delivery from these sites within the plan period inline with the Inspectors recommendations. This will provide further clarity.

Summary

Recommend anticipated delivery is identified within the plan.

Page 381

Family or Company Name: SpittalField Holdings & Bloor Homes Agent: Bidwells (Rawlings, Stacey) PMM: MM17

Comment

Agent	Mrs Stacey Rawlings (1118781)
Email Address	
Company / Organisation	Bidwells
Address	
Consultee	SpittalField Holdings & Bloor Homes (1198465)
Address	C/o Agent
	-
Event Name	Proposed Main Modifications 2018
Comment by	SpittalField Holdings & Bloor Homes (1198465)
Comment ID	PMM2018:71
Response Date	29/01/19 16:56
Consultation Point	Proposed Main Modification 17 (View)
Status	Processed
Submission Type	Email
Version	0.6
Files	Rawlings for Bidwells MM17 Redacted.docx

Please tell us whether you support or object to this proposed main modification. Please note: **Support:** if you select support you will be stating that you think this proposed main modification is both **sound** and **legally compliant**. **Object:** if you select object you will be stating that you think this proposed main modification is either **unsound** and/ or is **not legally compliant**.

Do you

Support

It is important to understand how you think this proposed main modification is not sound. Please refer to the 'Proposed Submission Representations Advice Note' for more information about the options here. Please tick all that apply.

Do you consider this proposed main modification is not sound because it is not...

Please enter your representation here. You should say why you either support this proposed main modification or why you think it is not sound and/ or not legally compliant.

Page 382

Please note: There are no limits on the length of representations but please be as concise as possible, including only that which is necessary to explain your representation. You can support your representation with supporting documents if you wish (see below) but please include clear references and reasoning as to why any attachments support your representation.

Note: Any representations that rely entirely on supporting documents and state 'See attached report' or similar for this question will not be accepted.

Please enter your representation here.

Response to Huntingdonshire's Local Plan to 2036: Main Modifications 2018 on behalf of SpittalField Holdings Ltd and Bloor Homes (South Midlands) – ID: 1118804 Main Modification 17: Policy HU1 Ermine Street, Huntingdon, Additional supporting text Comment We note the additional supporting text for Policy HU1 (rather than a change to the Policy itself). This reflects the Inspector's observations regarding the anticipated housing delivery from the allocated sites within the Huntingdon SPA and their ability to all be built out in full during the plan period to 2036. The pace of delivery will be checked through the Council's monitoring process and reported on annually. At the examination hearings all noted that the Outline Planning Application for the southern part of HU1: Ermine Street had been submitted (18/01918/OUT). The application includes a design code for approval to facilitate early submission of Reserved Matters for a first phase of development. It is anticipated that this allocation will commence on site during 2020 with an anticipated 10-year build-out period for the 1,000 unit parcel to the south. We support the proposed modification as explanatory text on the basis that this does not undermine the delivery targets for our clients Site.

Supporting documents

If you would like you can support your representation with supporting documents. Please provide a description for any documents you upload and clearly reference them in your representation.

If you want to refer to a publication that is available elsewhere or that is subject to copyright that you do not control please provide a link to a website where it is available or give a full reference (including author(s), full title and date of publication) in your comment.

By submitting a supporting document you give permission for the council to use it for the purposes of drawing up planning policy for Huntingdonshire and to reproduce the document for such purposes.

Please note: There is no limit to the size of documents that can be uploaded but please only upload relevant documents and consider the use of extracts for long documents.

To upload more than one document first select your first document and upload it, then save your comment using the button at the bottom of the page. You can then select another document to upload.

Rawlings for Bidwells MM17_Redacted.docx

Summary

Support Main Modification 17. This reflects the Inspectors observations regarding anticipated delivery within the Huntingdon SPA. Delivery of the first phase at HU1 is anticipated to commence in 2020. We support the proposed modification as explanatory text on the basis that this does not undermine the delivery targets for our clients site.



We note the additional supporting text for Policy HU1 (rather than a change to the Policy itself). This reflects the Inspector's observations regarding the anticipated housing delivery from the allocated sites within the Huntingdon SPA and their ability to all be built out in full during the plan period to 2036. The pace of delivery will be checked through the Council's monitoring process and reported on annually.

At the examination hearings all noted that the Outline Planning Application for the southern part of HU1: Ermine Street had been submitted . The application includes a design code for approval to facilitate early submission of Reserved Matters for a first phase of development. It is anticipated that this allocation will commence on site during 2020 with an anticipated 10-year build-out period for the 1,000 unit parcel to the south.

We support the proposed modification as explanatory text on the basis that this does not undermine the delivery targets for our clients Site.

Bidwells John Ormond House 899 Silbury Boulevard Central Milton Keynes MK9 3XJ Family or Company Name: St John's College Agent: Savills (Rowland, Paul) PMM: MM17

Comment

Agent	Mr Paul Rowland (1198302)		
Email Address			
Company / Organisation	Savills		
Address			
Consultee	St John's College, Cambridge (34950)		
Address	c/o Agent c/o Agent *		
Event Name	Proposed Main Modifications 2018		
Comment by	St John's College, Cambridge (34950)		
Comment ID	PMM2018:32		
Response Date	23/01/19 13:30		
Consultation Point	Proposed Main Modification 17 (View)		
Status	Processed		
Submission Type	Web		
Version	0.3		

Please tell us whether you support or object to this proposed main modification. Please note: **Support:** if you select support you will be stating that you think this proposed main modification is both **sound** and **legally compliant**. **Object:** if you select object you will be stating that you think this proposed main modification is either **unsound** and/ or is **not legally compliant**.

Do you

Support

It is important to understand how you think this proposed main modification is not sound. Please refer to the 'Proposed Submission Representations Advice Note' for more information about the options here. Please tick all that apply.

Do you consider this proposed main modification is not sound because it is not...

Please enter your representation here. You should say why you either support this proposed main modification or why you think it is not sound and/ or not legally compliant.

Please note: There are no limits on the length of representations but please be as concise as possible, including only that which is necessary to explain your representation. You can support your representation

Page 385

with supporting documents if you wish (see below) but please include clear references and reasoning as to why any attachments support your representation.

Note: Any representations that rely entirely on supporting documents and state 'See attached report' or similar for this question will not be accepted.

Please enter your representation here.

I am writing on behalf of St. John's College, Cambridge in response to your consultation exercise regarding proposed Main Modifications. On behalf of our clients we have previously made representations to your Local Plan 2036 process under Comment ID HLP2036-PS:263 putting forward the case for annual monitoring of the delivery of houses to be a specific requirement of planning policy. We have noted the Inspector's view that housing delivery from major allocated sites might not all be built out by the end of the plan period. We accept that this will be something the Council monitors and if necessary responds to in the early years of the plan. We note that no specific changes are proposed to the nature and extent or composition of the allocations themselves in light of the proposed modifications sought by the Inspector. We accept that delivery can be affected by market conditions across the period but the Council's key objective remains early delivery of as many of the allocated dwellings as possible. The best and arguably only thing the Council can do to pursue that objective and address the issue positively is to ensure that favourable planning permissions are granted at the earliest opportunity so that our clients are in a position to respond positively to market trends. We therefore SUPPORT the wording of the proposed modification, which highlights the need for the Council to monitor and review the Local Plan, but does so in a way which does not undermine the confidence of landowners and developers to pursue development with certainty where this is in accordance with the Local Plan.

Summary

Supports proposed main modification 17 highlighting the need for the Council to monitor and review the Local Plan.

Family or Company Name: Price, Nick Agent: Brown & Co. Barfords (Page, Martin) PMM: MM20

Comment

Agent	Mr Martin Page (1114230)		
Email Address			
Company / Organisation	Brown & Co Barfords		
Address			
Consultee	Mr Nick Price (1117165)		
Address			
Event Name	Proposed Main Modifications 2018		
Comment by	Mr Nick Price (1117165)		
Comment ID	PMM2018:35		
Response Date	28/01/19 15:27		
Consultation Point	Proposed Main Modification 20 (View)		
Status	Processed		
Submission Type	Web		
Version	0.5		
Files	Modification Statement (1) Modification Statement Appendix B Modification Statement Appendix A <u>Modification Statement (2)</u> Modification Statement		

Please tell us whether you support or object to this proposed main modification. Please note: **Support:** if you select support you will be stating that you think this proposed main modification is both **sound** and **legally compliant**. **Object:** if you select object you will be stating that you think this proposed main modification is either **unsound** and/ or is **not legally compliant**.

Do you

Object

Do you consider this proposed main modification Not Sound **to be sound?**

It is important to understand how you think this proposed main modification is not sound. Please refer to the 'Proposed Submission Representations Advice Note' for more information about the options here. Please tick all that apply.

Do you consider this proposed main modification		Positively prepared
is not sound because it is not	•	Justified

Please say whether you think this proposed main modification is legally compliant. Please refer to the 'Proposed Submission Representations Advice Note' for more information about the issues covered by legal compliance.

Do you consider this proposed main modification Not legally compliant **to be legally compliant?**

Please enter your representation here. You should say why you either support this proposed main modification or why you think it is not sound and/ or not legally compliant.

Please note: There are no limits on the length of representations but please be as concise as possible, including only that which is necessary to explain your representation. You can support your representation with supporting documents if you wish (see below) but please include clear references and reasoning as to why any attachments support your representation.

Note: Any representations that rely entirely on supporting documents and state 'See attached report' or similar for this question will not be accepted.

Please enter your representation here.

1. The first justification in the Proposed Main Modifications Sustainability Appraisal for the deletion of the site is factually incorrect. The site is not flood zone 3a. 2. Allocation HU9 has been an element of the emerging plan for more than 5 years and has been through 4 consultation stages with known flood issues, and the Plan was considered to be sound. Consequently, there has been no change of circumstances in flood terms that now justify Modification 20. 3. The site benefits from flood defences maintained by the Environment Agency. The Environment Agency has previously confirmed the site flooded in 1947 however in 1998 whilst flood water was present on the fields to the east on the other side of the A1123, the Environment Agency do not believe the site was effected. Thus flood defences appear to have functioned as designed and without issue during this event. 4. A planning application for development that accords with allocation HU9 including 40% affordable units has been submitted to the Council and this is supported by a site specific Flood Risk Assessment and Sustainable Drainage Strategy, which has not been challenged by the Environment Agency or the Lead Local Flood Authority. The FRA includes modelled flood data for the area provided by the Environment Agency and a topographical survey has established the roads surrounding the site provide a raised barrier and it is not considered that flood water from the River Great Ouse would come over these roads and towards the site under any circumstances in either a 1 in 100 year or 1 in 1000 year fluvial flood event. The roads include new highways constructed since the historic 1947 flood event and unlike the Environment Agency defences, which are reliant on maintenance, the roads provide a permanent defence of the land. 5. Consequently, the actual risk of the allocation site flooding is low, at below a 1 in 1000 year event and under normal circumstances this would mean that the site would be classified as lying within Flood Zone 1.6. This assessment is reflected in advice from the Environment Agency when commenting on the adjacent development proposals approved as recently as April 2018, when it was confirmed it was in process of updating mapping to show the site as lying in Flood Zone 1.7. For the reasons explained above it is evident there is confusion regarding the risk of flooding at the site and at the time of submitting this representation the Environment Agency has advised it is currently reviewing the flood zone classification for the allocation site HU9 with its flood modelling team. 8. In weighing up the application of the sequential test a further material consideration is the wider sustainable development aims as the allocation site is located within the Huntingdon Spatial Planning Area, which is a focus for growth. Therefore the relative merits of developing land benefiting from permanent flood defences where the actual risk of the site flooding is low (at below a 1 in 1000 year event) and in a highly sustainable settlement, should be weighed with the alternative of developing in less sustainable locations, such as the Key Service centres and smaller villages, or the intended greater reliance by

the Council on rural exceptions sites and Prior Approvals to make up the housing numbers. The inclusion of allocation HU9 in the submission plan by implication means the Council has found the site to be sequentially preferable to other land in flood zone 1.9. The proposed Modification is prejudicial to the land owners who, as supporters of the Submission Plan, have not had the opportunity to address the flood matters outlined above or to promote the site through participation in the Examination hearing sessions. 10. In relation to the second reason for the modification it is highlighted the deletion of allocation HU9 and other allocations to be compensated by a greater number of rural exception sites will reduce the level of growth in a sustainable Spatial Planning Area, which must be a negative impact, as opposed to the stated neutral impact. The above points are expanded in the attached statement and accompanying Appendices.

Supporting documents

If you would like you can support your representation with supporting documents. Please provide a description for any documents you upload and clearly reference them in your representation.

If you want to refer to a publication that is available elsewhere or that is subject to copyright that you do not control please provide a link to a website where it is available or give a full reference (including author(s), full title and date of publication) in your comment.

By submitting a supporting document you give permission for the council to use it for the purposes of drawing up planning policy for Huntingdonshire and to reproduce the document for such purposes.

Please note: There is no limit to the size of documents that can be uploaded but please only upload relevant documents and consider the use of extracts for long documents.

To upload more than one document first select your first document and upload it, then save your comment using the button at the bottom of the page. You can then select another document to upload.

Modification Statement (2)

Please tell us whether changes can be made to address the issue(s) you have identified.

Can the issue(s) you have identified be addressed Yes by making changes to the proposed main modification?

Please tell us what changes would address the issue(s) that you have identified.

You should say why these changes will make this proposed main modification sound and/ or legally compliant.

It would be helpful if you could include revised wording of any policy or text. Please identify additional text by underlining it (**U**) and identifying any text to be deleted by striking it through (**ABC**).

What changes would address the issue(s) that you have identified?

Retain allocation HU9.

Summary

Object to Main Modification 20 and the deletion of the allocation. The site specific Flood Risk Assessment and Sustainable Drainage Strategy submitted with a planning application for the site has not been challenged by the Environment Agency or the Lead Local Flood Authority. Modelled flood data for the area provided by the Environment Agency and a topographical survey has established the roads surrounding the site provide a raised barrier and it is not considered that flood water from the River Great Ouse would come over these roads and towards the site under any circumstances in either a 1 in 100 year or 1 in 1000 year fluvial flood event. Consequently, the actual risk of the allocation site flooding is low, at below a 1 in 1000 year event meaning that the site would be classified as lying within Flood Zone 1. This assessment is reflected in advice from the Environment Agency when commenting on the adjacent development proposals approved as recently as April 2018, when it was confirmed it was in process of updating mapping to show the site as lying in Flood Zone 1. Removing

the site could result in less sustainable locations for development, such as the Key Service centres and smaller villages, or greater reliance on rural exceptions sites and Prior Approvals to make up the housing numbers.



Objection representation in respect of proposed Main Modification 20 to the Huntingdonshire Local Plan to 2036 and the intended deletion of site HU9 for residential development of approximately 30 homes on land at Main Street, Hartford, Huntingdon, PE29 1YA

on behalf of Mr N Price



Prepared by: Martin Page, Planning Consultant

For and on behalf of Brown & Co.

Brown & Co is a leading provider of agency, professional and consultancy services across the whole range of rural, commercial, residential, and agricultural markets.

Date: January 2019.

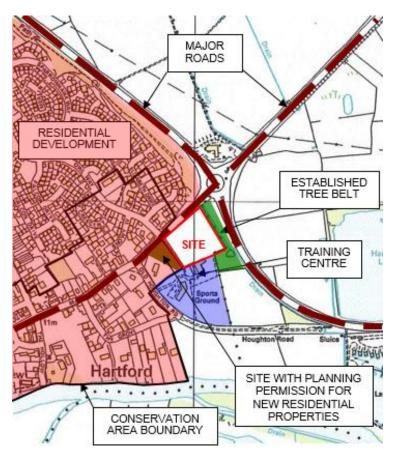
Reference: P-548P.

1.0 Introduction

1.1 Brown & Co Barfords have been instructed to submit the following Objection on behalf of Mr N Price representing the owners of land at Main Street, Hartford, Huntingdon, PE29 1YA that is allocated for residential development of approximately 30 homes (Site HU9) in the Submission Local Plan and is proposed to be deleted by Modification 20.

2.0 Background

2.1 The allocation site is located on the eastern edge of Huntingdon. To the north of the site is the Owl Way residential estate and to the south west is the property no. 2 Old Houghton Road where planning permission has recently been granted for 3 new dwellings. To the south the site is enclosed by the former West Anglia Training Centre (now in administration). The site is therefore enclosed by built form on three sides. The site is also on the Huntingdon to Cambridge Busway route with 3 services per hour during the day (in either direction) which run along Main Street and there are bus stops with real time information displays 2 minutes' walk from the site. The site is therefore in an accessible location and there are a range of services and facilities available within walking and cycling distance.



Proposed allocation site context.

2.2 The suitability of the site for development was justified in the Sustainability Appraisal on the grounds: The site is greenfield land on the edge of Huntingdon's built-up area and is well screened from the open countryside by a mature tree belt. Access to services and



employment are reasonable with good transport links available to Huntingdon town centre. The site does have flooding constraints and mitigation will be necessary. Access arrangements would need to be resolved to ensure highway safety.

- 2.3 Site allocation HU9 has been a content of the Local Plan for more than 5 years and this has passed through 4 consultation stages:
 - <u>Between May and July 2013</u> a draft Huntingdonshire Local Plan to 2036 (Stage 3) document was published for public consultation. This allocated the site for approximately 25 dwellings to include a mix of property types and sizes. The site was included in the Stage 3 consultation on the grounds 'the site performs well in the sustainability appraisal' and 'it is the last remaining parcel of land along Hartford Road contained within the A1123 and relates well to the existing built-up area'.
 - <u>Between January and March 2015</u> the Council undertook a further targeted public consultation on an updated draft Huntingdonshire Local Plan document. This retained the allocation, though the site area was enlarged to include part of the garden of No. 2 Old Houghton Road and identified a development of approximately 30 dwellings to include a mix of property types and sizes.
 - <u>Between July and August 2017</u> the Council undertook a further public consultation on an updated draft Huntingdonshire Local Plan document. This retained the allocation for a scheme of approximately 30 dwellings to include a mix of property types and sizes.
 - <u>Between December 2017 and February 2018</u> the Council undertook a public consultation on the Proposed Submission Plan.
- 2.4 The allocation has at times included neighbouring land forming part of the garden of the No. 2 Old Houghton Road. However planning permission has been granted for 3 dwellings on this land, most recently as 20th April 2018 (LPA Ref. No. 18/00089/FUL).
- 2.5 A planning application for development that accords with allocation HU9 including 40% affordable units has been submitted to the Council and this is currently under consideration (LPA Ref. No. 18/02239/OUT). This is supported by a site specific Flood Risk Assessment and Sustainable Drainage Strategy, which has not been challenged by the Environment Agency or the Lead Local Flood Authority.

3.0 The Council's explanation for Modification 20

- 3.1 The Proposed Main Modifications Sustainability Appraisal explains 'The removal of this allocation produces a positive impact in terms of removing the possibility of housing development on a site that is situated within flood zone 3a and the climate change allowance zone'.
- 3.2 The Main Modifications Sustainability Appraisal also explains 'The removal of the allocation reduces the certainty of housing provision within the Huntingdon Spatial Planning Area; however, it has a neutral impact overall as the Development Strategy seeks to permit approximately three quarters of all housing development within Spatial Planning Areas'.

4.0 Review of the justification for the deletion of Site HU9

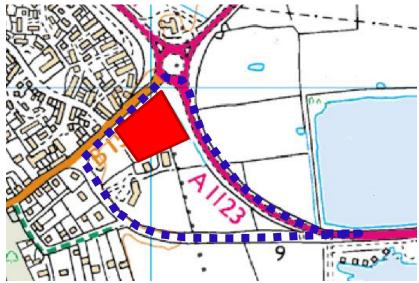
- 4.1 It is highlighted the first justification is factually incorrect. This refers to 'removing the possibility of housing development on a site that is situated within flood zone <u>3a'</u> However, the site is identified to be in flood zone 2, which is sequentially preferable to flood zone 3a.
- 4.2 The first justification is also at odds with the fact site was identified to be flood zone 2 in the Submission Local Plan, which the Council considered to be sound. Paragraph 9.86 of the Submission document states 'The site lies in flood zone 2 and is known to be at risk of surface water flooding so a site specific flood risk assessment will be essential. The site is defended against flooding by the raised roads near the northwestern and northeastern boundaries and by Environment Agency defences to the south. There is also a risk from surface water flooding, which is greatest in northern and eastern areas. The floor levels of dwellings should be raised above the maximum 1 in 100 year flood level taking account of climate change. A detailed explanation of flood risk management and mitigation measures will be required which should include provision of flood resilient structures. A flood response emergency plan should also be produced.'
- 4.3 Further, to aid the preparation of the Local Plan the Council prepared a 'Huntingdonshire Local Plan to 2036: Sequential test for flood risk'. This documents the sequential and exception tests for flood risk that were undertaken to inform site allocations in the Submission Local Plan. The assessment concludes that despite meeting the housing requirement, it was considered worthwhile to assess additional sites to increase flexibility of supply, and to take advantage of specific regeneration opportunities. The document includes allocation HU9, where it notes the use of the sequential approach is limited due to the site being located entirely within Flood Zone 2; therefore any Highly Vulnerable development placed within Flood Zone 2 will be required to pass the Exception Test. Safe access and egress is not considered an issue, although climate change may increase the extent of surface water and fluvial flooding in the future and have the potential to affect routes.
- 4.4 It is acknowledged the National Planning Policy Framework states the aim is to steer new development to areas with the lowest probability of flooding. However, in preparing the Plan the Council has had regard to the Framework and the allocation has been an element of the emerging plan for more than 5 years and has been through 4 consultation stages, and the Plan was considered to be sound. Consequently, there has been no change of circumstances in flood terms that now justify Modification 20.
- 4.5 The Planning Policy Guidance clarifies the Environment Agency Planning Flood Maps are the starting point for the sequential approach and the Flood Maps identify allocation site HU9 to be primarily within defended Flood Zone 3a, with small areas in the northern part of the site being in Flood Zone 2. The Huntingdonshire Strategic Flood Risk Assessment published in June 2017 is a level 1 and level 2 assessment that refines information on river and sea flooding risk shown on the Environment Agency's Flood Map for Planning. The Strategic Flood Risk Assessment concludes that allocation HU9 lies entirely in Flood Zone 2, with none of the site or surrounding land being classified as defended Flood Zone 3. The Assessment takes no account of the defences to the site provided by the Houghton flood defence bank that is maintained by the Environment Agency and encloses the village of



Houghton around its southern edge, extending westerly along the southern side of the Huntingdon Road (A1123) to the Old Houghton Road. The defences include measures to prevent the backflow of flood water north along the drains in the area including that running beneath Old Houghton Road and along the western side of the A1123 in the vicinity of the site. The defences are intended to provide a 1% AEP standard of protection.

- 4.6 It is highlighted that the Level 2 Detailed Site Assessment for the Main Street allocation produced (FLO/03) states 'There are no flood defences at this site' and this is clearly an error.
- 4.7 The Environment Agency have previously confirmed that the site flooded in 1947 however in 1998 whilst flood water was present on the fields to the east on the other side of the A1123, the Environment Agency do not believe the site was effected thus defences appear to have functioned as designed and without issue during this event.
- 4.8 The Environment Agency Flood Map is currently based upon model data from 2016, whereas the Strategic Flood Risk Assessment was produced in 2017 using updated modelling and therefore is considered to supersede the Environment Agency Flood Map, thus the site is identified to be Flood Zone 2, not defended Flood Zone 3. The Flood Zone 2 classification in the Strategic Flood Risk Assessment is believed to be solely due to flooding having historically occurred at the site in 1947.
- 4.9 The Strategic Flood Risk Assessment states the Level 2 assessment is not intended to replace site-specific FRAs and the Framework clarifies local planning authorities should only consider development in flood risk areas appropriate where informed by a site-specific flood risk assessment. To accompany the current planning application the landowners have commissioned a Flood Risk Assessment and Sustainable Drainage Strategy and this is attached – see Appendix A. In preparing the Assessment the Environment Agency has supplied modelled flood data for the area and the node applicable to the site identifies the 1 in 100 year flood level is 9.06 metres AOD and 1 in 1000 year flood level 9.37m AOD. The topographical survey has established the roads surrounding the site provide a raised barrier of a minimum level of about 9.5 metres AOD which is more than 400mm above the modelled 1 in 100 year flood level and about 150mm above the modelled 1 in 1000 year water level. As such it is not considered that flood water from the River Great Ouse would come over these roads and towards the site under any circumstances in either a 1 in 100 year or 1 in 1000 year fluvial flood event. The roads include new highways constructed since the historic 1947 flood event and unlike the Environment Agency defences, which are reliant on maintenance, the roads provide a permanent defence of the land.





Raised roads above the 1in 1000 year flood level identified by blue dots.

- 4.10 Given that the site would not flood during the 1 in 1000 year event due to the raised road embankments surrounding the site it would clearly not flood in a 1 in 100 year plus 65% climate change event where the water level is lower. Indeed the Strategic Flood Risk Assessment mapping, which included 23%, 35% and 65% allowances for climate change on a 1 in 100 year event shows that the site remained dry during all of these event.
- 4.11 Consequently, the actual risk of the allocation site flooding is low, at below a 1 in 1000 year event and under normal circumstances this would mean that the site would be classified as lying within Flood Zone 1. This is reflected in advice from the Environment Agency when commenting on the adjacent development proposals (para 2.4 above refers) when it was confirmed it was in process of updating mapping to show the site as lying in Flood Zone 1 *see Appendix B*. It is understood the Environment Agency has subsequently found some issues with its most recent modelling, and has therefore suspended the use of this model whilst these issues are investigated further and resolved. As such it has temporarily reverted to the use of an older version of the Flood Map for Planning.
- 4.12 It is clear there is a degree of conflict between flood related sources of information for the site, which is causing confusion as to how the site should be classified. The Environment Agency Flood Map for Planning until very recently (earlier in 2018) showed the allocation site as Flood Zone 2. However the currently available Environment Agency Flood Map for Planning shows the allocation site as defended flood zone 3a. The 2017 Huntingdonshire District Council Strategic Flood Risk Assessment Flood Zone mapping also indicates the site lies in Flood Zone 2. However, the Environment Agency flood level data and the topographical survey support that allocation site HU9 should be zone 1 and this is reflected in revised modelling being prepared by the Environment Agency. In light of the additional information that has been provided in connection with the planning application and subsequent exchanges, the Environment Agency has advised it is currently reviewing the flood zone for the allocation site HU9 with its flood modelling team.
- 4.13 It is clearly a material consideration in relation to the Sequential Test that the Environment Agency have previously indicated that when their latest modelling is finalised and released the site will likely be reclassified as Flood Zone 1, thus at a low risk of flooding from fluvial



and tidal sources, and in a zone in which the Sequential Test would be automatically passed.

- 4.14 Even if the Strategic Flood Risk Assessment flood zone 2 is given weight, due regard should be given to the defences identified above that effectively put the site in flood zone 1 according to the National Planning Policy Framework classification and the reliance on the Strategic Flood Risk Assessment, which takes no account of defences, is inappropriate. It is further highlighted that under the National Planning Policy Framework the proposed residential use is classified as a "more vulnerable" use that is appropriate in Flood Zone 2.
- 4.15 In weighing up the application of the sequential test a further material consideration is the wider sustainable development aims. The allocation site is located within the Huntingdon Spatial Planning Area which is a focus for growth in both the adopted and emerging new Local Plan. The town is one of the district's largest offering a wide range of services including the local hospital; number of schools and higher education; significant employment areas; a good range of shops; and leisure facilities and is therefore a very suitable location for housing growth. Growth in the town therefore offers the opportunity for development consistent with the sustainable development aims.
- 4.16 The relative merits of developing land in flood zone 2, but benefiting from permanent defences where the actual risk of the site flooding is low (at below a 1 in 1000 year event) and in a highly sustainable settlement, therefore needs to be weighed with the alternative of developing in less sustainable locations, such as the Key Service centres and smaller villages, or the intended greater reliance by the Council on rural exceptions sites and Prior Approvals to make up the housing numbers. The inclusion of allocation HU9 in the submission plan by implication means the Council has found the site to be sequentially preferable to other land in flood zone 1.
- 4.17 Due to its size and relationship to surrounding development the allocation site has not been in active agricultural use for a number of years and this has been limited to horse grazing. However, due to security and animal welfare issues the grazing use has tended to be intermittent and this has not generated sufficient finance for the active management of the site. Residential development with high quality well designed properties will therefore enable the land to be put to a beneficial use with landscaping enhancement for the local area.
- 4.18 Finally, the proposed Modification is prejudicial to the land owners who, as supporters of the Submission Plan, have not had the opportunity to address the flood matters outlined above or to promote the site through participation in the Examination hearing sessions.
- 4.19 In relation to the second reason for the modification that the removal of the allocation reducing the housing provision within the Huntingdon Spatial Planning Area has a neutral impact, this is challenged. Paragraph 4.15 of the Submission Plan states 'The spatial planning areas offer some of the best opportunities for promoting sustainable development in Huntingdonshire and meeting the everyday needs of residents in one place thereby reducing the need to travel'. Consequently the deletion of allocation HU9 and other allocations to be compensated by a greater number of rural exception sites will reduce the



level of growth in a sustainable Spatial Planning Area, which must be a negative impact as opposed to neutral impact.

5.0 Conclusions

- 5.1 The first justification in the Proposed Main Modifications Sustainability Appraisal for the deletion of the site is factually incorrect. The site is not flood zone 3a.
- 5.2 Allocation HU9 has been an element of the emerging plan for more than 5 years and has been through 4 consultation stages with known flood issues, and the Plan was considered to be sound. Consequently, there has been no change of circumstances in flood terms that now justify Modification 20.
- 5.3 The site benefits from flood defences maintained by the Environment Agency. The Environment Agency has previously confirmed the site flooded in 1947 however in 1998 whilst flood water was present on the fields to the east on the other side of the A1123, the Environment Agency do not believe the site was effected. Thus flood defences appear to have functioned as designed and without issue during this event.
- 5.4 A planning application for development that accords with allocation HU9 including 40% affordable units has been submitted to the Council and this is supported by a site specific Flood Risk Assessment and Sustainable Drainage Strategy, which has not been challenged by the Environment Agency or the Lead Local Flood Authority. The FRA includes modelled flood data for the area provided by the Environment Agency and a topographical survey has established the roads surrounding the site provide a raised barrier and it is not considered that flood water from the River Great Ouse would come over these roads and towards the site under any circumstances in either a 1 in 100 year or 1 in 1000 year fluvial flood event. The roads include new highways constructed since the historic 1947 flood event and unlike the Environment Agency defences, which are reliant on maintenance, the roads provide a permanent defence of the land.
- 5.5 Consequently, the actual risk of the allocation site flooding is low, at below a 1 in 1000 year event and under normal circumstances this would mean that the site would be classified as lying within Flood Zone 1.
- 5.6 This assessment is reflected in advice from the Environment Agency when commenting on the adjacent development proposals approved as recently as April 2018, when it was confirmed it was in process of updating mapping to show the site as lying in Flood Zone 1.
- 5.7 For the reasons explained above it is evident there is confusion regarding the risk of flooding at the site and at the time of submitting this representation the Environment Agency has advised it is currently reviewing the flood zone classification for the allocation site HU9 with its flood modelling team.
- 5.8 In weighing up the application of the sequential test a further material consideration is the wider sustainable development aims as the allocation site is located within the Huntingdon Spatial Planning Area, which is a focus for growth. Therefore the relative merits of developing land benefiting from permanent flood defences where the actual risk of the site



flooding is low (at below a 1 in 1000 year event) and in a highly sustainable settlement, should be weighed with the alternative of developing in less sustainable locations, such as the Key Service centres and smaller villages, or the intended greater reliance by the Council on rural exceptions sites and Prior Approvals to make up the housing numbers. The inclusion of allocation HU9 in the submission plan by implication means the Council has found the site to be sequentially preferable to other land in flood zone 1.

- 5.9 The proposed Modification is prejudicial to the land owners who, as supporters of the Submission Plan, have not had the opportunity to address the flood matters outlined above or to promote the site through participation in the Examination hearing sessions.
- 5.10 In relation to the second reason for the modification it is highlighted the deletion of allocation HU9 and other allocations to be compensated by a greater number of rural exception sites will reduce the level of growth in a sustainable Spatial Planning Area, which must be a negative impact, as opposed to the stated neutral impact.

APPENDIX A



ENGINEERING

Flood Risk Assessment & Sustainable Drainage Strategy for the Proposed Development of 27 Residential Dwellings on Land Off Main Street, Hartford

Contents

- 1 Introduction
- 2 Site Description
- 3 Sources of Potential Flood Risk
- 4 The Proposal
- 6 Sustainable Drainage Strategy
- 6 Assessment
- 7 Conclusion

Appendices

- 1 Site Location Plan
- 2 Environment Agency Flood Map for Planning
- 3 Strategic Flood Risk Assessment Mapping Flood Zones
- 4 Strategic Flood Risk Assessment Mapping Climate Change
- 5 Environment Agency Modelled and Historical Flood Data
- 6 Topographic Survey of the Site and Surrounding Road Network
- 7 Indicative Site Layout
- 8 Indicative Drainage Layout
- 9 Micro Drainage Calculations: Infiltration Discharge
- 10 Micro Drainage Calculations: Greenfield Run Off Rate
- 11 Micro Drainage Calculations: Positive Discharge

1506 - FRA & DS Aug 2018

MTC Engineering (Cambridge) Ltd.

Flood Risk Assessment & Sustainable Drainage Strategy for the Proposed Development of 27 Residential Dwellings on Land Off Main Street, Hartford

1 Introduction

- 1.1 MTC Engineering (Cambridge) Limited has been asked to provide a Flood Risk Assessment and Sustainable Drainage Strategy in respect of the proposed residential redevelopment of approximately 1.2Ha of land off Main Street, Hartford, on behalf of Messrs. N Price and E Howson.
- 1.2 This Flood Risk Assessment and Sustainable Drainage Strategy is based on the following information:-
- 1.2.1 Site survey by ASC Surveys Limited.
- 1.2.2 Environment Agency Modelled and Historical Flooding Data;
- 1.2.3 Huntingdonshire District Council Strategic Flood Risk Assessment;
- 1.2.4 Proposed Site Layout by Brown & Co;
- 1.2.5 Cambridgeshire County Council Surface Water Drainage Guidance for Developers;
- 1.2.6 British Geological Survey information.
- 1506 FRA & DS Aug 2018 1

- 1.3 All the comments and opinions contained in this report including any conclusions are based on the information available to MTC Engineering (Cambridge) Ltd. during our investigations. The conclusions drawn could therefore differ if the information is found to be inaccurate, incomplete or misleading. MTC Engineering (Cambridge) Ltd. accept no liability should this prove to be the case, nor if additional information exists or becomes available with respect to this site.
- 1.4 MTC Engineering (Cambridge) Ltd. makes no representation whatsoever concerning the legal significance of its findings or any other matters referred to in the following report. Except as otherwise requested by the client, MTC Engineering (Cambridge) Ltd. are not obliged and disclaim any obligation to update the report for events taking place after the Assessment was undertaken.
- 1.5 This report is a Flood Risk Assessment and Sustainable Drainage Strategy relating to flooding and drainage issues associated with the proposed development. The information presented and conclusions drawn are based on statistical data and are for guidance purposes only. This report provides no guarantee against flooding of the study site or elsewhere, nor as to the absolute accuracy of water levels, flow rates and associated probabilities quoted.

2 Site Description

- 2.1 The Site is located on the southeastern side of Main Street (the B1514) and western side of the A1123, in eastern Hartford.
- 2.2 The site is approximately square in shape, occupies an area of approximately 1.2Ha and is currently occupied by an agricultural field. It is allocated for the development of approximately 30 homes (HU 9) in Huntingdonshire's Local Plan to 2036: Proposed Submission 2017.
- 2.3 To the northwest the site is bound by Main Street, past which lies residential development off Owl Way. Main Street is generally about a metre or so higher than the northern part of the site, with the lowest section of Main Road present on the stretch between the roundabout junction with the A1123 at the northern corner of the site and junction with Old Huntingdon Road to the west of the site being 9.8 metres above Ordnance Datum (AOD) at the location of the existing site access. The majority of Main Road this stretch of Main Road is at levels of between 10 and 10.5 metres AOD.
- 2.4 To the northeast the site is bound by the A1123, past which lies open agricultural land and also Hartford Lake which is about 300 metres east of the site. The A1123 is again embanked above adjacent land, falling from a level of almost 11 metres AOD at the junction with Main Street at the northern corner of the site to a level of about 9.6 metres AOD at the junction with Old Houghton Road (now a cycleway/bus route only) to the southeast of the site.
- 2.5 To the south and east of the site lies number 2 Houghton Road and a training centre which are on the northern/eastern side of Old Houghton Road, along with some further agricultural land. West past Old Houghton Road lies existing residential development off The Grove, with the main body of Hartford lying to the west of the site. South past Houghton Road lies some agricultural land and then the River Great Ouse which flows in an easterly direction approximately 300 metres south of the site.

- 2.6 Old Houghton Road runs in a southerly direction from Main Street then easterly direction to the A1123, although the eastern part of Old Houghton Road in now only used as a bus route and cycleway. The southern section of Old Houghton Road is at a level of about 9.5 metres AOD, although there is a bank along the northern side of the majority of this section to levels of about 10.3 metres. Old Houghton Road then rises in a northerly direction to levels of about 10.7 metres at the junction with Main Street.
- 2.7 As such Main Street, the A1123, and Old Houghton Road form a continuous embankment to a minimum level of about 9.5 metre AOD around the triangle of land made up of the site, number 2 Old Houghton Road, the training centre, and other agricultural land, with the majority of this land being at a slightly lower level than these roads.
- 2.8 The site itself falls in a southeasterly direction from levels of above 9 metres AOD in the northern area adjacent to Main Road to levels of about 8.6/8.7 metres AOD along the southeastern boundary.
- 2.9 A small drain runs along the northeastern boundary of the site in a southerly direction, having flowed beneath Hartford Road through a 450mm culvert. This drain then flows through a short length of dual pipe (about 600mm diameter) at the eastern corner of the site, then continues southeast along the southern side of the A1123 before flowing east beneath the A1123/Old Houghton Road through a dual 600mm pipe. Environment Agency defences located at the downstream side of this outfall prevent backflow of flood water in a northerly direction along this drain towards the site.
- 2.10 There is a small pond in the eastern corner of the site, which is thought to be in continuity with ground water levels and created for agricultural use. Whilst there are a few other small drains present in the vicinity of the site these are located outside of the triangle of roads surrounding the site.
- 2.11 There are no further surface water features of note in the vicinity of the site.

2.12 British Geological Survey Mapping indicates that the bedrock geology underlying the site is the Oxford Clay formation, with a superficial geology of river terrace deposits of sand and gravel also present.

3 Sources of Potential Flood Risk

- 3.1 In accordance with The National Planning Policy Framework all forms of flood risk need to be considered in relation to any development.
- 3.2 The first form of flood risk to be considered in respect of The National Planning Policy Framework is fluvial flooding.
- 3.3 The River Great Ouse which flows in an easterly direction approximately 300m south of the site is the only significant source of fluvial flood risk to the site, with the Environment Agency Flood Map for Planning (Appendix 2) indicating that the site lies primarily within defended Flood Zone 3a but with small areas in the northern part of the site being in Flood Zone 2.
- 3.4 The Huntingdonshire District Council Strategic Flood Risk Assessment map (Appendix 3) however indicates that the site lies entirely in Flood Zone 2 with none of the site or surrounding land being classified as defended Flood Zone 3.
- 3.5 The Environment Agency Flood Map is currently based upon model data from 2016, whereas the Strategic Flood Risk Assessment was produced in 2017 using updated modelling and therefore being the most recent available source of flood data is considered to supersede the Environment Agency Flood Map, thus it is considered that the site is classified as Flood Zone 2 not defended Flood Zone 3.
- 3.6 The Strategic Flood Risk Assessment also provides mapping of a 1 in 100 year event with 'central' 25%, 'higher central' 35% and 'upper end' allowances for climate change, as provided in Appendix 4. This mapping shows that the site would remain dry in all of the above events, thus is considered to be at a low risk of flooding during a 1 in 100 year event even with allowance for climate change.
- 3.7 The Environment Agency have supplied modelled flood data for the area, a copy of which is provided in Appendix 5.
- 1506 FRA & DS Aug 2018

6

- 3.8 The node applicable to the site is node EA052349LO0117 at which the 1 in 100 year flood level is 9.06 metres AOD and 1 in 1000 year flood level 9.37m AOD, with the flows at these levels being 99.56 cumecs and 103.84 cumecs respectively.
- 3.9 As can be seen from the survey of the roads surrounding the site (Appendix 5) these provide a raised barrier of a minimum level of about 9.5 metres AOD which is more than 400mm above the modelled 1 in 100 year flood level and about 150mm above the modelled 1 in 1000 year water level.
- 3.10 As such it is not considered that flood water from the River Great Ouse would come over these roads and towards the site under any circumstances in either a 1 in 100 year or 1 in 1000 year fluvial flood event.
- 3.11 Current modelled climate change allowances have not been modelled by the Environment Agency, with the only modelled climate change water level being 9.17m AOD based upon 20% climate change, where the modelled flow was 100.02 cumecs. As the 1 in 100 year flow was 99.56 cumecs, which indicates a flow increase of 0.023 cumecs per % climate change.
- 3.12 As such even in the maximum 65% climate change flood event that requires consideration under current guidelines flows in a 1 in 100 year event would increase by approximately 1.5 cumecs to 101.06 cumecs. As such they would remain more than 2.5 cumecs below the 1 in 1000 year flow that has been modelled, and thus the 1 in 100 year plus 65% climate change water level would be less than the 1 in 1000 year water level of 9.37m AOD.
- 3.13 Given that the site would not flood during the 1 in 1000 year event due to the raised road embankments surrounding the site it would clearly not flood in a 1 in 100 year plus 65% climate change event where the water level is lower. As such the Strategic Flood Risk Assessment mapping which shows that the site would remain dry during a 1 in 100 year plus climate change event is considered to be correct.

- 3.14 It should be noted that whilst Environment Agency defences in the area terminate at the eastern end of Old Houghton Road, defences include measures to prevent the backflow of flood water north along the drains in the area including that running beneath Old Houghton Road and along the western side of the A1123 in the vicinity of the site.
- 3.15 As such unless this defence failed flood water would not come back up this watercourse towards the site, thus given the level of adjacent roads protecting the site from flood water coming across land it is considered that the site is fully protected against fluvial flooding from the River Great Ouse in 1 in 100 year, 1 in 100 year plus climate change and 1 in 1000 year flood events.
- 3.16 In the unlikely event that the Environment Agency defence failed and allowed water to flow northwards along the drain running along the western side of the A1123 during a fluvial flood event this would be a slow process due to the twin 600mm pipes restricting the flow capacity, with water gradually beginning to pond in the land to the north of the A1123. Lower lying areas adjacent to the drain would be effected first, with ponding gradually spreading northwards through this triangle of land towards the site.
- 3.17 It is unlikely that water levels in this area of flood plain would actually reach same level as water levels in the Great Ouse Channel under any circumstances, although even if this were to occur during a 1 in 100 year event the northern section of the site would remain dry, whilst the southeastern section would be subject to shallow ponding to a depth of up to about 300mm in the majority of the southern area. During a 1 in 1000 year event the northwestern area of the site would remain dry, with the water level in the southern part being a maximum depth of about 600mm
- 3.18 The Environment Agency have previously confirmed that the site flooded in 1947 however in 1998 whilst flood water was present on the fields to the west on the other side of the A1123 the Environment Agency do not believe the site was effected thus defences appear to have functioned as designed and without issue during this event.

8

- 3.19 The only other fluvial flood risk to the site comes from the small drain along the eastern boundary of the site with the worst case flood risk involving a blockage of either the channel itself or the culvert at the eastern edge of the site.
- 3.20 During any such event water would simply flow south past the blockage before rejoining the drain channel downstream, with the only anticipated impact being a little bit of surface water flooding occurring in the vicinity of the blockage.
- 3.21 Overall it is considered that the risk of fluvial flooding to the site is low with the only significant risk of flooding to the site coming from the potential failure of Environment Agency defences allowing flow in a northerly direction up the drain adjacent to the site. This would result in a gradual filling of the basin formed by the triangle of roads surrounding the site, with the higher parts of the site remaining dry and lower parts possibly subjected to shallow ponding.
- 3.22 The second source of flood risk to be considered in accordance with The National Planning Policy Framework is flooding from the sea.
- 3.23 This site is well inland and with existing ground levels in the order of 9 metres AOD is considered to be at a low risk of flooding from the sea.
- 3.24 The third form of flood risk to be considered in respect of The National Planning Policy Framework is flooding from land.
- 3.25 Intense rainfall, often of short duration, that is unable to soak into the ground or enter drainage systems can quickly run off land and result in local flooding. In developed areas, this flood water can be polluted with domestic sewage with foul sewer surcharge and overflow. Local topography and built form can have a strong influence on the direction and depth of flow. The design of development down to a micro level can influence or exacerbate this. Overland flow paths need to be taken into account in development to minimise the risk of flooding from overland flow.

- 3.26 The A1123 and Old Houghton Road provide embanked barriers against any overland flow coming towards the site from the east, south, or west.
- 3.27 Overland flow could potentially come southeast onto Main Street from the residential development to the north, however much of this area is garden space rather than impermeable hence overland flows are less likely to develop, whilst any flows that did develop would likely either enter highway drainage systems or be channeled along the local road network by raised kerbs.
- 3.28 In the event that any overland flow did come onto the site from Main Road this would likely be at the low point in Main Road at the existing site access, and any such flow would simply be across the site in a southeasterly direction and into the drain along the eastern boundary of the site without having a significant impact upon the site, other than the potential forming of shallow ponding at low spots on the site such as at the existing pond in the southeastern corner of the site.
- 3.29 The surface water flood map shows that the only area of ponding that may occur on the site in a 'high risk' 1 in 30 year event being an extremely small area of shallow flooding in the southeastern corner of the site at the low spot/pond.
- 3.30 In a 'medium risk' 1 in 100 year event the extent of flooding would be a little greater in the southeastern area of the site, however other than at the existing pond the depth of water would remain below 300mm.
- 3.31 In a 'low risk' 1 in 1000 year event the extent of flooding would again increase, with comparison of flood extents and levels on the site survey indicating a ponded water level of approximately 8.9m AOD.
- 3.32 As such the overall the majority of the site is considered to be at only a low or very low risk of flooding from surface water, however adequate steps will be taken to ensure that the proposed development is adequately protected against any potential risk of surface water flooding as detailed in Section 4.
- 1506 FRA & DS Aug 2018 10

- 3.33 The fourth form of flood risk to be considered in accordance with The National Planning Policy Framework is flooding from rising groundwater.
- 3.34 Groundwater flooding occurs when water levels in the ground rise above surface elevations. It is most likely to occur in low lying areas underlain by permeable rocks (aquifers). These may be extensive, regional aquifers, such as chalk or sandstone, or may be localised sands and river gravels in valley bottoms underlain by less permeable rocks. Water levels below the ground rise during wet winter months, and fall again in the summer as water flows out into rivers. In very wet winters, rising water levels may lead to the flooding of normally dry land.
- 3.35 Geological Mapping indicates that the site is underlain by a bedrock geology of clay which would not have a water table, however a perched water table may be present in the overlying superficial geology of sand and gravels.
- 3.36 Based upon the pond in the eastern corner of the site which is likely to be in continuity with ground water levels this indicates a water level of about 7.7 metres at the site at the time of survey, which is about a metre below most site levels.
- 3.37 Under normal circumstances it is anticipated that any outflow of groundwater would be directly to the River Great Ouse or result in the development of spring lines in the lower lying land to the south of Old Houghton Road.
- 3.38 During a fluvial flood event on the River Great Ouse however it is possible that ground water levels would rise at the site and it is possible that some outflow could occur, however the impact upon the site would be less than that which would occur in the event that Environment Agency defences failed during a 1 in 100 year plus climate change fluvial flood event or 1 in 1000 year flood event, whilst there was no recorded groundwater flooding occurring at the site during the 1998 event when water was present in surrounding fields.

- 3.39 The fifth form of flood risk to be considered in accordance with the National Planning Policy Framework is the risk of flooding from blocked, overloaded, or burst sewers and water mains.
- 3.40 Should any sewer or water main block, become overloaded, or burst on Main Road any water which came on to the site would likely do so in the vicinity of the existing access, and would simply flow across the site in a south easterly direction and into the drain along the eastern boundary of the site without having a significant impact upon the site.
- 3.41 The last form of flood risk to be considered in accordance with the National Planning Policy Framework is flooding from reservoirs, canals or other artificial sources.
- 3.42 Grafham Water lies about 11km southwest of the site, and should its dam burst water would flood down Diddington Brook to the River Great Ouse where it would occupy much of the flood plain of the River Great Ouse both upstream and downstream of this point.
- 3.43 Environment Agency mapping indicates that the flood extent in such an event would be similar to a 1 in 100 year fluvial flood event on the River Great Ouse in the vicinity of the site, however makes no allowance for defences and it is anticipated that the fluvial defences and raised roads in the vicinity of the site would ensure that the site remained dry during any such event.
- 3.44 Further to the above Grafham Water is owned and maintained by Anglian Water Services Ltd, thus it is anticipated that the dam will remain well maintained and its risk of failure is low.
- 3.45 There are no further artificial sources of flood risk to the site and the overall risk of flooding to the site from artificial sources is considered to be low.

4 The Proposal

- 4.1 The proposal involves the outline Planning Application for the residential development of the site with 27 dwellings, as shown by the indicative site layout provided in Appendix 7.
- 4.2 Overall it is considered that the flood risk to the site by any means is low, with the site being defended against flooding by the surrounding embankments. Even in the event that Environment Agency measures to prevent backflow were to fail, flow beneath these embankments would be restricted by the twin 600mm culvert, and it is anticipated that water levels that would occur on site would remain significantly below water levels in the main River Great Ouse channel.
- 4.3 Therefore the minimum finished floor level of all dwellings will be set at above 9.37 metres AOD which is equivalent to the 1 in 1000 year water level on the River Great Ouse channel which is higher than the 1 in 100 year plus 65% climate change water level and higher than any water level likely to develop on site under any circumstances.
- 4.4 It is not considered that any further flood resistant or resilient construction is required at the site.
- 4.5 The raised floor levels will ensure that the proposed dwellings are adequately protected against flooding from any other potential source including flooding from surface water where the maximum water level anticipated during a 1 in 1000 year event is approximately 8.9m AOD.
- 4.6 The superficial geology will likely provide acceptable infiltration rates for infiltration systems to be used as a means of drainage at the proposed development. Infiltration testing in accordance with BRE 365 will therefore take place to fully determine infiltration rates once outline planning permission has been granted and if acceptable infiltration rates are achieved then all surface water discharge from the development will be to infiltration systems designed in accordance with CIRIA Report 156.

^{1506 –} FRA & DS Aug 2018

- 4.7 In the event that either acceptable infiltration rates are not achieved or groundwater levels are too high to allow infiltration drainage to be used then surface water drainage will be via a positive system discharging to the adjacent ditch system running along the eastern boundary of the site, with discharge rates restricted to a maximum discharge rate of 2.0 liters per second during all events up to and including a 1 in 100 year plus 40% climate change event.
- 4.8 The outline Surface Water Drainage Strategy detailed in Section 5 has therefore been developed in compliance with all current relevant local and national guidance, with full detailed drainage design to be completed in line with this strategy and submitted for approval at the detailed design phase once outline planning permission is granted.
- 4.9 Foul drainage from the proposed development will either be to the existing foul sewerage network, via a pumped system if necessary, or to a package treatment plant discharging to the adjacent drain with all necessary discharge consents/permits obtained from relevant bodies such as the Environment Agency.

5 Sustainable Drainage Strategy

5.1 **Point of Discharge and Discharge Rate**

- 5.1.1 In line with the Drainage Hierarchy, surface water should be discharged to the ground via infiltration systems where feasible. Whilst the site is underlain by a bedrock sandstone geology which is largely permeable, the superficial geology is a much lower permeability geology in which infiltration systems are unlikely to prove feasible.
- 5.1.2 Infiltration testing in line with BRE365 will however be carried out once conditional planning permission has been granted, and if acceptable rates obtained then all surface water from the proposed development will be drained via infiltration systems.
- 5.1.3 $5x10^{-6}$ m/s is generally considered the lowest rate at which infiltration systems provide an acceptable means of surface water discharge, thus if rates below this are obtained during testing then the second preferable method of discharge in line with the Drainage Hierarchy is discharge to a surface watercourse.
- 5.1.4 If acceptable infiltration rates are not achieved and a positive discharge solution is required then discharge will be to the watercourse along the northeastern boundary of the site, with post development discharge rates will be restricted to a maximum discharge rate of 2.0 l/s during all rainfall events up to and including a 1 in 100 year plus 40% climate change event.
- 5.1.5 As such regardless of the infiltration rates obtained during testing the proposed development can be drained in line with rather the first or second method required by the Drainage Hierarchy.
- 5.1.6 It is therefore considered appropriate to require full detailed infiltration testing at the detailed design phase rather than current planning application stage, with this information to be secured by planning condition.

5.2 Drainage Areas and Attenuation Volumes

- 5.2.1 An indicative drainage area plan is provided in Appendix 8, which shows that the total post development roof area of the new buildings is anticipated to be approximately 2,020m², with approximately 2,130m² of shared access and parking areas, and 980m² of road areas. As such the total post development drained area will be approximately 0.513Ha in total.
- 5.2.2 Based upon the minimum feasible infiltration rate of 5×10^{-6} m/s (0.018m/hr), the Micro Drainage calculations (Appendix 9) indicate that a base depth of 320mm beneath the parking areas and access areas to be permeably surfaced (with 30% void space) would be sufficient to accommodate run off from the 0.415Ha area roof and permeable accesses/parking areas during a 1 in 100 year plus 40% climate change event. Alternatively dependent upon the final detailed design the base thickness of the paving may be reduced, with cellular units such as aquacell instead used beneath some areas.
- 5.2.3 Infiltration calculations also indicate that the adoptable highway area (for which the Local Highway Authority are unlikely to accept permeable paving) could be successfully drained by an infiltration basin with a base are of 61.5m² and area of 190.5m² as shown on the indicative drainage layout in Appendix 8.
- 5.2.4 As such should an infiltration rate of 5×10^{-6} m/s be achieved during testing be achieved then the full post development drained area can be drained by infiltration. Should a rate higher than 5×10^{-6} m/s be achieved during testing then a reduced area/depth pond could be provided when detailed design takes place, thus the indicative pond shown is considered the worst case in terms of land take, and the base depth to permeable paving is considered to be worst case.
- 5.2.5 In the event that following testing rates are less than 5×10^{-6} m/s and a positive discharge is required, the Micro Drainage Calculations provided in Appendix 10 show that the QBAR greenfield discharge rate from this area is 1.3 litres per second (l/s), with the 1 in 1, 1 in 30, and 1 in 100 year discharge rates being 1.11/s, 3.21/s and 4.71/s respectively.
- 1506 FRA & DS Aug 2018

- 5.2.6 Sewers for Adoption 7th Edition indicates that the minimum diameter flow control generally accepted by undertakes is 75mm. The lowest discharge rate that can be feasibly achieved using such a flow control is 2 l/s, thus discharge from the post development site would be restricted to a maximum of 2 l/s during all rainfall events upto and including a 1 in 100 year plus 40% climate change event.
- 5.2.7 Whist 2 l/s is slightly above greenfield discharge rates, it is less than two thirds the existing 1 in 30 year greenfield rate and less than half the 1 in 100 year greenfield rate. As such the flow restriction proposed will reduce flows during more extreme rainfall events when surrounding drainage infrastructure is closest to capacity thereby providing a benefit in extreme events and reducing the downstream risk of flooding in these events.
- 5.2.8 The Micro Drainage calculations provided in Appendix 11 indicate that to attenuate discharge from the full post redevelopment area of 0.513Ha to 2.0l/s during a 1 in 100 year plus 40% climate change event will require an attenuation volume of about 347m³.
- 5.2.9 The pond shown on the indicative drainage layout provided in Appendix 11 will provide approximately 63m³ of attenuation, whilst assuming a base thickness of 300mm to the permeable paving area with 30% void space would provide a further 192m³ of attenuation. The remaining 93m³ of attenuation required will be provided by using 250m² of cellular storage beneath shared/private driveway areas that are permeably surfaced, which based upon aquacell units with 0.4m depth and 95% void space would provide 95m³ of attenuation. As such the attenuation required can be comfortable accommodated at the proposed development.
- 5.2.10 The outline calculations provided clearly demonstrate that post development surface water discharge will either be to infiltration if suitable rates are obtained during testing or can be restricted to a maximum rate of 2.0l/s during all events up to and including a 1 in 100 year plus 40% climate change rainfall event.

5.2.11 Full detailed design of the surface water drainage and attenuation systems will therefore only take place once planning approval has been granted and the layout finalized, and will be submitted for approval at the conditional discharge stage.

5.3 SuDS Systems Proposed at Development

- 5.3.1 Living/green roof systems are a preferred SuDS technique, given that they are a flood reduction measure, reduce pollution through filtration, and provide a landscape and wildlife benefit. In this instance however living roofs will not prove feasible, firstly as the dwellings are likely to have pitched roofs and secondly as maintenance requirements are onerous for single dwelling owners.
- 5.3.2 Water re-use systems such as rainwater harvesting and water butts that would allow rainwater to be re-used for purposed such as irrigation may be provided at the development. This will however only be confirmed at the detailed design stage, whilst any storage provided within such systems (which would overflow to the main surface water drainage network) will not be counted towards that required to accommodate the design rainfall event as such system may be full at the time the rainfall event occurs.
- 5.3.3 Basins and ponds are considered preferred SuDS features as they provide both a flood and pollution reduction measure along with landscape and wildlife benefits.
- 5.3.4 Given the size of the site there is sufficient area in which to incorporate an infiltration/attenuation pond, which will be provided in the low eastern area of the site to enable drainage by gravity as indicated on the indicative drainage plan provided in Appendix 8.
- 5.3.5 Permeable paving is a SuDS technique that is appropriate to use at most developments, and provides both a flood reduction benefit due to the attenuation provided in the base and a pollution reduction benefit due to the filtration of water as is passes through the permeable surfacing.

5.3.6 Permeable paving will therefore be used on all private access and parking areas at the development. At present the Local Highway Authority will not adopt permeable access roads, thus it is anticipated that the main access road will be impermeably surfaced, however if the Local Highway Authority position changes prior to the detailed application/design being undertaken then the main access road will also be permeably surfaced.

5.4 SuDS Treatment Stages

- 5.4.1 All surface water will receive an appropriate level of treatment in line with requirements prior to discharge to the surface water sewer network.
- 5.4.2 Drainage from all external hard standing/access areas which will be lightly trafficked requires two treatment stages prior to discharge. For the private access areas which will be permeably surfaced the first treatment stage will be via filtration through the permeable surfacing and second stage being filtration through the membrane (such as terram) in which the base layer would be wrapped.
- 5.4.3 For impermeable areas of adoptable highway the first treatment stage will therefore be through a traditional drainage system incorporating measures such as trapped gulleys, whilst the second stage will be via settlement and adsorption in the infiltration/attenuation basin to be provided.
- 5.4.4 Surface water from the roofs is considered clean discharge thus requires one treatment stage only prior to discharge, which will be provided by filtration through the membrane such as terram in which the base layer of the permeable paving will be used, whilst if a positive discharge is required an additional stage would also be provided by means of settlement and adsorption in the infiltration/attenuation pond.
- 5.4.5 All surface water will therefore receive the required number of treatment stages prior to discharge.

5.5 Maintenance of SuDS Systems

- 5.5.1 All drainage systems serving single dwellings only will be the responsibility of the dwelling owner to maintain.
- 5.5.2 Drainage systems serving multiple dwellings will likely be the responsibility of the management company set up to maintain communal areas of the development to maintain, with funding provided by the ground rent/service charge to be levied on dwellings.
- 5.5.3 The possible alternative is that sewage undertakers will be accepting SuDS systems by the time detailed design takes place (Sewers for Adoption 8 which covers adoption of SuDS is likely to be released and implemented in the near future). If this happens prior to detailed design and construction then the SuDS systems may be offered for adoption rather than maintained by a management company.
- 5.5.4 A full maintenance plan will be produced at the detailed design phase to all relevant parties once conditional planning approval has been granted covering all drainage systems at the site to ensure that relevant parties are aware of their responsibilities and the maintenance requirements of the systems provided.
- 5.6 Full detailed design of the surface water drainage system serving the development will only take place once conditional planning approval has been granted, with provision of the full detailed drainage design and associated information such as infiltration test results and maintenance plans to be secured by appending an appropriate planning condition to any planning approval granted.
- 5.7 This will be based on this outline Sustainable Drainage Strategy, which clearly demonstrates that the proposed redevelopment can be drained in accordance with all national and local requirements and that the design 1 in 100 year plus 40% climate change rainfall event can be dealt with on site without having an adverse impact upon the off-site risk of flooding.
- 1506 FRA & DS Aug 2018

6 Assessment

- 6.1 The proposal involves erection of 27 dwellings on land off Main Street, Hartford.
- 6.2 The site is shown as lying in Flood Zone 2 on the Strategic Flood Risk Assessment, and in defended Flood Zoe 3a on the Environment Agency Flood Map for Planning.
- 6.3 As the Strategic Flood Risk Assessment is based upon more recent hydraulic modelling than the Flood Map for Planning, thus is considered to represent the most up to date classification of the site, which is therefore considered to lie in Flood Zone 2.
- 6.4 Under the National Planning Policy Framework the proposed use is classified as a "more vulnerable" use. This use is appropriate in Flood Zone 2 without the need for an Exception Test, however a Sequential Test may be required.
- 6.5 The site has an allocation (HU 9) in Huntingdonshire's Local Plan to 2036: Proposed Submission 2017 for residential development, thus the Sequential Test has already been considered and has been passed by the proposed development. No further Sequential Test information is therefore required in this instance.
- 6.6 All the sources of flood risk to the proposed development have been considered in Section 3, and the only significant risk of flooding comes from the River Great Ouse.
- 6.7 The modelled in channel 1 in 100 year flood level is 9.06 metres AOD and 1 in 1000 year flood level 9.37m AOD, with the 1 in 1000 year flood level considered to exceed the 1 in 100 year plus 65% climate change level as it involves higher flows.
- 6.8 Surrounding road levels are significantly above these levels, whilst the Environment Agency have backflow prevention systems in place to prevent flooding back onto the beneath embankments from drains in the area. As such even if water could get onto the site water levels would be significantly lower than the modelled in channel levels referred to above.

- 6.9 The minimum floor level of the proposed dwellings will in any case be set at 9.37 metres AOD, which is equivalent to the 1 in 1000 year water level on the River Great Ouse channel which is higher than the 1 in 100 year plus 65% climate change water level and higher than any water level likely to develop on site under any circumstances.
- 6.10 It is not considered that any further flood resilient or resistant construction is required in this instance.
- 6.11 Surface water drainage from the proposed development will be to infiltration systems subject to satisfactory infiltration rates being achieved during testing and groundwater levels not being too high. If infiltration systems cannot be used as a means of surface water drainage then a positive system with attenuation and a flow control limiting discharge to the adjacent drain a maximum rate of 2.0 litres per second during all events upto and including a 1 in 100 year plus 40% climate change event.
- 6.12 Further details in relation to surface water drainage will be provided at the detailed design stage, with the outline drainage strategy provided in Section 5 clearly demonstrating that the proposed development can be drained in line with all local and national requirements and without having an adverse impact upon the off-site risk of flooding.
- 6.13 Foul drainage from the proposed development will be either to the existing foul network of to a package treatment plant discharging to the adjacent drain with all necessary permits and consents to be obtained.

7 Conclusion

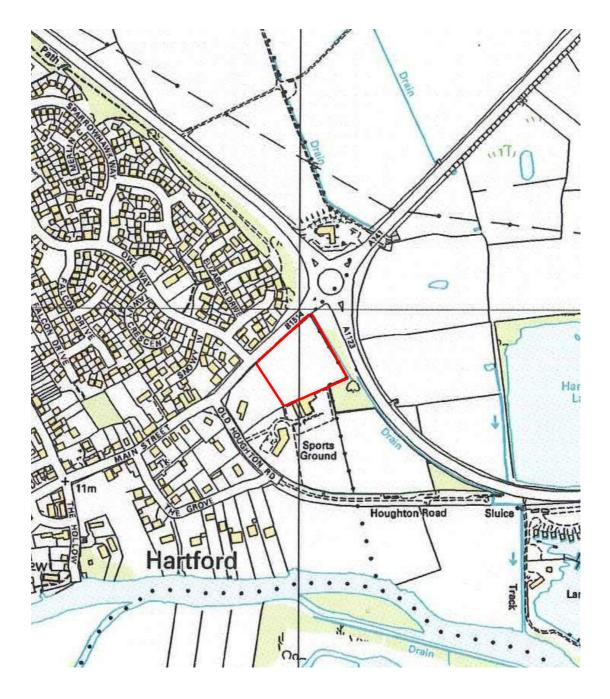
- 7.1 The proposal involves the development of 27 residential dwellings on land off Main Street, Hartford, as shown on the indicative layout provided in Appendix 8.
- 7.2 The site lies in Flood Zone 2 based upon the Strategic Flood Risk Assessment which is based upon more recent modelling than the Environment Agency Flood Map for Planning.
- 7.3 The Exception Test is not required for 'more vulnerable' development in Flood Zone2, whilst the site has an allocation in the Local Plan (HU 9) thus has already been considered to pass the Sequential Test.
- 7.4 Surveyed levels demonstrate that the roads surrounding the site on all sides are significantly above the modelled flood level during a 1 in 100 year event of 9.06m AOD and 1 in 1000 year water level of 9.37m AOD (considered to be higher than any 1 in 100 year plus climate change level. Environment Agency defences prevent the flow of flood water back up adjacent drains and the site is therefore fully defended against a 1 in 100 year and 1 in 1000 year event on the River Great Ouse.
- 7.5 In the unlikely event that the defences fail the finished floor level of the proposed dwellings will be set at a minimum height of 9.37 metres AOD which is the same as the modelled 1 in 1000 year flood level on the River Great Ouse which is a higher level than would occur on site in the unlikely event that defences failed and allowed water to come onto the site.
- 7.6 Surface water drainage will be to infiltration systems if acceptable rates are achieved in testing or to a positive system with discharge restricted to a maximum rate of 2 litres per second during all events upto and including a 1 in 100 year plus 40% climate change rainfall event, as fully detailed within the outline sustainable drainage strategy provided in Section 5.

- 7.7 The surface water drainage strategy clearly demonstrates that the site can be drained in line with all relevant local and national guidance and without adversely impacting the off-site risk of flooding. It is therefore appropriate to secure the full detailed drainage design by means of appending an appropriate planning condition to any approval granted.
- 7.8 There are no flood or drainage related grounds under the National Planning Policy Framework on which to oppose the erection of 27 dwellings on land off Main Road, Hartford.

APPENDIX 1

SITE LOCATION PLAN

1506 – FRA & DS Aug 2018



APPENDIX 2

ENVIRONMENT AGENCY FLOOD MAP FOR PLANNING



Flood map for planning

Your reference **1506**

Location (easting/northing)C525993/2729131

Created **17 Aug 2018 3:17**

Your selected location is in flood zone 3 – an area with a high probability of flooding that benefits from flood defences.

This means:

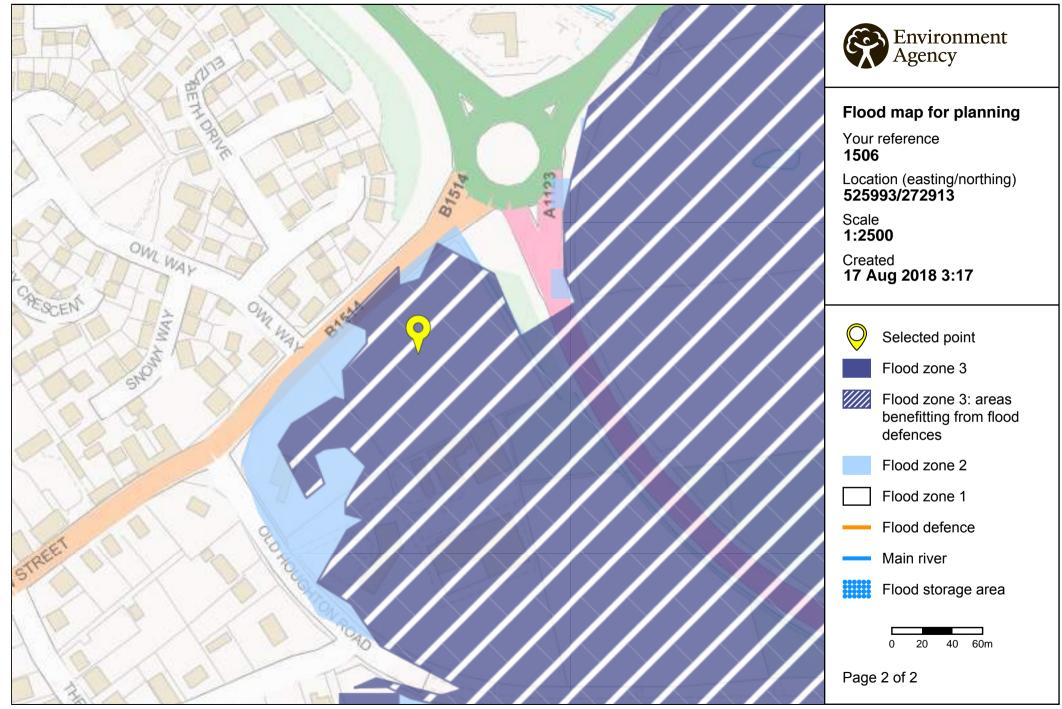
- you may need to complete a flood risk assessment for development in this area
- you should ask the Environment Agency about the level of flood protection at your location and request a Flood Defence Breach Hazard Map (You can email the Environment Agency at: enquiries@environment-agency.gov.uk)
- you should follow the Environment Agency's standing advice for carrying out a flood risk assessment (find out more at www.gov.uk/guidance/flood-risk-assessmentstanding-advice)

Notes

The flood map for planning shows river and sea flooding data only. It doesn't include other sources of flooding. It is for use in development planning and flood risk assessments.

This information relates to the selected location and is not specific to any property within it. The map is updated regularly and is correct at the time of printing.

The Open Government Licence sets out the terms and conditions for using government data. https://www.nationalarchives.gov.uk/doc/open-government-licence/version/3/



© Environment Agency copyright and / or database rights 2018. All rights reserved. © Crown Cpayeight and database right 2018. Ordnance Survey licence number 100024198.

APPENDIX 3

STRATEGIC FLOOD RISK ASSESSMENT MAPPING – FLOOD ZONES

SFRA 2017 map

Please refer to the SFRA report 2017 A for explanations of the information shown on this map.

Map Legend

Flood Zones	Flood Zone 2	Flood Zone 3a	Flood Zone 3b	
Climate Change Flood Risk	Central	Higher Central	Upper End	
Updated Flood Map for Surface Water	30 year extent	100 year extent	1,000 year extent	
Areas Susceptible to Ground Water Flooding	■ ≥ 75%	≧ 50% < 75%	≥ 25% < 50%	< 25%
Flood Warning Coverage	Flood warning area			

- Flood Zones Climate Change Flood Risk Updated Flood Map for Surface Water
- Areas Susceptible to Groundwater Flooding Flood Warning Coverage



APPENDIX 4

STRATEGIC FLOOD RISK ASSESSMENT MAPPING - CLIMATE CHANGE

SFRA 2017 map

Please refer to the SFRA report 2017 A for explanations of the information shown on this map.

Map Legend

Flood Zones	Flood Zone 2	Flood Zone 3a	Flood Zone 3b	
Climate Change Flood Risk	Central	Higher Central	Upper End	
Updated Flood Map for Surface Water	30 year extent	100 year extent	1,000 year extent	
Areas Susceptible to Ground Water Flooding	≥ 75%	≥ 50% < 75%	≥ 25% < 50%	< 25%
Flood Warning Coverage	Flood warning area			

- Flood Zones 🗷 Climate Change Flood Risk 🗉 Updated Flood Map for Surface Water
- Areas Susceptible to Groundwater Flooding Elood Warning Coverage



APPENDIX 5

ENVIRONMENT AGENCY MODELLED AND HISTORICAL FLOOD DATA

creating a better place



Emily Fell MTC Engineering (Cambridge) Ltd Our ref Date EAn2018/73180 14 February 2018

Dear Emily

Enquiry regarding Product 4 for Main Street, Hartford

Thank you for your enquiry which was received on 17 January 2018.

We respond to requests under the Freedom of Information Act 2000 and Environmental Information Regulations 2004.

The information we hold and a copy of the Flood Risk Assessment (FRA) advisory note is attached to my email. There are no defences in the area which would protect this property.

Informatives & Caveats

Limited Modelled Extents Provided - We have only provided a limited number of modelled flood extents for clarity. If you require further AEP extents we will be happy to provide them.

Historic Flooding - The historic flood map is an indicative outline of areas which have flooded. Not all properties within this area will have flooded.

AEP - Annual Exceedance Probability - The probability of a given event to occur in any one year. Please note that this is not a return period.

Climate Change Allowances - Please note that the 1%+CC AEP flood level in the above table will be based on the 1% annual probability flood event including an additional 20% increase in peak flows to account for climate change impacts. We have released new guidance on climate change allowances for the purpose of flood risk assessments, which is available on our website at https://www.gov.uk/guidance/flood-risk-assessments-climate-change-allowances. You may need to undertake further assessment / modelling of future flood risk using different climate change allowances to ensure your assessment of future flood risk is based on the best available evidence.

If you have any queries regarding our data please contact the Flood and Coastal Risk Management team on 0208 474 5245.



Name	Product 4
Description	Detailed Flood Risk Assessment Map centred on Main Street, Hartford
Licence	Open Government Licence
Information Warnings	None
Information Warning - OS background mapping	The mapping of features provided as a background in this product is © Ordnance Survey. It is provided to give context to this product. The Open Government Licence does not apply to this background mapping. You are granted a non-exclusive, royalty free, revocable licence solely to view the Licensed Data for non-commercial purposes for the period during which the Environment Agency makes it available. You are not permitted to copy, sub-license, distribute, sell or otherwise make available the Licensed Data to third parties in any form. Third party rights to enforce the terms of this licence shall be reserved to OS.
Attribution	Contains Environment Agency information © Environment Agency and/or database rights.
	Contains Ordnance Survey data © Crown copyright 2017 Ordnance Survey 100024198.

Data Available Online

Many of our flood datasets are available online:

- Flood Map For Planning (<u>Flood Zone 2</u>, <u>Flood Zone 3</u>, <u>Flood Storage Areas</u>, <u>Flood Defences</u>, <u>Areas Benefiting from Defences</u>)
- Risk of Flooding from Rivers and Sea
- Historic Flood Map
- <u>Current Flood Warnings</u>

Additional information

Please be aware that we now charge for planning advice provided to developers, agents and landowners. If you would like advice to inform a future planning application for this site then please complete our <u>https://www.gov.uk/government/publications/pre-planning-application-enquiry-form-preliminary-opinion</u> and email it to our Sustainable Places team at: <u>planning.brampton@environment-agency.gov.uk</u>. They will initially provide you with a free response identifying the following:

- the environmental constraints affecting the proposal;
- the environmental issues raised by the proposal;
- the information we need for the subsequent planning application to address the issues identified and demonstrate an acceptable development;
- any required environmental permits.

East Anglia Area

Ipswich Öffice, Iceni House, Cobham Road, Ipswich, Suffolk, IP3 9JD Brampton Office, Bromholme Lane, Brampton, Huntingdon, PE28 4NE General Enquiries: 03708 506506 Email: <u>enquiries@environment-agency.gov.uk</u> Website: <u>https://www.gov.uk/government/organisatiops/envigonment-agency</u> If you require any further information from them (for example, a meeting or the detailed review of a technical document) they will need to set up a charging agreement. Further information can be found on our <u>website</u>.

Please note we have published revised climate change allowances, which are available online. These new allowances will need to be reflected in your Flood Risk Assessment. If you want to discuss this please call our Sustainable Places team on 020 8474 5242.

Please get in touch if you have any further queries or contact us within two months if you'd like us to review the information we have sent.

Yours sincerely

Karen Brown

Karen Brown

Customers and Engagement Officer

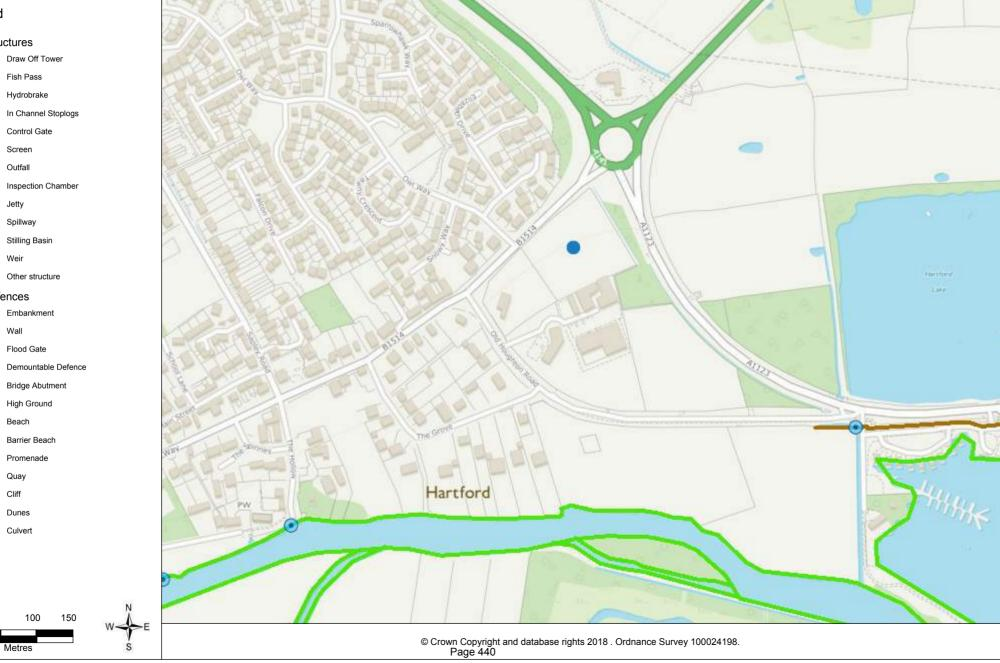
Direct dial: 02030 255472

P4 73180 Hartford PE29 1XU

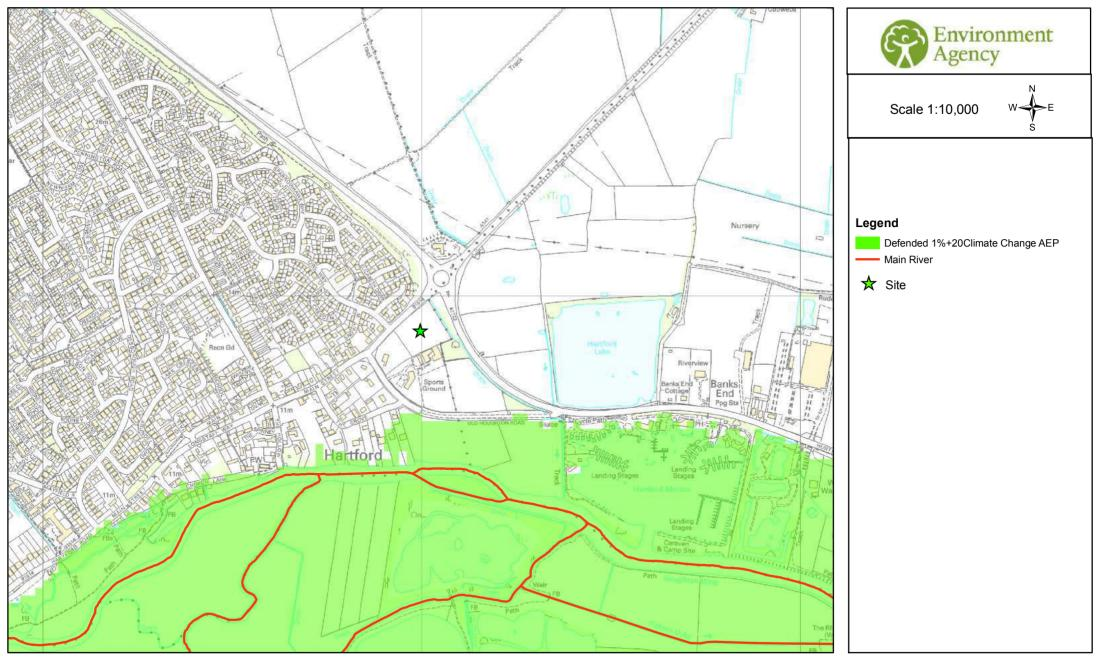


Legend Structures Draw Off Tower Fish Pass 0 Hydrobrake In Channel Stoplogs Control Gate 0 Screen Outfall Inspection Chamber 0 Jetty Spillway 0 Stilling Basin Weir 0 Other structure ۲ Defences Embankment Wall Flood Gate Demountable Defence Bridge Abutment High Ground Beach Barrier Beach Promenade Quay Cliff Dunes Culvert

0

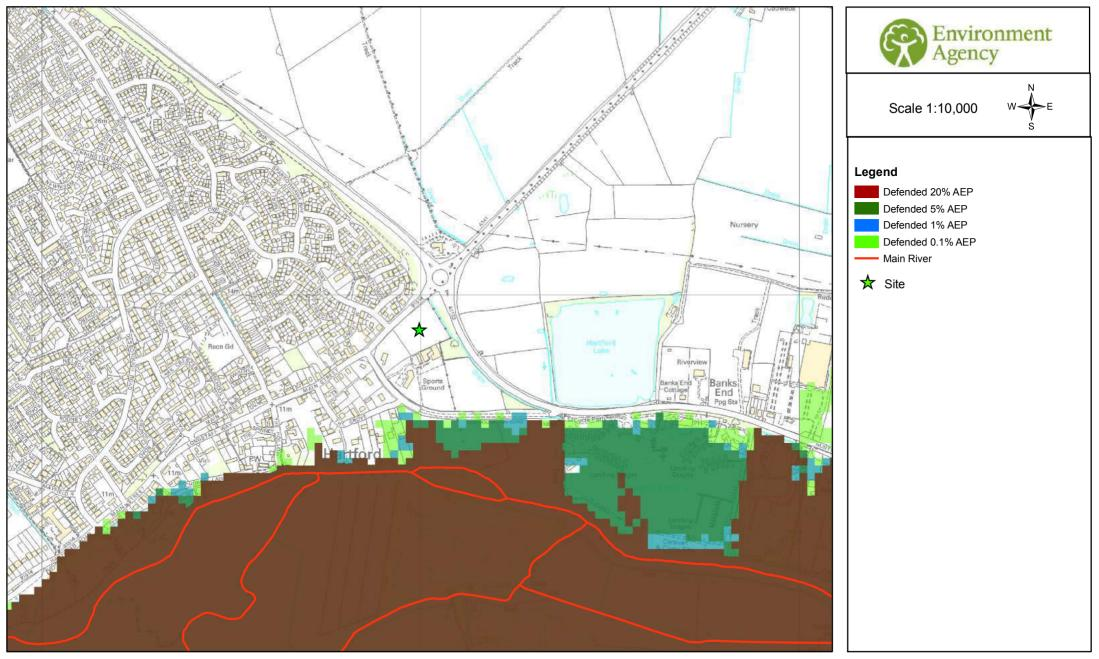


Defended Climate Change Model Flood Outlines centred on Land at Main Street, Hartford, PE29 1XU NGR TL 25997 72909. Ref 73180 Created on 08 February 2018.



© Environment Agency copyright and / or database rights 2018. All rights reserved. © Grown Gopyright and database right. All rights reserved. Environment Agency, 100026380, 2018. Contact Us: National Customer Contact Centre, PO Box 544, Rotherham, S60 1BY. Tel: 03708 506 506 (Mon-Fri 8-6). Email: enquiries@environment-agency.gov.uk

Defended Model Flood Outlines centred on Land at Main Street, Hartford, PE29 1XU. NGR TL 25997 72909. Ref 73180 Created on 08 February 2018.



© Environment Agency copyright and / or database rights 2018. All rights reserved. © Grown Gopyright and database right. All rights reserved. Environment Agency, 100026380, 2018. Contact Us: National Customer Contact Centre, PO Box 544, Rotherham, S60 1BY. Tel: 03708 506 506 (Mon-Fri 8-6). Email: enquiries@environment-agency.gov.uk

Flood risk assessments: Climate change allowances

Application of the allowances and local considerations

East Anglia; Essex, Norfolk, Suffolk, Cambridgeshire and Bedfordshire

1) The climate change allowances

The National Planning Practice Guidance refers planners, developers and advisors to the Environment Agency guidance on considering climate change in Flood Risk Assessments (FRAs). This guidance was updated in February 2016 and is available on Gov.uk. The guidance can be used for planning applications, local plans, neighbourhood plans and other projects. It provides climate change allowances for peak river flow, peak rainfall, sea level rise, wind speed and wave height. The guidance provides a range of allowances to assess fluvial flooding, rather than a single national allowance. It advises on what allowances to use for assessment based on vulnerability classification. flood zone and development lifetime.

2) Assessment of climate change impacts on fluvial flooding

Table A below indicates the level of technical assessment of climate change impacts on fluvial flooding appropriate for new developments depending on their scale and location. This should be used as a guide only. Ultimately, the agreed approach should be based on expert local knowledge of flood risk conditions, local sensitivities and other influences. For these reasons we recommend that applicants and / or their consultants should contact the Environment Agency at the preplanning application stage to confirm the assessment approach, on a case by case basis. Table A defines three possible approaches to account for flood risk impacts due to climate change, in new development proposals:

- Basic: Developer can add an allowance to the 'design flood' (i.e. 1% annual probability) peak levels to account for potential climate change impacts. The allowance should be derived and agreed locally by Environment Agency teams.
- Intermediate: Developer can use existing modelled flood and flow data to construct a stagedischarge rating curve, which can be used to interpolate a flood level based on the required peak flow allowance to apply to the 'design flood' flow.
- Detailed: Perform detailed hydraulic modelling, through either re-running Environment Agency hydraulic models (if available) or construction of a new model by the developer.

VULNERABILITY	FLOOD	DEVELOPMENT TYPE					
CLASSIFICATION	ZONE	MINOR	SMALL-MAJOR	LARGE-MAJOR			
FOOFNITIAL	Zone 2	Detailed					
ESSENTIAL INFRASTRUCTURE	Zone 3a	Detailed					
INTRASTRUCTURE	Zone 3b	Detailed					
	Zone 2	Intermediate/ Basic	Intermediate/ Basic	Detailed			
HIGHLY VULNERABLE	Zone 3a	Not appropriate development					
	Zone 3b	Not appropriate development					
MORE	Zone 2	Basic	Basic	Intermediate/ Basic			
	Zone 3a	Intermediate/ Basic	Detailed				
VULNERABLE	Zone 3b	Not appropriate developn	nent				
1 500	Zone 2	Basic	Basic	Intermediate/ Basic			
LESS VULNERABLE	Zone 3a	Basic	Basic	Detailed			
VOLNERABLE	Zone 3b	Not appropriate development					
WATER	Zone 2	None					
WATER	Zone 3a	Intermediate/ Basic					
COMPATIBLE	Zone 3b	Detailed					
		priate development', this is proposed					

Table A – Indicative guide to assessment approach

detailed modelling approach to be used.

NOTES:

- Minor: 1-9 dwellings/ less than 0.5 ha | Office / light industrial under 1 ha | General industrial under 1 ha | Retail under 1 ha | Gypsy/traveller site between 0 and 9 pitches
- Small-Major: 10 to 30 dwellings | Office / light industrial 1ha to 5ha | General industrial 1ha to 5ha | Retail over 1ha to 5ha | Gypsy/traveller site over 10 to 30 pitches
- Large-Major: 30+ dwellings | Office / light industrial 5ha+ | General industrial 5ha+ | Retail 5ha+ | Gypsy/traveller site over 30+ pitches | any other development that creates a non residential building or development over 1000 sq m.

The assessment approach should be agreed with the Environment Agency as part of preplanning application discussions to avoid abortive work.

3) Specific local considerations

Where the Environment Agency and the applicant and / or their consultant has agreed that a 'basic' level of assessment is appropriate the figures in Table B below can be used as a precautionary allowance for potential climate change impacts on peak 'design' (i.e. 1% annual probability) fluvial flood level rather than undertaking detailed modelling.

Table B – Local precautionary allowances for potential climate change impacts

Essex, Norfolk and Suffolk

Hydraulic Model (Watercourse)	Central	Higher Central	Upper		
Blackwater & Brain - Blackwater between TL7520925623 and TL7820324314 Brain between TL7373323312 and TL7683821321	500mm	600mm	900mm		
Chelmer - between TL6872107082 and TL7161609422 and TL7436306592	350mm	450mm	750mm		
Colne (Model Extent)	450mm	600mm	950mm		
Gipping – Downstream of Needham Market	400mm	500mm	850mm		
Gipping – Needham Market and upstream including Somersham W/C	200mm	250mm	400mm		
Norwich Downstream of TG2332009072	450mm	600mm	950mm		
Norwich Upstream of TG2332009072	600mm	800mm	1200mm		
Wensum (Model Extent)	400mm	500mm	800mm		
Yare (Model Extent)	200mm	250mm	450mm		
Broads (2008 Model Extent)	Please use the current 1 in 1000 (0.1%) annual				
Bure and Ant (2012 Model Extent)	probability including climate change allowance				
Other main rivers, tributaries and ordinary watercourses	For other main rivers, tributaries and watercourses that are not stated a allowances have not been calculat instance you can either: • If flow data is available you data from us and can cond				

Cambridgeshire and Bedfordshire

Watercourse / Model	Central	Higher Central	Upper End
Alconbury Brook	600mm	700mm	900mm
River Kym			
Lower Ouse (Model	700mm	800mm	1100mm
Extent)			
Mid Ouse (Cold	700mm	800mm	1100mm
Brayfield to Bromham –			
between			
SP9156852223 and			
TL0132950919)			
Mid Ouse (East of	700mm	850mm	1200mm
Bedford to Roxton –			
between			
TL0791848903 and			
TL1618854543)			
River Hiz and River	400mm	450mm	550mm
Purwell			
River Ivel	500mm	600mm	750mm
Pix Brook	450mm	500mm	600mm
Potton Brook	500mm	600mm	700mm
River Cam and	600mm	700mm	950mm
tributaries (excluding			
the Cam Lodes and the			
Slade System)			
Great Barford (ordinary	500mm	550mm	650mm
watercourses)			
Bromham (ordinary	550mm	650mm	850mm
watercourse)			

NOTES:

Urban areas excluded from the 'basic' approach: St Ives, Holywell, Godmanchester, Swavesey, Over, Bedford, Newport Pagnell, Buckingham and Leighton Buzzard. More detailed assessment of climate change allowances will need to be undertaken in these locations.

Use of these allowances will only be accepted after discussion with the Environment Agency.

4) Fluvial food risk mitigation

For planning consultations where we are a statutory consultee and our <u>Flood risk standing</u> advice does not apply we use the following benchmarks to inform flood risk mitigation for different vulnerability classifications. <u>These are a guide only</u>. We strongly recommend you contact us at the pre-planning application stage to confirm this on a case by case basis. For planning consultations where we are not a statutory consultee or our <u>Flood risk Standing advice</u> applies we recommend local planning authorities and developers use these benchmarks but we do not expect to be consulted.

- For development classed as 'Essential Infrastructure' our benchmark for flood risk mitigation is for it to be designed to the 'upper end' climate change allowance for the epoch that most closely represents the lifetime of the development, including decommissioning.
- For highly vulnerable or more vulnerable developments in flood zone 2, the 'central' climate change allowance is our minimum benchmark for flood risk mitigation, and in flood zone 3 the 'higher central' climate change allowance is our minimum benchmark for flood risk mitigation. In sensitive locations it may be necessary to use the higher central (in flood zone 2) and the upper end allowance (in flood zone 3).
- For water compatible or less vulnerable development (e.g. commercial), the 'central' climate change allowance for the epoch that most closely represents the lifetime of the development is our minimum benchmark for flood risk mitigation. In sensitive locations it may be necessary to use the higher central (particularly in flood zone 3) to inform built in resilience.

For a visual representation of the above, please see Tables 1 and 2 overleaf.

5) Development in Tidal Areas

There is no change to the way we respond to sites affected solely by tidal flood risk as the sea level allowances are unchanged.

6) Our Service

Non-chargeable service

We will give a free opinion on:

- What climate change allowance to apply to a particular development type
- Which technical approach is suitable in the FRA

Chargeable service:

• Review of climate change impacts using intermediate and detailed technical approaches (i.e. modelling review)

• Assessment and review of proposals for managed adaptation.

Table 1 p baseline)				
River basin district	Allowance category	Total potential change anticipated for '2020s' (2015 to 39)	Total potential change anticipated for '2050s' (2040 to 2069)	Total potential change anticipated for '2080s' (2070 to 2115)
Anglian	Upper end	25%	35%	65%
	Higher central	15%	20%	35%
	Central	10%	15%	25%
Thames	Upper end	25%	35%	70%
	Higher central	15%	25%	35%
	Central	10%	15%	25%

Table 2: Using	poak river flow	allowances fr	or flood rick a	ecocomonte
I able Z. Usiliu	Dear nvei now	anowances n		issessilleills

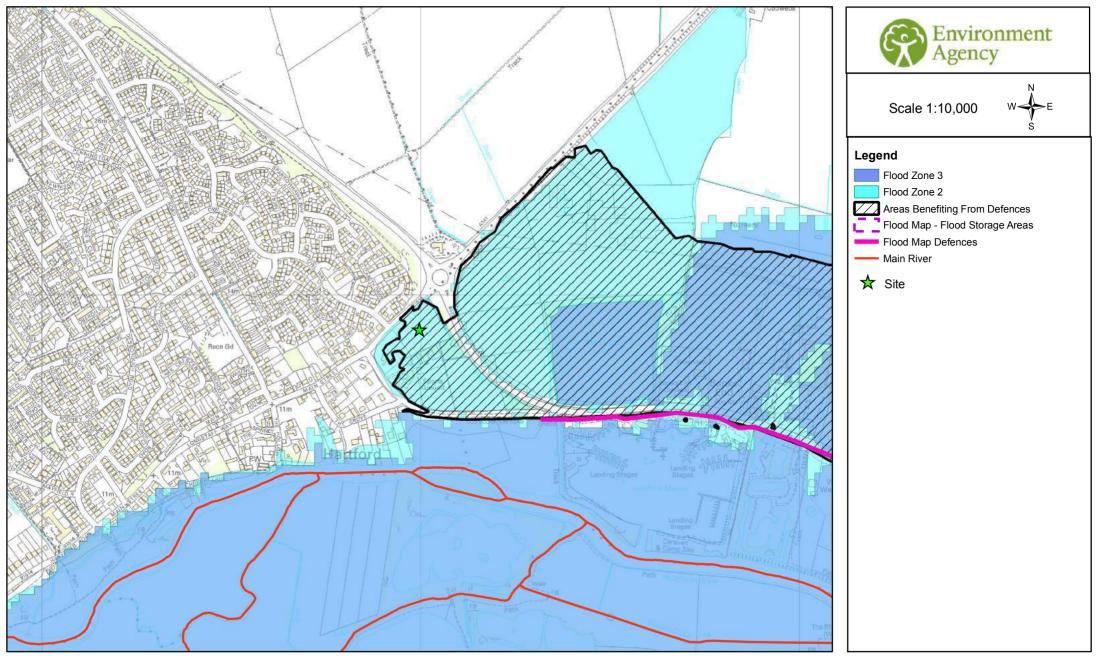
Flood Zone	Essential Infrastructure				Water Compatible				
2	higher central and upper end allowances	higher central and upper end allowances	central and higher central allowances	central allowance	none of the allowances				
3a	upper end allowance	x	higher central and upper end	central and higher central	central allowance				
3b	upper end allowance	X	X	X	central allowance				

X – Development should not be permitted

If (exceptionally) development is considered appropriate when not in accordance with flood zone vulnerability categories, then it would be appropriate to use the upper end allowance.

There may be circumstances where local evidence supports the use of other data or allowances. Where you think this is the case we may want to check this data and how you propose to use it.

Flood Map for Planning (Rivers and Sea) centred on Land at Main Street, Hartford, PE29 1XU. NGR TL 25997 72909. Ref 73180 Created on 08 February 2018.



© Environment Agency copyright and / or database rights 2018. All rights reserved. © Grown Gopyright and database right. All rights reserved. Environment Agency, 100026380, 2018. Contact Us: National Customer Contact Centre, PO Box 544, Rotherham, S60 1BY. Tel: 03708 506 506 (Mon-Fri 8-6). Email: enquiries@environment-agency.gov.uk

Use of Environment Agency Information for Flood Risk Assessments

Important

The Environment Agency are keen to work with partners to enable development which is resilient to flooding for its lifetime and provides wider benefits to communities. If you have requested this information to help inform a development proposal, then we recommend engaging with us as early as possible by using the pre-application form available from our website:

https://www.gov.uk/government/publications/pre-planning-application-enquiry-form-preliminary-opinion

We recognise the value of early engagement in development planning decisions. This allows complex issues to be discussed, innovative solutions to be developed that both enables new development and protects existing communities. Such engagement can often avoid delays in the planning process following planning application submission, by reaching agreements upfront. We offer a charged pre-application advice service for applicants who wish to discuss a development proposal.

We can also provide a preliminary opinion for free which will identify environmental constraints related to our responsibilities including flooding, waste, land contamination, water quality, biodiversity, navigation, pollution, water resources, foul drainage or Environmental Impact Assessment.

In preparing your planning application submission, you should refer to the Environment Agency's Flood Risk Standing Advice and the Planning Practice Guidance for information about what flood risk assessment is needed for new development in the different Flood Zones. This information can be accessed via:

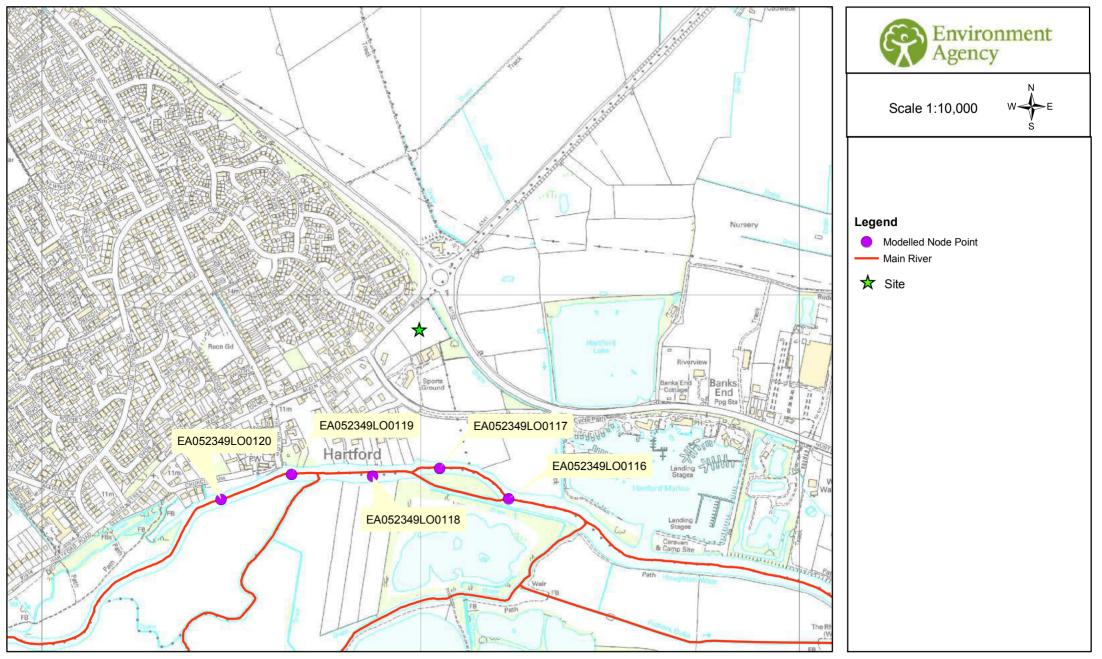
https://www.gov.uk/flood-risk-assessment-standing-advice http://planningguidance.planningportal.gov.uk/

You should also consult the Strategic Flood Risk Assessment or other relevant materials produced by your local planning authority.

You should note that:

- 1. Information supplied by the Environment Agency may be used to assist in producing a Flood Risk Assessment (FRA) where one is required, but does not constitute such an assessment on its own.
- 2. This information covers flood risk from main rivers and the sea, and you will need to consider other potential sources of flooding, such as groundwater or surface water runoff. Information produced by the local planning authority referred to above may assist here.
- 3. Where a planning application requires an FRA and this is not submitted or is deficient, the Environment Agency may raise an objection.

Modelled Node Point Locations centred on Land at Main Street, Hartford, PE29 1XU NGR TL 25997 72909. Ref 73180 Created on 08 February 2018.



© Environment Agency copyright and / or database rights 2018. All rights reserved. © Grown Gopyright and database right. All rights reserved. Environment Agency, 100026380, 2018. Contact Us: National Customer Contact Centre, PO Box 544, Rotherham, S60 TBY. Tel: 03708 506 (Mon-Fri 8-6). Email: enquiries@environment-agency.gov.uk



Our Reference	Enquirer	Site	Grid Reference
73180	Emily Fell	Land at Main Street, Hartford, PE29 1XU	TL2599772909

Model Information

The following table shows a summary of all the model information relevant to the area of interest.

Model Code	Model Name	Release Date
EA052349	Lower Ouse	01/04/2016

Level Information

The following table shows modelled level information from the above models.

Node	Model	Easting	Northing	20% AEP	10% AEP	5% AEP	4% AEP	2% AEP	1.33% AEP	1% AEP	0.5% AEP	0.1% AEP
EA052349LO0116	EA052349_003	526233	272462	8.71	8.8	8.857	8.88	8.97	8.99	9.02	9.1	9.34
EA052349LO0117	EA052349_003	526051	272542	8.78	8.86	8.913	8.93	9.01	9.04	9.06	9.14	9.37
EA052349LO0118	EA052349_003	525873	272522	8.87	8.94	8.996	9.01	9.09	9.11	9.13	9.2	9.42
EA052349LO0119	EA052349_003	525659	272526	8.91	8.98	9.029	9.05	9.12	9.14	9.16	9.23	9.45
EA052349LO0120	EA052349_003	525474	272460	8.94	9.01	9.061	9.08	9.15	9.17	9.19	9.26	9.48

Levels Climate Change subform

The following table shows modelled level information from the above models.

Node	Model	Easting	Northing	1%(20%cc) AEP
EA052349LO0116	EA052349_003	526233	272462	9.13
EA052349LO0117	EA052349_003	526051	272542	9.17
EA052349LO0118	EA052349_003	525873	272522	9.23
EA052349LO0119	EA052349_003	525659	272526	9.26
EA052349LO0120	EA052349_003	525474	272460	9.28

Flow Information

The following table shows modelled flow information from the above models.

Node	Model	Easting	Northing	20% AEP	10% AEP	5% AEP	4% AEP	2% AEP	1.33% AEP	1% AEP	0.5% AEP	0.1% AEP
EA052349LO0116	EA052349_003	526233	272462	107.1	108.55	109.855	108.79	108.99	109.01	109.03	110.05	113.12
EA052349LO0117	EA052349_003	526051	272542	95.61	97.4	98.855	99.12	99.26	99.31	99.56	100.25	103.84
EA052349LO0118	EA052349_003	525873	272522	90.94	91.75	92.663	93.05	94.7	95.4	95.65	99.43	109.22
EA052349LO0119	EA052349_003	525659	272526	97.2	97.35	97.63	97.64	97.48	97.52	97.64	98.38	106.05
EA052349LO0120	EA052349_003	525474	272460	101.89	101.9	101.91	101.91	101.23	101.19	100.95	101.13	109.2

Flows Climate Change subform

The following table shows modelled flow information from the above models.

Node	Model	Easting	Northing	1%(20%cc) AEP
EA052349LO0116	EA052349_003	526233	272462	109.31
EA052349LO0117	EA052349_003	526051	272542	100.02
EA052349LO0118	EA052349_003	525873	272522	100.12
EA052349LO0119	EA052349_003	525659	272526	98.24
EA052349LO0120	EA052349_003	525474	272460	101.33

Historic Flooding Information

Code	Event	Start	Source	Cause
EA052199804	Easter 1998	08/04/1998	Main River	Channel Capacity Exceeded (no raised defences)
EA052194703	March 1947	13/03/1947	Main River	Channel Capacity Exceeded (no raised defences)

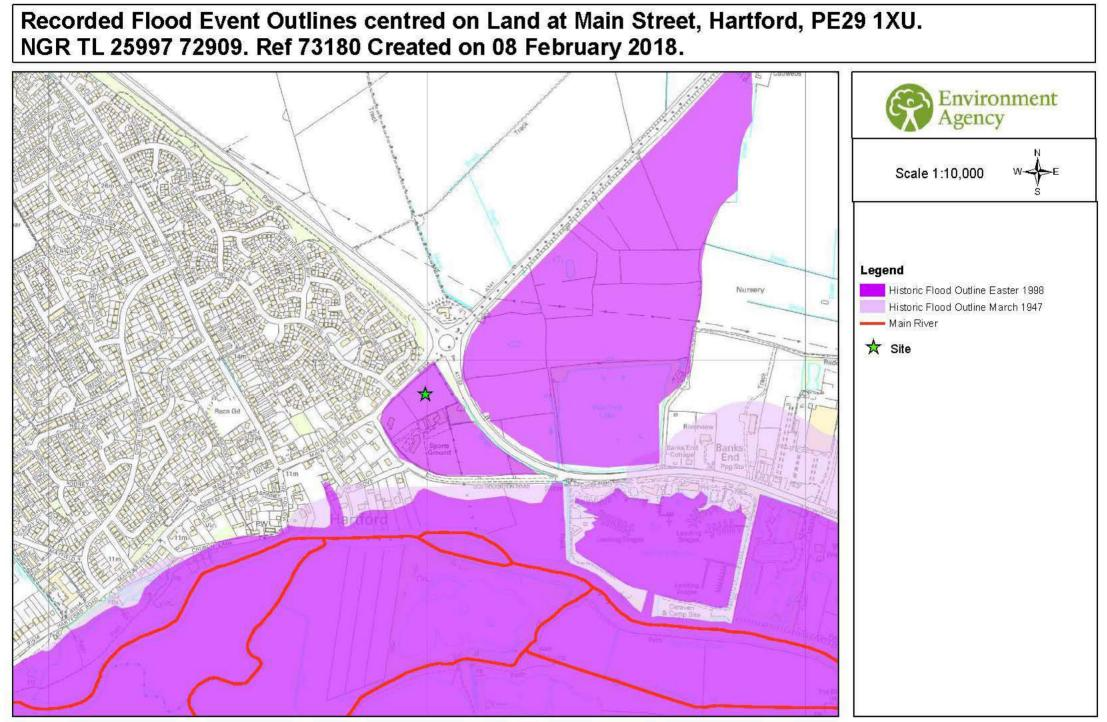
Informatives

Limited Modelled Extents Provided - We have only provided a limited number of modelled flood extents for clarity. If you require further AEP extents we will be happy to provide them.

Historic Flooding - The historic flood map is an indicative outline of areas which have flooded. Not all properties within this area will have flooded.

AEP - Annual Exceedance Probability - The probability of a given event to occur in any one year. Please note that this is not a return period.

Climate Change Allowances - Please note that the 1%+CC AEP flood level in the above table will be based on the 1% annual probability flood event including an additional 20% increase in peak flows to account for climate change impacts. We have released new guidance on climate change allowances for the purpose of flood risk assessments, which is available on our website at https://www.gov.uk/guidance/flood-risk-assessments-climate-change-allowances. You may need to undertake further assessment / modelling of future flood risk using different climate change allowances to ensure your assessment of future flood risk is based on the best available evidence.



© Environment Agency copyright and / or database rights 2018. All rights reserved. © Grown Copyright and database right. All rights reserved. Environment Agency, 100026380, 2018. Contact Us: National Customer Contact Centre, PO Box 544, Rotherham, S60 1BY. Tel: 03708 506 506 (Mon-Fri 8-6). Email: enquiries@environment-agency.gov.uk

Dear Emily,

Thank you for your enquiry of 17th January 2018 regarding Land at Main Street, Hartford, PE29 1XU (Product 4 request).

We are liaising with our technical teams to gather the information/data you have requested. Your enquiry has been allocated the reference number 73180.

We will aim to send you our response as soon as possible, but by no later than 14th February 2018, which is in accordance with the Freedom of Information Act (2000) and the Environment Information Regulations (2004).

In the meantime if we can be of further assistance, please contact us quoting the above reference number.

Kind regards,

Ethan Cross.

Customers & Engagement Officer, Customers & Engagement Team, East Anglia Area Environment Agency | Bromholme Lane, Brampton, Huntingdon, Cambridgeshire, PE28 4NE Environment Agency | Iceni House, Cobham Road, Ipswich IP3 9JD

Email team: <u>Enquiries_EastAnglia@enviornment-agency.gov.uk</u> Team Number: 020 3025 5472

Working days: Monday-Friday (part time) National Duty Communications Officer (24/7) | 0800 023 2522 National Duty Communications Manager | 0800 028 2411



Creating a better place for people and wildlife

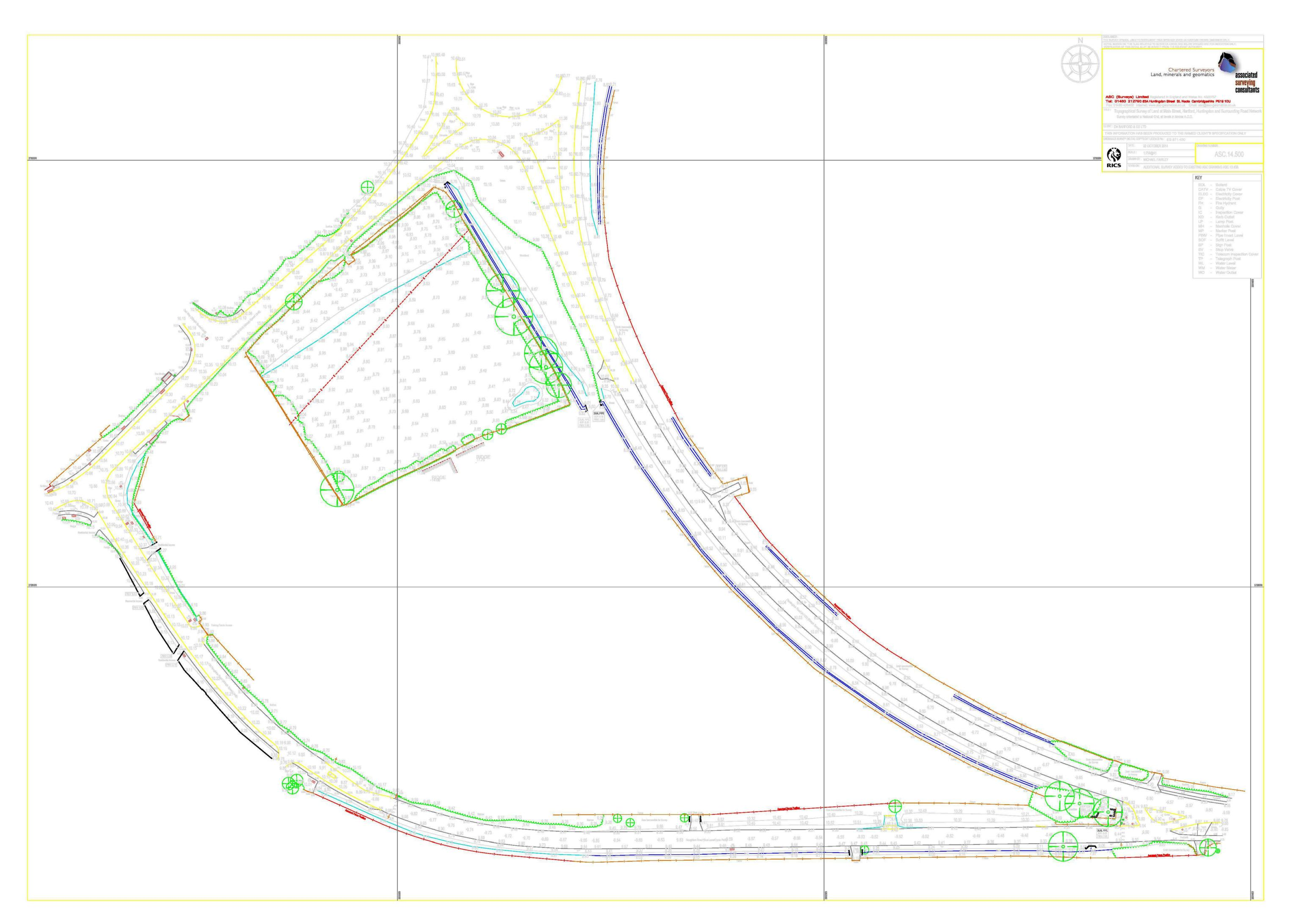




Information in this message may be confidential and may be legally privileged. If you have received this message by mistake, please notify the sender immediately, delete it and do not copy it to anyone else.

We have checked this email and its attachments for viruses. But you should still check any attachment before opening it. We may have to make this message and any reply to it public if asked to under the Freedom of Information Act, Data Protection Act or for litigation. Email messages and attachments sent to or from any Environment Agency address may also be accessed by someone other than the sender or recipient, for business purposes. Click <u>here</u> to report this email as spam

TOPOGRAPHIC SURVEY OF THE SITE AND SURROUNDING ROAD NETWORK



INDICATIVE SITE LAYOUT

1506 – FRA & DS Aug 2018



INDICATIVE DRIANAGE LAYOUT



MICRO DRAINAGE CALCULATIONS: INFILTRATION DISCHARGE

MTC Engineering	Ltd						Page 1
24 High Street		M	MAIN STR	EET, HAR	FORD		
Whittlesford		I	INFILTRA	TION - PI	RIVATE A	AREAS	4
CB22 4LT				YEAR PL			C
Date 20/08/2018	11.00			by M.J.I			MICLO
File 1506 - INF			-	-			Drainac
	ILIRATION.SIC		Checked	-	017 1 0		
Micro Drainage		5	Source C	ontrol 2	JI/.I.2		
Sum	<u>mary of Resul</u>	ts foi	<u>r 100 y</u> e	ar Retur	n Perio	d (+40%)	
	Hali	f Drair	n Time :	321 minute	s.		
	Storm	Max	Max	Max	Max	Status	
	Event	Level	Depth In	filtration	n Volume		
		(m)	(m)	(1/s)	(m³)		
	15 min Summer	8 153	0 153	5 3	3 97.6	ОК	
	30 min Summer				3 126.6		
	60 min Summer						
	120 min Summer			5.3	3 152.0 3 170.5	ОК	
	180 min Summer			5.3	3 175.3	ОК	
	240 min Summer	8.273	0.273	5.3	3 174.4	ОК	
	360 min Summer	8.264	0.264	5.3	3 168.4	ОК	
	480 min Summer	8.254	0.254	5.3	3 168.4 3 162.4	ΟK	
	600 min Summer	8.244	0.244	5.3	3 156.1	ОК	
	720 min Summer	8.234	0.234		3 149.5 3 136.5		
	960 min Summer	8.214	0.214	5.3	3 136.5	O K	
	1440 min Summer	8.175	0.175	5.3	3 112.1	0 K	
	2160 min Summer			5.3	8 81.7	O K	
	2880 min Summer			5.3	3 58.7	ОК	
	4320 min Summer				3 33.3		
	5760 min Summer				1 26.6		
	7200 min Summer			3.8	22.5 3 19.5	O K	
	8640 min Summer			3.3	3 19.5	OK	
1	0080 min Summer						
	15 min Winter	8.1/4	0.174	5.3	3 111.0	U K	
	Stor	m	Rain	Flooded T	'ime-Peak		
	Even			Volume	(mins)		
				(m³)			
	15 min	Summer	143.954	0.0	18		
	30 min				33		
	60 min			0.0	62		
			33.583	0.0	122		
	180 min				180		
	240 min				240		
	360 min	Summer	13.924	0.0	292		
	480 min	Summer	11.018	0.0	354		
	600 min	Summer	9.182	0.0	418		
	720 min	Summer		0.0	486		
	960 min	Summer	6.245	0.0	618		
	1440 min	Summer	4.471	0.0	882		
	2160 min	Summer	3.197	0.0	1256		
	2880 min	Summer	2.518	0.0	1612		
	4320 min	Summer	1.796	0.0	2248		
		Summer	1.413	0.0	2944		
	5760 min				2672		
	7200 min			0.0	3672		
	7200 min 8640 min	Summer	1.006	0.0	4408		
	7200 min 8640 min 10080 min	Summer Summer	1.006				

MTC Engineering Ltd	l						Page 2
24 High Street		M	AIN STR	REET, HAR	TFORD		
Whittlesford				ATION - P		AREAS	4
CB22 4LT) YEAR PL			1 mm
	0.0					C.C	Micro
Date 20/08/2018 11:			-	d by M.J.	В		Drainage
File 1506 - INFILTE	ATION.srcx		hecked				brainage
Micro Drainage		S	ource (Control 2	017.1.2		
<u>Summary</u>	of Result	s for	<u>100 y</u> e	ear Retur	n Perio	d (+40%)	
	Storm	Max	Max	Max	Max	Status	
	Event		-	nfiltratio			
		(m)	(m)	(1/s)	(m³)		
30	min Winter	8.225	0.225	5.	3 143.6	ОК	
	min Winter			5.	3 143.6 3 172.8	ОК	
120	min Winter	8.305	0.305	5.	3 194.9	O K	
	min Winter				3 201.8		
	min Winter				3 202.4	O K	
	min Winter			5.			
	min Winter min Winter			5. 5.			
	min Winter min Winter			5.		ОК	
	min Winter			5.			
	min Winter			5.			
2160	min Winter	8.108	0.108	5.	3 68.9	ΟK	
	min Winter			5.	3 39.2	O K	
	min Winter				2 25.3		
	min Winter			3.	3 20.1 8 16.6	ОК	
	min Winter min Winter				4 14.2		
	min Winter			2.			
	6 h a sum		D ain	51			
	Storm Event			Flooded 7 Volume	(mins)		
	Lvent	•	((m ³)	(1115)		
			92.629 56.713	0.0			
	60 min 1 120 min 1				62 120		
	180 min 1				120		
	240 min 1				232		
	360 min 1	Winter	13.924	0.0	338		
	480 min 1				380		
	600 min 1				454		
	720 min 1				530		
	960 min 1 1440 min 1				676 952		
	2160 min N				1320		
	2880 min 1				1612		
	4320 min 1				2248		
	5760 min 1				2992		
	7200 min 1				3712		
	8640 min 1				4408		
	10080 min 1	winter	U.884	0.0	5128		
			017	Solution			

MTC Engineering Ltd		Page 3
24 High Street	MAIN STREET, HARTFORD	
Whittlesford	INFILTRATION - PRIVATE AREAS	Y
CB22 4LT	1 IN 100 YEAR PLUS 40% C.C	Micro
Date 20/08/2018 11:00	Designed by M.J.B	
File 1506 - INFILTRATION.srcx	Checked by	Diamaye
Micro Drainage	Source Control 2017.1.2	

<u>Rainfall Details</u>

Rainfall Model	FSR	Winter Storms Yes
Return Period (years)	100	Cv (Summer) 0.750
Region	England and Wales	Cv (Winter) 0.840
M5-60 (mm)	20.000	Shortest Storm (mins) 15
Ratio R	0.450	Longest Storm (mins) 10080
Summer Storms	Yes	Climate Change % +40

<u>Time Area Diagram</u>

Total Area (ha) 0.415

Time	(mins)	Area
From:	To:	(ha)

0 4 0.415

MTC Engineering Ltd		Page 4
24 High Street	MAIN STREET, HARTFORD	
Whittlesford	INFILTRATION - PRIVATE AREAS	Y
CB22 4LT	1 IN 100 YEAR PLUS 40% C.C	Micro
Date 20/08/2018 11:00	Designed by M.J.B	
File 1506 - INFILTRATION.srcx	Checked by	Diamaye
Micro Drainage	Source Control 2017.1.2	

<u>Model Details</u>

Storage is Online Cover Level (m) 9.000

Porous Car Park Structure

Infiltration Coefficient Base (m/hr)	0.01800	Width (m)	5.0
Membrane Percolation (mm/hr)	1000	Length (m)	426.0
Max Percolation (l/s)	591.7	Slope (1:X)	0.0
Safety Factor	2.0	Depression Storage (mm)	5
Porosity	0.30	Evaporation (mm/day)	3
Invert Level (m)	8.000	Cap Volume Depth (m)	0.320

MTC Engineering Ltd				Page 1	
24 High Street	MATN R	OAD. HARTI	FORD	1090 1	
-		MAIN ROAD, HARTFORD			
Whittlesford		INFILTRATION CALCS-ADOPT ROAD			
CB22 4LT			LUS 40% C.C	Mirm	
Date 20/08/2018 10:58	Design	ed by M.J	.B	Desinado	
File 1506 - Infiltration - A	. Checke	d by		Drainage	
Micro Drainage	Source	Control 2	2017.1.2		
Summary of Results	for 100	year Retu	rn Period (+40%)	
		-			
Half I	Drain Time	: 745 minut	es.		
Storm Ma		Max	Max Sta	tus	
	-	nfiltration			
(m	.) (m)	(1/s)	(m³)		
15 min Summer 8.2	84 0.284	0.5	26.1 Flood	Risk	
30 min Summer 8.3	38 0.338	0.6			
60 min Summer 8.3	85 0.385	0.6	40.2 Flood	Risk	
120 min Summer 8.4		0.7			
180 min Summer 8.4		0.7			
240 min Summer 8.4			50.4 Flood		
360 min Summer 8.4		0.7			
480 min Summer 8.4 600 min Summer 8.4		0.7			
720 min Summer 8.4		0.7			
960 min Summer 8.4		0.7			
1440 min Summer 8.4		0.7			
2160 min Summer 8.4	06 0.406	0.7	43.6 Flood	Risk	
2880 min Summer 8.3	85 0.385	0.6	40.3 Flood	Risk	
4320 min Summer 8.3	48 0.348	0.6	34.7 Flood	Risk	
5760 min Summer 8.3		0.5			
7200 min Summer 8.2		0.5			
8640 min Summer 8.2			23.6 Flood		
10080 min Summer 8.2 15 min Winter 8.3		0.4	21.0 Flood 29.3 Flood		
10			2010 12004		
Storm	Rai	n Flooded	Time-Peak		
Event	(mm/h	r) Volume	(mins)		
		(m³)			
15 min Su	ummer 143.9	54 0.0	19		
30 min Su			34		
60 min Su	ummer 56.7	13 0.0	64		
120 min Su		83 0.0	122		
180 min Su			182		
240 min Su			242		
360 min Su 400 min Su			360		
480 min Su 600 min Su			478		
600 min Su 720 min Su			522 584		
960 min Su			706		
1440 min Su			980		
2160 min Su			1388		
2880 min Su			1792		
4320 min Su	ummer 1.7	96 0.0	2596		
5760 min Su	ummer 1.4	13 0.0	3392		
7200 min Su			4112		
8640 min Su			4848		
10080 min Su			5640		
	inter 143.9		19		
©198	82-2017 X	P Solutior	IS		

	Ltd						Page 2
MTC Engineering 24 High Street		·	MAIN ROA	D. HARTI	TORD		
2			MAIN ROAD, HARTFORD				2
Whittlesford			INFILTRATION CALCS-ADOPT ROAD				Ty .
CB22 4LT			1 IN 100			s C.C	Micro
Date 20/08/2018	10:58		Designed	by M.J.	.В		Dcaipage
File 1506 - Infiltration - A			Checked	by			Diamay
Micro Drainage			Source C	ontrol 2	2017.1.	.2	
		1	100				
Summa	ary of Resu	<u>ilts fo</u>	<u>or 100 ye</u>	<u>ar Retu</u>	rn Per:	<u>lod (+40%)</u>	
	Storm	Max	Max	Max	Max	Status	
	Event		Depth Infi				
		(m)	(m)	(l/s)	(m³)		
3	0 min Winter	8.366 (0.366	0.6	37.4	Flood Risk	
	0 min Winter			0.7		Flood Risk	
	0 min Winter			0.7		Flood Risk	
	0 min Winter			0.8		Flood Risk	
	0 min Winter			0.8		Flood Risk	
	0 min Winter			0.8		Flood Risk	
	0 min Winter			0.8		Flood Risk	
	0 min Winter 0 min Winter			0.8		Flood Risk Flood Risk	
	0 min Winter			0.8		Flood Risk	
	0 min Winter 0 min Winter			0.8		Flood Risk Flood Risk	
	0 min Winter			0.8		Flood Risk	
	0 min Winter 0 min Winter			0.7		Flood Risk Flood Risk	
	0 min Winter			0.7		Flood Risk	
	0 min Winter			0.6		Flood Risk	
	0 min Winter 0 min Winter			0.5 0.5		Flood Risk Flood Risk	
				0.5			
	0 min Winter 0 min Winter			0.4		Flood Risk Flood Risk	
	Sto	orm	Rain	Flooded	Time-Pe	ak	
		orm ent		Flooded Volume	Time-Pe (mins)		
	Eve	ent		Volume	(mins)		
	Ev 30 mi	ent	(mm/hr) r 92.629	Volume (m³) 0.0	(mins)		
	Ev 30 mi 60 mi	ent n Winte n Winte	(mm/hr) r 92.629	Volume (m ³) 0.0 0.0	(mins)	33	
	Ev 30 mi 60 mi 120 mi	n Winte n Winte n Winte	(mm/hr) r 92.629 r 56.713	Volume (m ³) 0.0 0.0 0.0	(mins) 1	33 62	
	30 mi 60 mi 120 mi 180 mi	n Winte n Winte n Winte n Winte	(mm/hr) r 92.629 r 56.713 r 33.583	Volume (m ³) 0.0 0.0 0.0 0.0	(mins) 1 1	33 62 20	
	30 mi 60 mi 120 mi 180 mi 240 mi 360 mi	n Winte n Winte n Winte n Winte n Winte n Winte	(mm/hr) r 92.629 r 56.713 r 33.583 r 24.424 r 19.389 r 13.924	Volume (m ³) 0.0 0.0 0.0 0.0 0.0	(mins) 1 2	33 62 20 80	
	30 mi 60 mi 120 mi 180 mi 240 mi 360 mi	n Winte n Winte n Winte n Winte n Winte	(mm/hr) r 92.629 r 56.713 r 33.583 r 24.424 r 19.389 r 13.924	Volume (m ³) 0.0 0.0 0.0 0.0 0.0 0.0	(mins) 1 2 3	33 62 20 80 36	
	30 mi 60 mi 120 mi 180 mi 240 mi 360 mi 480 mi	n Winte n Winte n Winte n Winte n Winte n Winte	(mm/hr) r 92.629 r 56.713 r 33.583 r 24.424 r 19.389 r 13.924 r 11.018	Volume (m ³) 0.0 0.0 0.0 0.0 0.0 0.0 0.0	(mins) 1 2 3 4	33 62 20 80 36 50	
	30 mi 60 mi 120 mi 180 mi 240 mi 360 mi 600 mi	n Winte n Winte n Winte n Winte n Winte n Winte n Winte n Winte	(mm/hr) r 92.629 r 56.713 r 33.583 r 24.424 r 19.389 r 13.924 r 11.018 r 9.182	Volume (m ³) 0.0 0.0 0.0 0.0 0.0 0.0 0.0 0.0	(mins) 1 2 3 4 5	33 62 20 80 36 50 62	
	30 mi 60 mi 120 mi 180 mi 240 mi 360 mi 480 mi 600 mi 720 mi	n Winte n Winte n Winte n Winte n Winte n Winte n Winte n Winte	(mm/hr) r 92.629 r 56.713 r 33.583 r 24.424 r 19.389 r 13.924 r 11.018 r 9.182 r 7.908	Volume (m ³) 0.0 0.0 0.0 0.0 0.0 0.0 0.0 0.0 0.0	(mins) 1 2 3 4 5 6	33 62 20 80 36 50 62 66	
	30 mi 60 mi 120 mi 180 mi 240 mi 360 mi 480 mi 600 mi 720 mi 960 mi	n Winte n Winte n Winte n Winte n Winte n Winte n Winte n Winte n Winte	(mm/hr) r 92.629 r 56.713 r 33.583 r 24.424 r 19.389 r 13.924 r 11.018 r 9.182 r 7.908 r 6.245	Volume (m ³) 0.0 0.0 0.0 0.0 0.0 0.0 0.0 0.0 0.0	(mins) 1 2 3 4 5 6	33 62 20 80 36 50 62 66 58 44	
	240 mi 360 mi 120 mi 180 mi 240 mi 360 mi 480 mi 600 mi 720 mi 960 mi 1440 mi	n Winte n Winte n Winte n Winte n Winte n Winte n Winte n Winte n Winte n Winte	(mm/hr) r 92.629 r 56.713 r 33.583 r 24.424 r 19.389 r 13.924 r 11.018 r 9.182 r 7.908 r 6.245 r 4.471 r 3.197	Volume (m ³) 0.0 0.0 0.0 0.0 0.0 0.0 0.0 0.0 0.0 0.	(mins) 1 2 3 4 5 6 7	33 62 20 80 36 50 62 66 58 44 52	
	240 mi 300 mi 120 mi 180 mi 240 mi 360 mi 480 mi 600 mi 720 mi 960 mi 1440 mi 2160 mi	n Winte n Winte	(mm/hr) r 92.629 r 56.713 r 33.583 r 24.424 r 19.389 r 13.924 r 11.018 r 9.182 r 7.908 r 6.245 r 4.471 r 3.197	Volume (m ³) 0.0 0.0 0.0 0.0 0.0 0.0 0.0 0.0 0.0 0.	(mins) 1 2 3 4 5 6 7 10	33 62 20 80 36 50 62 66 58 44 52 96	
	30 mi 60 mi 120 mi 180 mi 240 mi 360 mi 480 mi 600 mi 720 mi 960 mi 1440 mi 2160 mi	n Winte n Winte	(mm/hr) r 92.629 r 56.713 r 33.583 r 24.424 r 19.389 r 13.924 r 11.018 r 9.182 r 7.908 r 6.245 r 4.471 r 3.197 r 2.518	Volume (m ³) 0.0 0.0 0.0 0.0 0.0 0.0 0.0 0.0 0.0 0.	(mins) 1 1 2 3 4 5 6 7 7 10 14	33 62 20 80 36 50 62 66 58 44 52 96 32	
	30 mi 60 mi 120 mi 180 mi 240 mi 360 mi 480 mi 600 mi 720 mi 960 mi 1440 mi 2160 mi 2880 mi	n Winte n Winte	(mm/hr) r 92.629 r 56.713 r 33.583 r 24.424 r 19.389 r 13.924 r 11.018 r 9.182 r 7.908 r 6.245 r 4.471 r 3.197 r 2.518 r 1.796	Volume (m ³) 0.0 0.0 0.0 0.0 0.0 0.0 0.0 0.0 0.0 0.	(mins) 1 1 2 3 4 5 6 7 10 14 19	33 62 20 80 36 50 62 66 58 44 52 96 32 64	
	30 mi 60 mi 120 mi 180 mi 240 mi 360 mi 480 mi 600 mi 720 mi 960 mi 1440 mi 2160 mi 2880 mi 4320 mi	n Winte n Winte	(mm/hr) r 92.629 r 56.713 r 33.583 r 24.424 r 19.389 r 13.924 r 11.018 r 9.182 r 7.908 r 6.245 r 4.471 r 3.197 r 2.518 r 1.796 r 1.413	Volume (m ³) 0.0 0.0 0.0 0.0 0.0 0.0 0.0 0.0 0.0 0.	(mins) 1 1 2 3 4 5 6 7 10 14 19 27	33 62 20 80 36 50 62 66 58 44 52 96 32 64 68	
	240 mi 30 mi 60 mi 120 mi 180 mi 240 mi 360 mi 480 mi 600 mi 720 mi 960 mi 1440 mi 2160 mi 2880 mi 4320 mi 5760 mi 7200 mi	n Winte n Winte	<pre>(mm/hr) r 92.629 r 56.713 r 33.583 r 24.424 r 19.389 r 13.924 r 11.018 r 9.182 r 7.908 r 6.245 r 4.471 r 3.197 r 2.518 r 1.796 r 1.413 r 1.172</pre>	Volume (m ³) 0.0 0.0 0.0 0.0 0.0 0.0 0.0 0.0 0.0 0.	(mins) 1 1 2 3 4 5 6 7 10 14 19 27 35	33 62 20 80 36 50 62 66 58 44 52 96 32 64 68 28	
	240 mi 30 mi 60 mi 120 mi 180 mi 240 mi 360 mi 480 mi 600 mi 720 mi 960 mi 1440 mi 2160 mi 2880 mi 4320 mi 5760 mi 7200 mi	n Winte n Winte	<pre>(mm/hr) r 92.629 r 56.713 r 33.583 r 24.424 r 19.389 r 13.924 r 11.018 r 9.182 r 7.908 r 6.245 r 4.471 r 3.197 r 2.518 r 1.796 r 1.413 r 1.172 r 1.006</pre>	Volume (m ³) 0.0 0.0 0.0 0.0 0.0 0.0 0.0 0.0 0.0 0.	(mins) 1 1 2 3 4 5 6 7 10 14 19 27 35 43	 33 62 20 80 36 50 62 66 58 44 52 96 32 64 68 28 96 	
	240 mi 30 mi 60 mi 120 mi 180 mi 240 mi 360 mi 480 mi 600 mi 720 mi 960 mi 1440 mi 2160 mi 2880 mi 4320 mi 5760 mi 7200 mi 8640 mi	n Winte n Winte	<pre>(mm/hr) r 92.629 r 56.713 r 33.583 r 24.424 r 19.389 r 13.924 r 11.018 r 9.182 r 7.908 r 6.245 r 4.471 r 3.197 r 2.518 r 1.796 r 1.413 r 1.172 r 1.006</pre>	Volume (m ³) 0.0 0.0 0.0 0.0 0.0 0.0 0.0 0.0 0.0 0.	(mins) 1 1 2 3 4 5 6 7 10 14 19 27 35 43 50	 33 62 20 80 36 50 62 66 58 44 52 96 32 64 68 28 96 	
	240 mi 30 mi 60 mi 120 mi 180 mi 240 mi 360 mi 480 mi 600 mi 720 mi 960 mi 1440 mi 2160 mi 2880 mi 4320 mi 5760 mi 7200 mi 8640 mi	n Winte n Winte	<pre>(mm/hr) r 92.629 r 56.713 r 33.583 r 24.424 r 19.389 r 13.924 r 11.018 r 9.182 r 7.908 r 6.245 r 4.471 r 3.197 r 2.518 r 1.796 r 1.413 r 1.172 r 1.006</pre>	Volume (m ³) 0.0 0.0 0.0 0.0 0.0 0.0 0.0 0.0 0.0 0.	(mins) 1 1 2 3 4 5 6 7 10 14 19 27 35 43 50	 33 62 20 80 36 50 62 66 58 44 52 96 32 64 68 28 96 	
	30 mi 60 mi 120 mi 180 mi 240 mi 360 mi 480 mi 600 mi 720 mi 2880 mi 4320 mi 5760 mi 7200 mi 8640 mi	n Winte n Winte	<pre>(mm/hr) r 92.629 r 56.713 r 33.583 r 24.424 r 19.389 r 13.924 r 11.018 r 9.182 r 7.908 r 6.245 r 4.471 r 3.197 r 2.518 r 1.796 r 1.413 r 1.172 r 1.006</pre>	Volume (m ³) 0.0 0.0 0.0 0.0 0.0 0.0 0.0 0.0 0.0 0.	(mins) 1 1 2 3 4 5 6 7 10 14 19 27 35 43 50 58	 33 62 20 80 36 50 62 66 58 44 52 96 32 64 68 28 96 	

MTC Engineering Ltd		Page 3
24 High Street	MAIN ROAD, HARTFORD	
Whittlesford	INFILTRATION CALCS-ADOPT ROAD	L.
CB22 4LT	1 IN 100 YEAR PLUS 40% C.C	Micco
Date 20/08/2018 10:58	Designed by M.J.B	Desinado
File 1506 - Infiltration - A	Checked by	Diamaye
Micro Drainage	Source Control 2017.1.2	·

<u>Rainfall Details</u>

Rainfall Model	FSR	Winter Storms Yes
Return Period (years)	100	Cv (Summer) 0.750
Region	England and Wales	Cv (Winter) 0.840
M5-60 (mm)	20.000	Shortest Storm (mins) 15
Ratio R	0.450	Longest Storm (mins) 10080
Summer Storms	Yes	Climate Change % +40

<u>Time Area Diagram</u>

Total Area (ha) 0.098

Time	(mins)	Area
From:	To:	(ha)

0 4 0.098

MTC Engineering Ltd		Page 4
24 High Street	MAIN ROAD, HARTFORD	
Whittlesford	INFILTRATION CALCS-ADOPT ROAD	L.
CB22 4LT	1 IN 100 YEAR PLUS 40% C.C	Micro
Date 20/08/2018 10:58	Designed by M.J.B	Desinado
File 1506 - Infiltration - A	Checked by	Dialitaye
Micro Drainage	Source Control 2017.1.2	

Model Details

Storage is Online Cover Level (m) 8.500

Infiltration Basin Structure

Invert Level (m) 8.000 Safety Factor 2.0 Infiltration Coefficient Base (m/hr) 0.01800 Porosity 1.00 Infiltration Coefficient Side (m/hr) 0.01800

Depth (m) Area (m²) Depth (m) Area (m²)

0.000 61.5 0.500 190.5

MICRO DRAINAGE CALCULATIONS: GREENFIELD RUN OFF RATE

MTC Engineering Ltd		Page 1
24 High Street	MIN STREET, HARTFORD	
Whittlesford	GREENFIELD RUN OFF RATE	L.
CB22 4LT		Mirco
Date 20/08/2018 10:18	Designed by M.J.B	Dcaipago
File	Checked by	Diamage
Micro Drainage	Source Control 2017.1.2	

ICP SUDS Mean Annual Flood

Input

Return Period (years)	1		Soil	0.400
Area (ha)	0.513		Urban	0.000
SAAR (mm)	550	Region	Number	Region 5

Results 1/s

QBAR Rural 1.3 QBAR Urban 1.3

Q1 year 1.1

Q1 year 1.1 Q30 years 3.2 Q100 years 4.7

MICRO DRAINAGE CALCULATIONS: POSITIVE DISCHARGE

MTC Engineering L	td						Page 1
24 High Street		MAIN	I STREE	r, Har	FORD	1	
Whittlesford		POSI	TIVE D	ISCHAR	GE -	FULL DEV	4
CB22 4LT			J 100 YI				M.
-						5 (.)	Micro
Date 20/08/2018 1			lgned by	у М.J.I	3		Drainar
File 1506 - Posit	ive Dischar	. Chec	cked by				Diamag
Micro Drainage		Sour	cce Con	trol 20	017.1	.2	
<u>Summa</u> :	ry of Results	for 10	00 year	Retur	n Per	iod (+40%)	
	Storm	Max	Max	Max	Max	Status	
	Event		Depth Co				
		(m)	-	1/s)	(m³)		
	15 min Summer				137.1		
	30 min Summer				175.7		
	60 min Summer				213.3		
	120 min Summer				248.9		
	180 min Summer 240 min Summer				267.7	О К О К	
	360 min Summer			2.0	279.3	0 K	
	480 min Summer				292.4		
	600 min Summer			2.0	303.9	ОК	
	720 min Summer			2.0	303.9 305.5	ОК	
	960 min Summer	8.406	0.406		304.6		
	1440 min Summer	8.393	0.393	2.0	295.0	O K	
	2160 min Summer	8.373	0.373	2.0	280.1	0 K	
	2880 min Summer				265.0		
	4320 min Summer				232.7		
	5760 min Summer				202.8		
	7200 min Summer 8640 min Summer				176.6 153.3		
	0080 min Summer					0 K	
1	15 min Winter				153.7		
	30 min Winter	8.263	0.263	2.0	197.0		
	Storm	Rain	Flooded	Discha	rge T	ime-Peak	
	Event	(mm/hr)	Volume	Volur	ne	(mins)	
			(m³)	(m³)			
	15 min Summer	143.954	0.0	11	7.6	19	
	30 min Summer	92.629			7.3	34	
	60 min Summer	56.713	0.0	20	6.3	64	
	120 min Summer	33.583			2.9	124	
	180 min Summer	24.424	0.0		3.0	184	
	240 min Summer	19.389			6.1	242	
	360 min Summer	13.924	0.0		2.1	362	
	480 min Summer 600 min Summer	11.018 9.182	0.0		0.9 4.2	482 602	
	720 min Summer	7.908			4.2 3.5	722	
	960 min Summer	6.245			6.1	960	
		4.471	0.0		9.3	1256	
1	440 min Summer				2.6	1624	
	1440 min Summer 160 min Summer	3.197	0.0				
2		3.197 2.518	0.0	45	2.0	2020	
2	160 min Summer		0.0		2.0 5.6	2020 2812	
2 2 4	160 min Summer 880 min Summer	2.518	0.0	47			
2 2 4 5 7	160 min Summer880 min Summer320 min Summer760 min Summer200 min Summer	2.518 1.796 1.413 1.172	0.0 0.0 0.0 0.0	47 51 53	5.6 8.5 7.2	2812 3584 4328	
2 2 4 5 7 8	160 min Summer880 min Summer320 min Summer760 min Summer200 min Summer640 min Summer	2.518 1.796 1.413 1.172 1.006	0.0 0.0 0.0 0.0 0.0	47 51 53 55	5.6 8.5 7.2 2.0	2812 3584 4328 5096	
2 2 4 5 7 8	 160 min Summer 880 min Summer 320 min Summer 760 min Summer 200 min Summer 640 min Summer 080 min Summer 	2.518 1.796 1.413 1.172 1.006 0.884	0.0 0.0 0.0 0.0 0.0 0.0	47 51 53 55 56	5.6 8.5 7.2 2.0 2.9	2812 3584 4328 5096 5760	
2 2 4 5 7 8	160 min Summer880 min Summer320 min Summer760 min Summer200 min Summer640 min Summer	2.518 1.796 1.413 1.172 1.006 0.884	0.0 0.0 0.0 0.0 0.0 0.0 0.0	47 51 53 55 56 13	5.6 8.5 7.2 2.0	2812 3584 4328 5096	

MTC Engineering Ltd							Page 2
24 High Street		MAII	N STREE	т, на	RTFORE)	
Whittlesford		POST	ITIVE D	ISCHA	rge –	FULL DEV	7 4
СВ22 4ЦТ			N 100 Y				- Cu
Date 20/08/2018 11:1	Λ		igned b				MICrO
			2	-	• D		Drainago
File 1506 - Positive	Dischar		cked by				Brainag
Micro Drainage		Sou	rce Con	trol	2017.1	.2	
Summary	of Results	for 1	00 vear	Retu	rn Pei	ciod (+4)	0응)
<u>2 anima 2 y</u>			_				<u> </u>
	Storm	Max	Max	Max	Max	Status	
	Event		Depth Co (m)		(m ³)		
		(m)	(ш)	(1/s)	(
6	0 min Winter	8.319	0.319	2.0	239.4	ΟK	
12	0 min Winter	8.373	0.373	2.0	279.7	ΟK	
18	0 min Winter	8.401	0.401	2.0	300.9	O K	
	0 min Winter			2.0			
	0 min Winter			2.0			
	0 min Winter			2.0			
	0 min Winter			2.0			
	0 min Winter			2.0			
	0 min Winter			2.0			
	0 min Winter			2.0			
	0 min Winter			2.0			
	0 min Winter			2.0			
	0 min Winter 0 min Winter			2.0			
576	o min winter	0.201	0.201	2.0	211.1	ΟK	
720		0 220	0 220	2 0	171 1	OV	
	0 min Winter			2.0			
864		8.183	0.183	2.0 2.0 2.0	137.0	O K	
864	0 min Winter 0 min Winter 0 min Winter	8.183 8.146	0.183 0.146	2.0 2.0	137.0 109.5	0 K 0 K	
864	0 min Winter 0 min Winter	8.183	0.183 0.146 Flooded	2.0 2.0	137.0 109.5	O K	
864	0 min Winter 0 min Winter 0 min Winter Storm	8.183 8.146 Rain	0.183 0.146 Flooded	2.0 2.0 d Disch Vol	137.0 109.5 harge T	OK OK ime-Peak	
864 1008	0 min Winter 0 min Winter 0 min Winter Storm	8.183 8.146 Rain (mm/hr)	0.183 0.146 Flooded Volume (m ³)	2.0 2.0 d Disch Vol (m	137.0 109.5 harge T ume	OK OK ime-Peak	
864 1008 60	0 min Winter 0 min Winter 0 min Winter Storm Event min Winter	8.183 8.146 Rain (mm/hr) 56.713	0.183 0.146 Flooded Volume (m ³) 0.0	2.0 2.0 d Disch Vol (m	137.0 109.5 harge T ume ³) 230.5	OK OK ime-Peak (mins)	
864 1008 60 120	0 min Winter 0 min Winter 0 min Winter Storm Event	8.183 8.146 Rain (mm/hr) 56.713	0.183 0.146 Flooded Volume (m ³) 0.0 0.0	2.0 2.0 d Disch Vol (m) 2)	137.0 109.5 harge T ume 3)	OK OK ime-Peak (mins)	
864 1008 60 120 180	0 min Winter 0 min Winter 0 min Winter Storm Event min Winter min Winter	8.183 8.146 Rain (mm/hr) 56.713 33.583 24.424	0.183 0.146 Flooded Volume (m ³) 0.0 0.0 0.0	2.0 2.0 d Disch Vol (m	137.0 109.5 marge T ume ³) 230.5 269.6	0 K 0 K ime-Peak (mins) 64 122	
864 1008 60 120 180 240	0 min Winter 0 min Winter 0 min Winter Storm Event min Winter min Winter min Winter	8.183 8.146 Rain (mm/hr) 56.713 33.583 24.424 19.389	0.183 0.146 Flooded Volume (m ³) 0.0 0.0 0.0	2.0 2.0 d Disch Vol (m) 2) 2) 2)	137.0 109.5 harge T ume 3) 230.5 269.6 289.9	0 K 0 K ime-Peak (mins) 64 122 180	
864 1008 60 120 180 240 360 480	0 min Winter 0 min Winter 0 min Winter Storm Event min Winter min Winter min Winter min Winter min Winter min Winter min Winter min Winter	8.183 8.146 Rain (mm/hr) 56.713 33.583 24.424 19.389 13.924 11.018	0.183 0.146 Flooded Volume (m ³) 0.0 0.0 0.0 0.0 0.0 0.0 0.0	2.0 2.0 d Disch Vol (m	137.0 109.5 harge T ume ³) 230.5 269.6 289.9 301.9 312.4 313.4	0 K 0 K ime-Peak (mins) 64 122 180 240 358 474	
864 1008 60 120 180 240 360 480 600	0 min Winter 0 min Winter 0 min Winter Storm Event min Winter min Winter min Winter min Winter min Winter min Winter min Winter min Winter	8.183 8.146 Rain (mm/hr) 56.713 33.583 24.424 19.389 13.924 11.018 9.182	0.183 0.146 Flooded Volume (m ³) 0.0 0.0 0.0 0.0 0.0 0.0 0.0 0.0 0.0 0.	2.0 2.0 d Disch Vol (m	137.0 109.5 harge T ume ³) 230.5 269.6 289.9 301.9 312.4 313.4 310.2	0 K 0 K ime-Peak (mins) 64 122 180 240 358 474 590	
864 1008 60 120 180 240 360 480 600 720	0 min Winter 0 min Winter 0 min Winter Storm Event min Winter min Winter min Winter min Winter min Winter min Winter min Winter min Winter min Winter min Winter	8.183 8.146 Rain (mm/hr) 56.713 33.583 24.424 19.389 13.924 11.018 9.182 7.908	0.183 0.146 Flooded Volume (m ³) 0.0 0.0 0.0 0.0 0.0 0.0 0.0 0.0 0.0 0.	2.0 2.0 4 Disch Vol (m	137.0 109.5 harge T ume 3) 230.5 269.6 289.9 301.9 312.4 313.4 310.2 306.7	0 K 0 K (mins) 64 122 180 240 358 474 590 704	
864 1008 60 120 180 240 360 480 600 720 960	0 min Winter 0 min Winter 0 min Winter Storm Event min Winter min Winter	8.183 8.146 Rain (mm/hr) 56.713 33.583 24.424 19.389 13.924 11.018 9.182 7.908 6.245	0.183 0.146 Flooded Volume (m ³) 0.0 0.0 0.0 0.0 0.0 0.0 0.0 0.0 0.0 0.	2.0 2.0 4 Disch Vol (m	137.0 109.5 harge T ume ³) 230.5 269.6 289.9 301.9 312.4 313.4 310.2 306.7 299.7	0 K 0 K (mins) 64 122 180 240 358 474 590 704 932	
864 1008 60 120 180 240 360 480 600 720 960 1440	0 min Winter 0 min Winter 0 min Winter Storm Event min Winter min Winter	8.183 8.146 Rain (mm/hr) 56.713 33.583 24.424 19.389 13.924 11.018 9.182 7.908 6.245 4.471	0.183 0.146 Flooded Volume (m ³) 0.0 0.0 0.0 0.0 0.0 0.0 0.0 0.0 0.0 0.	2.0 2.0 4 Disch Vol (m) 2) 2) 2) 2) 2) 2) 2) 2) 2)	137.0 109.5 harge T ume 3) 230.5 269.6 289.9 301.9 312.4 313.4 310.2 306.7 299.7 285.9	0 K 0 K (mins) 64 122 180 240 358 474 590 704 932 1358	
864 1008 60 120 180 240 360 480 600 720 960 1440 2160	0 min Winter 0 min Winter 0 min Winter Storm Event min Winter min Winter	8.183 8.146 Rain (mm/hr) 56.713 33.583 24.424 19.389 13.924 11.018 9.182 7.908 6.245 4.471 3.197	0.183 0.146 Flooded Volume (m ³) 0.0 0.0 0.0 0.0 0.0 0.0 0.0 0.0 0.0 0.	2.0 2.0 4 Disch Vol (m) 2) 2) 2) 2) 2) 2) 2) 2) 2)	137.0 109.5 harge T ume ³) 230.5 269.6 289.9 301.9 312.4 313.4 310.2 306.7 299.7 285.9 483.3	0 K 0 K (mins) 64 122 180 240 358 474 590 704 932 1358 1708	
864 1008 60 120 180 240 360 480 600 720 960 1440 2160 2880	0 min Winter 0 min Winter 0 min Winter Storm Event min Winter min Winter	8.183 8.146 Rain (mm/hr) 56.713 33.583 24.424 19.389 13.924 11.018 9.182 7.908 6.245 4.471 3.197 2.518	0.183 0.146 Flooded Volume (m ³) 0.0 0.0 0.0 0.0 0.0 0.0 0.0 0.0 0.0 0.	2.0 2.0 4 Disch Vol (m) 2) 2) 2) 2) 2) 2) 2) 2) 2)	137.0 109.5 harge T ume 3) 230.5 269.6 289.9 301.9 312.4 313.4 310.2 306.7 299.7 285.9 483.3 503.8	O K O K (mins) 64 122 180 240 358 474 590 704 932 1358 1708 2164	
864 1008 60 120 180 240 360 480 600 720 960 1440 2160 2880 4320	0 min Winter 0 min Winter 0 min Winter Storm Event min Winter min Winter	8.183 8.146 Rain (mm/hr) 56.713 33.583 24.424 19.389 13.924 11.018 9.182 7.908 6.245 4.471 3.197 2.518 1.796	0.183 0.146 Flooded Volume (m ³) 0.0 0.0 0.0 0.0 0.0 0.0 0.0 0.0 0.0 0.	2.0 2.0 4 Disch Vol (m) 2) 2) 2) 2) 2) 2) 2) 2) 2)	137.0 109.5 harge T ume 3) 230.5 269.6 289.9 301.9 312.4 313.4 310.2 306.7 299.7 285.9 483.3 503.8 518.8	O K O K (mins) 64 122 180 240 358 474 590 704 932 1358 1708 2164 3108	
864 1008 60 120 180 240 360 480 600 720 960 1440 2160 2880 4320 5760	0 min Winter 0 min Winter 0 min Winter Storm Event min Winter min Winter	8.183 8.146 Rain (mm/hr) 56.713 33.583 24.424 19.389 13.924 11.018 9.182 7.908 6.245 4.471 3.197 2.518 1.796 1.413	0.183 0.146 Flooded Volume (m ³) 0.0 0.0 0.0 0.0 0.0 0.0 0.0 0.0 0.0 0.	2.0 2.0 4 Disch Vol (m) 2) 2) 2) 2) 2) 2) 2) 2) 2)	137.0 109.5 harge T ume ³) 230.5 269.6 289.9 301.9 312.4 313.4 310.2 306.7 299.7 285.9 483.3 503.8 518.8 518.0	O K O K (mins) 64 122 180 240 358 474 590 704 932 1358 1708 2164 3108 3912	
864 1008 60 120 180 240 360 480 600 720 960 1440 2160 2880 4320 5760 7200	0 min Winter 0 min Winter 0 min Winter Storm Event min Winter min Winter	8.183 8.146 Rain (mm/hr) 56.713 33.583 24.424 19.389 13.924 11.018 9.182 7.908 6.245 4.471 3.197 2.518 1.796 1.413 1.172	0.183 0.146 Flooded Volume (m ³) 0.0 0.0 0.0 0.0 0.0 0.0 0.0 0.0 0.0 0.	2.0 2.0 4 Disch Vol (m) 2) 2) 2) 2) 2) 2) 2) 2) 2)	137.0 109.5 harge T ume 3) 230.5 269.6 289.9 301.9 312.4 313.4 310.2 306.7 299.7 285.9 483.3 503.8 518.8 518.8 581.0 502.1	O K O K (mins) 64 122 180 240 358 474 590 704 932 1358 1708 2164 3108 3912 4680	
864 1008 60 120 180 240 360 480 600 720 960 1440 2160 2880 4320 5760 7200 8640	0 min Winter 0 min Winter 0 min Winter Storm Event min Winter min Winter	8.183 8.146 Rain (mm/hr) 56.713 33.583 24.424 19.389 13.924 11.018 9.182 7.908 6.245 4.471 3.197 2.518 1.796 1.413 1.172 1.006	0.183 0.146 Flooded Volume (m ³) 0.0 0.0 0.0 0.0 0.0 0.0 0.0 0.0 0.0 0.	2.0 2.0 4 Disch vol (m) 2) 2) 2) 2) 2) 2) 2) 2) 2)	137.0 109.5 harge T ume ³) 230.5 269.6 289.9 301.9 312.4 313.4 310.2 306.7 299.7 285.9 483.3 503.8 518.8 518.8 518.0 502.1 519.0	O K O K (mins) 64 122 180 240 358 474 590 704 932 1358 1708 2164 3108 3912 4680 5360	
864 1008 60 120 180 240 360 480 600 720 960 1440 2160 2880 4320 5760 7200 8640	0 min Winter 0 min Winter 0 min Winter Storm Event min Winter min Winter	8.183 8.146 Rain (mm/hr) 56.713 33.583 24.424 19.389 13.924 11.018 9.182 7.908 6.245 4.471 3.197 2.518 1.796 1.413 1.172	0.183 0.146 Flooded Volume (m ³) 0.0 0.0 0.0 0.0 0.0 0.0 0.0 0.0 0.0 0.	2.0 2.0 4 Disch vol (m) 2) 2) 2) 2) 2) 2) 2) 2) 2)	137.0 109.5 harge T ume 3) 230.5 269.6 289.9 301.9 312.4 313.4 310.2 306.7 299.7 285.9 483.3 503.8 518.8 518.8 581.0 502.1	O K O K (mins) 64 122 180 240 358 474 590 704 932 1358 1708 2164 3108 3912 4680	
864 1008 60 120 180 240 360 480 600 720 960 1440 2160 2880 4320 5760 7200 8640	0 min Winter 0 min Winter 0 min Winter Storm Event min Winter min Winter	8.183 8.146 Rain (mm/hr) 56.713 33.583 24.424 19.389 13.924 11.018 9.182 7.908 6.245 4.471 3.197 2.518 1.796 1.413 1.172 1.006	0.183 0.146 Flooded Volume (m ³) 0.0 0.0 0.0 0.0 0.0 0.0 0.0 0.0 0.0 0.	2.0 2.0 4 Disch vol (m) 2) 2) 2) 2) 2) 2) 2) 2) 2)	137.0 109.5 harge T ume ³) 230.5 269.6 289.9 301.9 312.4 313.4 310.2 306.7 299.7 285.9 483.3 503.8 518.8 518.8 518.0 502.1 519.0	O K O K (mins) 64 122 180 240 358 474 590 704 932 1358 1708 2164 3108 3912 4680 5360	
864 1008 60 120 180 240 360 480 600 720 960 1440 2160 2880 4320 5760 7200 8640	0 min Winter 0 min Winter 0 min Winter Storm Event min Winter min Winter	8.183 8.146 Rain (mm/hr) 56.713 33.583 24.424 19.389 13.924 11.018 9.182 7.908 6.245 4.471 3.197 2.518 1.796 1.413 1.172 1.006	0.183 0.146 Flooded Volume (m ³) 0.0 0.0 0.0 0.0 0.0 0.0 0.0 0.0 0.0 0.	2.0 2.0 4 Disch vol (m) 2) 2) 2) 2) 2) 2) 2) 2) 2)	137.0 109.5 harge T ume ³) 230.5 269.6 289.9 301.9 312.4 313.4 310.2 306.7 299.7 285.9 483.3 503.8 518.8 518.8 518.0 502.1 519.0	O K O K (mins) 64 122 180 240 358 474 590 704 932 1358 1708 2164 3108 3912 4680 5360	
864 1008 60 120 180 240 360 480 600 720 960 1440 2160 2880 4320 5760 7200 8640	0 min Winter 0 min Winter 0 min Winter Storm Event min Winter min Winter	8.183 8.146 Rain (mm/hr) 56.713 33.583 24.424 19.389 13.924 11.018 9.182 7.908 6.245 4.471 3.197 2.518 1.796 1.413 1.172 1.006	0.183 0.146 Flooded Volume (m ³) 0.0 0.0 0.0 0.0 0.0 0.0 0.0 0.0 0.0 0.	2.0 2.0 4 Disch vol (m) 2) 2) 2) 2) 2) 2) 2) 2) 2)	137.0 109.5 harge T ume ³) 230.5 269.6 289.9 301.9 312.4 313.4 310.2 306.7 299.7 285.9 483.3 503.8 518.8 518.8 518.0 502.1 519.0	O K O K (mins) 64 122 180 240 358 474 590 704 932 1358 1708 2164 3108 3912 4680 5360	
864 1008 60 120 180 240 360 480 600 720 960 1440 2160 2880 4320 5760 7200 8640	0 min Winter 0 min Winter 0 min Winter 0 min Winter Event min Winter min Winter	8.183 8.146 Rain (mm/hr) 56.713 33.583 24.424 19.389 13.924 11.018 9.182 7.908 6.245 4.471 3.197 2.518 1.796 1.413 1.172 1.006 0.884	0.183 0.146 Flooded Volume (m ³) 0.0 0.0 0.0 0.0 0.0 0.0 0.0 0.0 0.0 0.	2.0 2.0 2.0 4 Disch Vol (m 2) 2 2) 2 2) 2 2) 2 2) 2 2) 2 2) 2 2	137.0 109.5 harge T ume 3) 230.5 269.6 289.9 301.9 312.4 313.4 310.2 306.7 299.7 285.9 483.3 503.8 518.8 518.8 518.8 518.8 518.8 519.0 531.8	O K O K (mins) 64 122 180 240 358 474 590 704 932 1358 1708 2164 3108 3912 4680 5360	

MTC Engineering Ltd		Page 3
24 High Street	MAIN STREET, HARTFORD	
Whittlesford	POSITIVE DISCHARGE - FULL DEV	Y
CB22 4LT	1 IN 100 YEAR PLUS 40% C.C	Micro
Date 20/08/2018 11:14	Designed by M.J.B	
File 1506 - Positive Dischar	Checked by	Diamaye
Micro Drainage	Source Control 2017.1.2	

<u>Rainfall Details</u>

Rainfall Model	FSR	Winter Storms Yes
Return Period (years)	100	Cv (Summer) 0.750
Region	England and Wales	Cv (Winter) 0.840
M5-60 (mm)	20.000	Shortest Storm (mins) 15
Ratio R	0.450	Longest Storm (mins) 10080
Summer Storms	Yes	Climate Change % +40

<u>Time Area Diagram</u>

Total Area (ha) 0.513

Time	(mins)	Area
From:	To:	(ha)

0 4 0.513

					Page 4
24 High Street	MAIN STR	EET, HART	FORD		
Whittlesford	POSITIVE	DISCHARG	E - FUL	L DEV	Y
CB22 4LT	1 IN 100	YEAR PLU	IS 40% C	.C	Micro
Date 20/08/2018 11:14	Designed	by M.J.E			MILIU
File 1506 - Positive Dischar	r Checked	by			Dialitage
Aicro Drainage	Source C	ontrol 20	17.1.2		I
T Depth (m 0.00 <u>Hydro-Br</u>	' Take® Optimum Unit Reference Design Head (m) esign Flow (1/s) Flush-Flo™	r Level (m) <u>Structure</u> m) 8.000 oth (m) Are 0.500 <u>Outflow (</u> MD-SHE-007 Minimise	a (m²) 750.0 <u>Control</u> 75-2000-04 Cai	0.475 2.0 lculated	
Minimum Outlet Pip Suggested Manhol Contr	e Diameter (mm)	Head (m) F			
Design Poir	nt (Calculated) Flush-Flo™				
	Kick-Flo®	0.329	1.7		
Mean Flow of	over Head Range	-	1.7		
The hydrological calculations h the Hydro-Brake® Optimum as spe than a Hydro-Brake Optimum® be invalidated	ecified. Should	d another t chese stora	ype of co ge routin	ntrol dev g calcula	ice other tions will b
Depth (m) Flow (1/s) Depth (m)	Flow (l/s) Dep	oth (m) Flo	w (1/3)		
		3.000	4.7	7.000	7.0
Depth (m) Flow (1/s) Depth (m) 0.100 2.0 1.200 0.200 2.0 1.400	0 3.1 0 3.3	3.000 3.500	4.7 5.0	7.500	7.3
Depth (m) Flow (1/s) Depth (m) 0.100 2.0 1.200 0.200 2.0 1.400 0.300 1.8 1.600) 3.1) 3.3) 3.5	3.000 3.500 4.000	4.7 5.0 5.3	7.500 8.000	7.3 7.5
Depth (m) Flow (1/s) Depth (m) 0.100 2.0 1.200 0.200 2.0 1.400 0.300 1.8 1.600 0.400 1.9 1.800	0 3.1 0 3.3 0 3.5 0 3.7	3.000 3.500 4.000 4.500	4.7 5.0 5.3 5.6	7.500 8.000 8.500	7.3 7.5 7.7
Depth (m) Flow (1/s) Depth (m) 0.100 2.0 1.200 0.200 2.0 1.400 0.300 1.8 1.600	0 3.1 0 3.3 0 3.5 0 3.7 0 3.9	3.000 3.500 4.000	4.7 5.0 5.3	7.500 8.000	7.3 7.5
Depth (m) Flow (l/s) Depth (m) 0.100 2.0 1.200 0.200 2.0 1.400 0.300 1.8 1.600 0.400 1.9 1.800 0.500 2.0 2.000 0.600 2.2 2.200 0.800 2.5 2.400	0 3.1 0 3.3 0 3.5 0 3.7 0 3.9 0 4.0 0 4.2	3.000 3.500 4.000 4.500 5.000 5.500 6.000	4.7 5.0 5.3 5.6 5.9 6.2 6.5	7.500 8.000 8.500 9.000	7.3 7.5 7.7 8.0
Depth (m) Flow (l/s) Depth (m) 0.100 2.0 1.200 0.200 2.0 1.400 0.300 1.8 1.600 0.400 1.9 1.800 0.500 2.0 2.000 0.600 2.2 2.2000	0 3.1 0 3.3 0 3.5 0 3.7 0 3.9 0 4.0 0 4.2	3.000 3.500 4.000 4.500 5.000 5.500	4.7 5.0 5.3 5.6 5.9 6.2	7.500 8.000 8.500 9.000	7.3 7.5 7.7 8.0

APPENDIX B



• • •

James Lloyd Huntingdonshire District Council Pathfinder House St Mary's Street Huntingdon Cambridgeshire PE29 3TN Our ref: Your ref:

AC/2016/124826/01-L01 16/00597/FUL

Date:

06 September 2016

Dear Mr Lloyd

RESUBMISSION OF WITHDRAWN APPLICATION HDC REF 15/01172/FUL PROPOSED ERECTION OF TWO DETACHED DWELLINGS WITH GARAGES. 2 OLD HOUGHTON ROAD, HARTFORD

Thank you for referring the above application which was received on 18 August 2016.

A copy of the subsequent decision notice would be appreciated.

We have reviewed the FRA submitted and have the following comments to make:

The site is currently within defended flood zone 3 of the Environment Agency's Flood Map. However since we previously commented on this planning application in August 2015 we have completed and released the outputs to our Lower Ouse Modelling Project. The outputs of this modelling project now place the site into flood zone 1. The updated Flood Map will be published later this year to reflect these changes.

In light of these changes we have no objection on flood risk grounds to the proposed development in relation to main river flooding though would suggest raising the finished floor levels to 9.55m AOD as stated in the FRA.

All surface water from roofs shall be piped direct to an approved surface water system using sealed downpipes. Open gullies should not be used.

Only clean, uncontaminated surface water should be discharged to any soakaway, watercourse or surface water sewer.

Environment Agency (East Anglia area), Sustainable Places Team, Bromholme Lane, Brampton, Huntingdon, Cambridgeshire, PE28 4NE Email: planning_lialson.anglian_central@environment-agency.gov.uk Customer services line: 03708 506 506



Cont/d..

Where soakaways are proposed for the disposal of uncontaminated surface water, percolation tests should be undertaken, and soakaways designed and constructed in accordance with BRE Digest 365 (or CIRIA Report 156), and to the satisfaction of the Local Authority. The maximum acceptable depth for soakaways is 2 metres below existing ground level. Soakaways must not be located in contaminated areas. If, after tests, it is found that soakaways do not work satisfactorily, alternative proposals must be submitted.

Surface water from roads and impermeable vehicle parking areas shall be discharged via trapped gullies.

Anglian Water Services Ltd. should be consulted by the Local Planning Authority and be requested to demonstrate that the sewerage and sewage disposal systems serving the development have sufficient capacity to accommodate the additional flows, generated as a result of the development, without causing pollution or flooding. If there is not capacity in either of the sewers, the Agency must be reconsulted with alternative methods of disposal.

Site operators should ensure that there is no possibility of contaminated water entering and polluting surface or underground waters.

Yours sincerely

- - - **-**

Mrs Dawn Porter Sustainable Places Planning Advisor

Direct dial 020302 51819 Direct e-mail Planning_Liaison.Anglian_Central@environment-agency.gov.uk

Environment Agency (East Anglia area), Sustainable Places Team, Bromholme Lane, Brampton, Huntingdon, Cambridgeshire, PE28 4NE Email: planning_liaison.anglian_central@environment-agency.gov.uk Customer services line: 03708 506 506





Objection representation in respect of proposed Main Modification 20 to the Huntingdonshire Local Plan to 2036 and the intended deletion of site HU9 for residential development of approximately 30 homes on land at Main Street, Hartford, Huntingdon, PE29 1YA

on behalf of Mr N Price



Prepared by: Martin Page, Planning Consultant

For and on behalf of Brown & Co.

Brown & Co is a leading provider of agency, professional and consultancy services across the whole range of rural, commercial, residential, and agricultural markets.

Date: January 2019.


Reference: P-548P.

1.0 Introduction

1.1 Brown & Co Barfords have been instructed to submit the following Objection on behalf of Mr N Price representing the owners of land at Main Street, Hartford, Huntingdon, PE29 1YA that is allocated for residential development of approximately 30 homes (Site HU9) in the Submission Local Plan and is proposed to be deleted by Modification 20.

2.0 Background

2.1 The allocation site is located on the eastern edge of Huntingdon. To the north of the site is the Owl Way residential estate and to the south west is the property no. 2 Old Houghton Road where planning permission has recently been granted for 3 new dwellings. To the south the site is enclosed by the former West Anglia Training Centre (now in administration). The site is therefore enclosed by built form on three sides. The site is also on the Huntingdon to Cambridge Busway route with 3 services per hour during the day (in either direction) which run along Main Street and there are bus stops with real time information displays 2 minutes' walk from the site. The site is therefore in an accessible location and there are a range of services and facilities available within walking and cycling distance.



Proposed allocation site context.

2.2 The suitability of the site for development was justified in the Sustainability Appraisal on the grounds: The site is greenfield land on the edge of Huntingdon's built-up area and is well screened from the open countryside by a mature tree belt. Access to services and



employment are reasonable with good transport links available to Huntingdon town centre. The site does have flooding constraints and mitigation will be necessary. Access arrangements would need to be resolved to ensure highway safety.

- 2.3 Site allocation HU9 has been a content of the Local Plan for more than 5 years and this has passed through 4 consultation stages:
 - <u>Between May and July 2013</u> a draft Huntingdonshire Local Plan to 2036 (Stage 3) document was published for public consultation. This allocated the site for approximately 25 dwellings to include a mix of property types and sizes. The site was included in the Stage 3 consultation on the grounds 'the site performs well in the sustainability appraisal' and 'it is the last remaining parcel of land along Hartford Road contained within the A1123 and relates well to the existing built-up area'.
 - <u>Between January and March 2015</u> the Council undertook a further targeted public consultation on an updated draft Huntingdonshire Local Plan document. This retained the allocation, though the site area was enlarged to include part of the garden of No. 2 Old Houghton Road and identified a development of approximately 30 dwellings to include a mix of property types and sizes.
 - <u>Between July and August 2017</u> the Council undertook a further public consultation on an updated draft Huntingdonshire Local Plan document. This retained the allocation for a scheme of approximately 30 dwellings to include a mix of property types and sizes.
 - <u>Between December 2017 and February 2018</u> the Council undertook a public consultation on the Proposed Submission Plan.
- 2.4 The allocation has at times included neighbouring land forming part of the garden of the No. 2 Old Houghton Road. However planning permission has been granted for 3 dwellings on this land, most recently as 20th April 2018 (LPA Ref. No. 18/00089/FUL).
- 2.5 A planning application for development that accords with allocation HU9 including 40% affordable units has been submitted to the Council and this is currently under consideration (LPA Ref. No. 18/02239/OUT). This is supported by a site specific Flood Risk Assessment and Sustainable Drainage Strategy, which has not been challenged by the Environment Agency or the Lead Local Flood Authority.

3.0 The Council's explanation for Modification 20

- 3.1 The Proposed Main Modifications Sustainability Appraisal explains 'The removal of this allocation produces a positive impact in terms of removing the possibility of housing development on a site that is situated within flood zone 3a and the climate change allowance zone'.
- 3.2 The Main Modifications Sustainability Appraisal also explains 'The removal of the allocation reduces the certainty of housing provision within the Huntingdon Spatial Planning Area; however, it has a neutral impact overall as the Development Strategy seeks to permit approximately three quarters of all housing development within Spatial Planning Areas'.

4.0 Review of the justification for the deletion of Site HU9

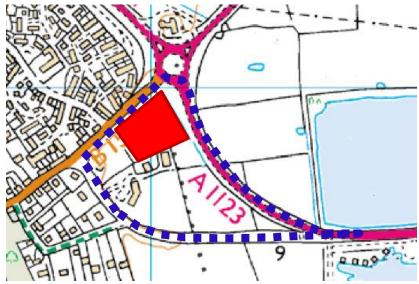
- 4.1 It is highlighted the first justification is factually incorrect. This refers to 'removing the possibility of housing development on a site that is situated within flood zone <u>3a'</u> However, the site is identified to be in flood zone 2, which is sequentially preferable to flood zone 3a.
- 4.2 The first justification is also at odds with the fact site was identified to be flood zone 2 in the Submission Local Plan, which the Council considered to be sound. Paragraph 9.86 of the Submission document states 'The site lies in flood zone 2 and is known to be at risk of surface water flooding so a site specific flood risk assessment will be essential. The site is defended against flooding by the raised roads near the northwestern and northeastern boundaries and by Environment Agency defences to the south. There is also a risk from surface water flooding, which is greatest in northern and eastern areas. The floor levels of dwellings should be raised above the maximum 1 in 100 year flood level taking account of climate change. A detailed explanation of flood risk management and mitigation measures will be required which should include provision of flood resilient structures. A flood response emergency plan should also be produced.'
- 4.3 Further, to aid the preparation of the Local Plan the Council prepared a 'Huntingdonshire Local Plan to 2036: Sequential test for flood risk'. This documents the sequential and exception tests for flood risk that were undertaken to inform site allocations in the Submission Local Plan. The assessment concludes that despite meeting the housing requirement, it was considered worthwhile to assess additional sites to increase flexibility of supply, and to take advantage of specific regeneration opportunities. The document includes allocation HU9, where it notes the use of the sequential approach is limited due to the site being located entirely within Flood Zone 2; therefore any Highly Vulnerable development placed within Flood Zone 2 will be required to pass the Exception Test. Safe access and egress is not considered an issue, although climate change may increase the extent of surface water and fluvial flooding in the future and have the potential to affect routes.
- 4.4 It is acknowledged the National Planning Policy Framework states the aim is to steer new development to areas with the lowest probability of flooding. However, in preparing the Plan the Council has had regard to the Framework and the allocation has been an element of the emerging plan for more than 5 years and has been through 4 consultation stages, and the Plan was considered to be sound. Consequently, there has been no change of circumstances in flood terms that now justify Modification 20.
- 4.5 The Planning Policy Guidance clarifies the Environment Agency Planning Flood Maps are the starting point for the sequential approach and the Flood Maps identify allocation site HU9 to be primarily within defended Flood Zone 3a, with small areas in the northern part of the site being in Flood Zone 2. The Huntingdonshire Strategic Flood Risk Assessment published in June 2017 is a level 1 and level 2 assessment that refines information on river and sea flooding risk shown on the Environment Agency's Flood Map for Planning. The Strategic Flood Risk Assessment concludes that allocation HU9 lies entirely in Flood Zone 2, with none of the site or surrounding land being classified as defended Flood Zone 3. The Assessment takes no account of the defences to the site provided by the Houghton flood defence bank that is maintained by the Environment Agency and encloses the village of



Houghton around its southern edge, extending westerly along the southern side of the Huntingdon Road (A1123) to the Old Houghton Road. The defences include measures to prevent the backflow of flood water north along the drains in the area including that running beneath Old Houghton Road and along the western side of the A1123 in the vicinity of the site. The defences are intended to provide a 1% AEP standard of protection.

- 4.6 It is highlighted that the Level 2 Detailed Site Assessment for the Main Street allocation produced (FLO/03) states 'There are no flood defences at this site' and this is clearly an error.
- 4.7 The Environment Agency have previously confirmed that the site flooded in 1947 however in 1998 whilst flood water was present on the fields to the east on the other side of the A1123, the Environment Agency do not believe the site was effected thus defences appear to have functioned as designed and without issue during this event.
- 4.8 The Environment Agency Flood Map is currently based upon model data from 2016, whereas the Strategic Flood Risk Assessment was produced in 2017 using updated modelling and therefore is considered to supersede the Environment Agency Flood Map, thus the site is identified to be Flood Zone 2, not defended Flood Zone 3. The Flood Zone 2 classification in the Strategic Flood Risk Assessment is believed to be solely due to flooding having historically occurred at the site in 1947.
- 4.9 The Strategic Flood Risk Assessment states the Level 2 assessment is not intended to replace site-specific FRAs and the Framework clarifies local planning authorities should only consider development in flood risk areas appropriate where informed by a site-specific flood risk assessment. To accompany the current planning application the landowners have commissioned a Flood Risk Assessment and Sustainable Drainage Strategy and this is attached – see Appendix A. In preparing the Assessment the Environment Agency has supplied modelled flood data for the area and the node applicable to the site identifies the 1 in 100 year flood level is 9.06 metres AOD and 1 in 1000 year flood level 9.37m AOD. The topographical survey has established the roads surrounding the site provide a raised barrier of a minimum level of about 9.5 metres AOD which is more than 400mm above the modelled 1 in 100 year flood level and about 150mm above the modelled 1 in 1000 year water level. As such it is not considered that flood water from the River Great Ouse would come over these roads and towards the site under any circumstances in either a 1 in 100 year or 1 in 1000 year fluvial flood event. The roads include new highways constructed since the historic 1947 flood event and unlike the Environment Agency defences, which are reliant on maintenance, the roads provide a permanent defence of the land.





Raised roads above the 1in 1000 year flood level identified by blue dots.

- 4.10 Given that the site would not flood during the 1 in 1000 year event due to the raised road embankments surrounding the site it would clearly not flood in a 1 in 100 year plus 65% climate change event where the water level is lower. Indeed the Strategic Flood Risk Assessment mapping, which included 23%, 35% and 65% allowances for climate change on a 1 in 100 year event shows that the site remained dry during all of these event.
- 4.11 Consequently, the actual risk of the allocation site flooding is low, at below a 1 in 1000 year event and under normal circumstances this would mean that the site would be classified as lying within Flood Zone 1. This is reflected in advice from the Environment Agency when commenting on the adjacent development proposals (para 2.4 above refers) when it was confirmed it was in process of updating mapping to show the site as lying in Flood Zone 1 *see Appendix B*. It is understood the Environment Agency has subsequently found some issues with its most recent modelling, and has therefore suspended the use of this model whilst these issues are investigated further and resolved. As such it has temporarily reverted to the use of an older version of the Flood Map for Planning.
- 4.12 It is clear there is a degree of conflict between flood related sources of information for the site, which is causing confusion as to how the site should be classified. The Environment Agency Flood Map for Planning until very recently (earlier in 2018) showed the allocation site as Flood Zone 2. However the currently available Environment Agency Flood Map for Planning shows the allocation site as defended flood zone 3a. The 2017 Huntingdonshire District Council Strategic Flood Risk Assessment Flood Zone mapping also indicates the site lies in Flood Zone 2. However, the Environment Agency flood level data and the topographical survey support that allocation site HU9 should be zone 1 and this is reflected in revised modelling being prepared by the Environment Agency. In light of the additional information that has been provided in connection with the planning application and subsequent exchanges, the Environment Agency has advised it is currently reviewing the flood zone for the allocation site HU9 with its flood modelling team.
- 4.13 It is clearly a material consideration in relation to the Sequential Test that the Environment Agency have previously indicated that when their latest modelling is finalised and released the site will likely be reclassified as Flood Zone 1, thus at a low risk of flooding from fluvial



and tidal sources, and in a zone in which the Sequential Test would be automatically passed.

- 4.14 Even if the Strategic Flood Risk Assessment flood zone 2 is given weight, due regard should be given to the defences identified above that effectively put the site in flood zone 1 according to the National Planning Policy Framework classification and the reliance on the Strategic Flood Risk Assessment, which takes no account of defences, is inappropriate. It is further highlighted that under the National Planning Policy Framework the proposed residential use is classified as a "more vulnerable" use that is appropriate in Flood Zone 2.
- 4.15 In weighing up the application of the sequential test a further material consideration is the wider sustainable development aims. The allocation site is located within the Huntingdon Spatial Planning Area which is a focus for growth in both the adopted and emerging new Local Plan. The town is one of the district's largest offering a wide range of services including the local hospital; number of schools and higher education; significant employment areas; a good range of shops; and leisure facilities and is therefore a very suitable location for housing growth. Growth in the town therefore offers the opportunity for development consistent with the sustainable development aims.
- 4.16 The relative merits of developing land in flood zone 2, but benefiting from permanent defences where the actual risk of the site flooding is low (at below a 1 in 1000 year event) and in a highly sustainable settlement, therefore needs to be weighed with the alternative of developing in less sustainable locations, such as the Key Service centres and smaller villages, or the intended greater reliance by the Council on rural exceptions sites and Prior Approvals to make up the housing numbers. The inclusion of allocation HU9 in the submission plan by implication means the Council has found the site to be sequentially preferable to other land in flood zone 1.
- 4.17 Due to its size and relationship to surrounding development the allocation site has not been in active agricultural use for a number of years and this has been limited to horse grazing. However, due to security and animal welfare issues the grazing use has tended to be intermittent and this has not generated sufficient finance for the active management of the site. Residential development with high quality well designed properties will therefore enable the land to be put to a beneficial use with landscaping enhancement for the local area.
- 4.18 Finally, the proposed Modification is prejudicial to the land owners who, as supporters of the Submission Plan, have not had the opportunity to address the flood matters outlined above or to promote the site through participation in the Examination hearing sessions.
- 4.19 In relation to the second reason for the modification that the removal of the allocation reducing the housing provision within the Huntingdon Spatial Planning Area has a neutral impact, this is challenged. Paragraph 4.15 of the Submission Plan states 'The spatial planning areas offer some of the best opportunities for promoting sustainable development in Huntingdonshire and meeting the everyday needs of residents in one place thereby reducing the need to travel'. Consequently the deletion of allocation HU9 and other allocations to be compensated by a greater number of rural exception sites will reduce the



level of growth in a sustainable Spatial Planning Area, which must be a negative impact as opposed to neutral impact.

5.0 Conclusions

- 5.1 The first justification in the Proposed Main Modifications Sustainability Appraisal for the deletion of the site is factually incorrect. The site is not flood zone 3a.
- 5.2 Allocation HU9 has been an element of the emerging plan for more than 5 years and has been through 4 consultation stages with known flood issues, and the Plan was considered to be sound. Consequently, there has been no change of circumstances in flood terms that now justify Modification 20.
- 5.3 The site benefits from flood defences maintained by the Environment Agency. The Environment Agency has previously confirmed the site flooded in 1947 however in 1998 whilst flood water was present on the fields to the east on the other side of the A1123, the Environment Agency do not believe the site was effected. Thus flood defences appear to have functioned as designed and without issue during this event.
- 5.4 A planning application for development that accords with allocation HU9 including 40% affordable units has been submitted to the Council and this is supported by a site specific Flood Risk Assessment and Sustainable Drainage Strategy, which has not been challenged by the Environment Agency or the Lead Local Flood Authority. The FRA includes modelled flood data for the area provided by the Environment Agency and a topographical survey has established the roads surrounding the site provide a raised barrier and it is not considered that flood water from the River Great Ouse would come over these roads and towards the site under any circumstances in either a 1 in 100 year or 1 in 1000 year fluvial flood event. The roads include new highways constructed since the historic 1947 flood event and unlike the Environment Agency defences, which are reliant on maintenance, the roads provide a permanent defence of the land.
- 5.5 Consequently, the actual risk of the allocation site flooding is low, at below a 1 in 1000 year event and under normal circumstances this would mean that the site would be classified as lying within Flood Zone 1.
- 5.6 This assessment is reflected in advice from the Environment Agency when commenting on the adjacent development proposals approved as recently as April 2018, when it was confirmed it was in process of updating mapping to show the site as lying in Flood Zone 1.
- 5.7 For the reasons explained above it is evident there is confusion regarding the risk of flooding at the site and at the time of submitting this representation the Environment Agency has advised it is currently reviewing the flood zone classification for the allocation site HU9 with its flood modelling team.
- 5.8 In weighing up the application of the sequential test a further material consideration is the wider sustainable development aims as the allocation site is located within the Huntingdon Spatial Planning Area, which is a focus for growth. Therefore the relative merits of developing land benefiting from permanent flood defences where the actual risk of the site



flooding is low (at below a 1 in 1000 year event) and in a highly sustainable settlement, should be weighed with the alternative of developing in less sustainable locations, such as the Key Service centres and smaller villages, or the intended greater reliance by the Council on rural exceptions sites and Prior Approvals to make up the housing numbers. The inclusion of allocation HU9 in the submission plan by implication means the Council has found the site to be sequentially preferable to other land in flood zone 1.

- 5.9 The proposed Modification is prejudicial to the land owners who, as supporters of the Submission Plan, have not had the opportunity to address the flood matters outlined above or to promote the site through participation in the Examination hearing sessions.
- 5.10 In relation to the second reason for the modification it is highlighted the deletion of allocation HU9 and other allocations to be compensated by a greater number of rural exception sites will reduce the level of growth in a sustainable Spatial Planning Area, which must be a negative impact, as opposed to the stated neutral impact.



Objection representation in respect of proposed Main Modification 20 to the Huntingdonshire Local Plan to 2036 and the intended deletion of site HU9 for residential development of approximately 30 homes on land at Main Street, Hartford, Huntingdon, PE29 1YA

on behalf of Mr N Price



Prepared by: Martin Page, Planning Consultant

For and on behalf of Brown & Co.

Brown & Co is a leading provider of agency, professional and consultancy services across the whole range of rural, commercial, residential, and agricultural markets.

Date: January 2019.


Reference: P-548P.

1.0 Introduction

1.1 Brown & Co Barfords have been instructed to submit the following Objection on behalf of Mr N Price representing the owners of land at Main Street, Hartford, Huntingdon, PE29 1YA that is allocated for residential development of approximately 30 homes (Site HU9) in the Submission Local Plan and is proposed to be deleted by Modification 20.

2.0 Background

2.1 The allocation site is located on the eastern edge of Huntingdon. To the north of the site is the Owl Way residential estate and to the south west is the property no. 2 Old Houghton Road where planning permission has recently been granted for 3 new dwellings. To the south the site is enclosed by the former West Anglia Training Centre (now in administration). The site is therefore enclosed by built form on three sides. The site is also on the Huntingdon to Cambridge Busway route with 3 services per hour during the day (in either direction) which run along Main Street and there are bus stops with real time information displays 2 minutes' walk from the site. The site is therefore in an accessible location and there are a range of services and facilities available within walking and cycling distance.



Proposed allocation site context.

2.2 The suitability of the site for development was justified in the Sustainability Appraisal on the grounds: The site is greenfield land on the edge of Huntingdon's built-up area and is well screened from the open countryside by a mature tree belt. Access to services and



employment are reasonable with good transport links available to Huntingdon town centre. The site does have flooding constraints and mitigation will be necessary. Access arrangements would need to be resolved to ensure highway safety.

- 2.3 Site allocation HU9 has been a content of the Local Plan for more than 5 years and this has passed through 4 consultation stages:
 - <u>Between May and July 2013</u> a draft Huntingdonshire Local Plan to 2036 (Stage 3) document was published for public consultation. This allocated the site for approximately 25 dwellings to include a mix of property types and sizes. The site was included in the Stage 3 consultation on the grounds 'the site performs well in the sustainability appraisal' and 'it is the last remaining parcel of land along Hartford Road contained within the A1123 and relates well to the existing built-up area'.
 - <u>Between January and March 2015</u> the Council undertook a further targeted public consultation on an updated draft Huntingdonshire Local Plan document. This retained the allocation, though the site area was enlarged to include part of the garden of No. 2 Old Houghton Road and identified a development of approximately 30 dwellings to include a mix of property types and sizes.
 - <u>Between July and August 2017</u> the Council undertook a further public consultation on an updated draft Huntingdonshire Local Plan document. This retained the allocation for a scheme of approximately 30 dwellings to include a mix of property types and sizes.
 - <u>Between December 2017 and February 2018</u> the Council undertook a public consultation on the Proposed Submission Plan.
- 2.4 The allocation has at times included neighbouring land forming part of the garden of the No. 2 Old Houghton Road. However planning permission has been granted for 3 dwellings on this land, most recently as 20th April 2018 (LPA Ref. No. 18/00089/FUL).
- 2.5 A planning application for development that accords with allocation HU9 including 40% affordable units has been submitted to the Council and this is currently under consideration (LPA Ref. No. 18/02239/OUT). This is supported by a site specific Flood Risk Assessment and Sustainable Drainage Strategy, which has not been challenged by the Environment Agency or the Lead Local Flood Authority.

3.0 The Council's explanation for Modification 20

- 3.1 The Proposed Main Modifications Sustainability Appraisal explains 'The removal of this allocation produces a positive impact in terms of removing the possibility of housing development on a site that is situated within flood zone 3a and the climate change allowance zone'.
- 3.2 The Main Modifications Sustainability Appraisal also explains 'The removal of the allocation reduces the certainty of housing provision within the Huntingdon Spatial Planning Area; however, it has a neutral impact overall as the Development Strategy seeks to permit approximately three quarters of all housing development within Spatial Planning Areas'.

4.0 Review of the justification for the deletion of Site HU9

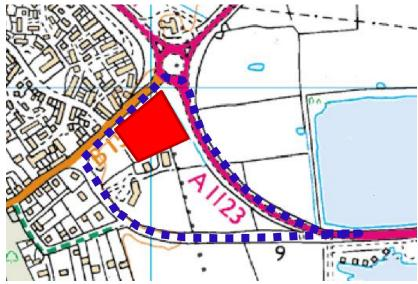
- 4.1 It is highlighted the first justification is factually incorrect. This refers to 'removing the possibility of housing development on a site that is situated within flood zone <u>3a'</u> However, the site is identified to be in flood zone 2, which is sequentially preferable to flood zone 3a.
- 4.2 The first justification is also at odds with the fact site was identified to be flood zone 2 in the Submission Local Plan, which the Council considered to be sound. Paragraph 9.86 of the Submission document states 'The site lies in flood zone 2 and is known to be at risk of surface water flooding so a site specific flood risk assessment will be essential. The site is defended against flooding by the raised roads near the northwestern and northeastern boundaries and by Environment Agency defences to the south. There is also a risk from surface water flooding, which is greatest in northern and eastern areas. The floor levels of dwellings should be raised above the maximum 1 in 100 year flood level taking account of climate change. A detailed explanation of flood risk management and mitigation measures will be required which should include provision of flood resilient structures. A flood response emergency plan should also be produced.'
- 4.3 Further, to aid the preparation of the Local Plan the Council prepared a 'Huntingdonshire Local Plan to 2036: Sequential test for flood risk'. This documents the sequential and exception tests for flood risk that were undertaken to inform site allocations in the Submission Local Plan. The assessment concludes that despite meeting the housing requirement, it was considered worthwhile to assess additional sites to increase flexibility of supply, and to take advantage of specific regeneration opportunities. The document includes allocation HU9, where it notes the use of the sequential approach is limited due to the site being located entirely within Flood Zone 2; therefore any Highly Vulnerable development placed within Flood Zone 2 will be required to pass the Exception Test. Safe access and egress is not considered an issue, although climate change may increase the extent of surface water and fluvial flooding in the future and have the potential to affect routes.
- 4.4 It is acknowledged the National Planning Policy Framework states the aim is to steer new development to areas with the lowest probability of flooding. However, in preparing the Plan the Council has had regard to the Framework and the allocation has been an element of the emerging plan for more than 5 years and has been through 4 consultation stages, and the Plan was considered to be sound. Consequently, there has been no change of circumstances in flood terms that now justify Modification 20.
- 4.5 The Planning Policy Guidance clarifies the Environment Agency Planning Flood Maps are the starting point for the sequential approach and the Flood Maps identify allocation site HU9 to be primarily within defended Flood Zone 3a, with small areas in the northern part of the site being in Flood Zone 2. The Huntingdonshire Strategic Flood Risk Assessment published in June 2017 is a level 1 and level 2 assessment that refines information on river and sea flooding risk shown on the Environment Agency's Flood Map for Planning. The Strategic Flood Risk Assessment concludes that allocation HU9 lies entirely in Flood Zone 2, with none of the site or surrounding land being classified as defended Flood Zone 3. The Assessment takes no account of the defences to the site provided by the Houghton flood defence bank that is maintained by the Environment Agency and encloses the village of



Houghton around its southern edge, extending westerly along the southern side of the Huntingdon Road (A1123) to the Old Houghton Road. The defences include measures to prevent the backflow of flood water north along the drains in the area including that running beneath Old Houghton Road and along the western side of the A1123 in the vicinity of the site. The defences are intended to provide a 1% AEP standard of protection.

- 4.6 It is highlighted that the Level 2 Detailed Site Assessment for the Main Street allocation produced (FLO/03) states 'There are no flood defences at this site' and this is clearly an error.
- 4.7 The Environment Agency have previously confirmed that the site flooded in 1947 however in 1998 whilst flood water was present on the fields to the east on the other side of the A1123, the Environment Agency do not believe the site was effected thus defences appear to have functioned as designed and without issue during this event.
- 4.8 The Environment Agency Flood Map is currently based upon model data from 2016, whereas the Strategic Flood Risk Assessment was produced in 2017 using updated modelling and therefore is considered to supersede the Environment Agency Flood Map, thus the site is identified to be Flood Zone 2, not defended Flood Zone 3. The Flood Zone 2 classification in the Strategic Flood Risk Assessment is believed to be solely due to flooding having historically occurred at the site in 1947.
- 4.9 The Strategic Flood Risk Assessment states the Level 2 assessment is not intended to replace site-specific FRAs and the Framework clarifies local planning authorities should only consider development in flood risk areas appropriate where informed by a site-specific flood risk assessment. To accompany the current planning application the landowners have commissioned a Flood Risk Assessment and Sustainable Drainage Strategy and this is attached – see Appendix A. In preparing the Assessment the Environment Agency has supplied modelled flood data for the area and the node applicable to the site identifies the 1 in 100 year flood level is 9.06 metres AOD and 1 in 1000 year flood level 9.37m AOD. The topographical survey has established the roads surrounding the site provide a raised barrier of a minimum level of about 9.5 metres AOD which is more than 400mm above the modelled 1 in 100 year flood level and about 150mm above the modelled 1 in 1000 year water level. As such it is not considered that flood water from the River Great Ouse would come over these roads and towards the site under any circumstances in either a 1 in 100 year or 1 in 1000 year fluvial flood event. The roads include new highways constructed since the historic 1947 flood event and unlike the Environment Agency defences, which are reliant on maintenance, the roads provide a permanent defence of the land.





Raised roads above the 1in 1000 year flood level identified by blue dots.

- 4.10 Given that the site would not flood during the 1 in 1000 year event due to the raised road embankments surrounding the site it would clearly not flood in a 1 in 100 year plus 65% climate change event where the water level is lower. Indeed the Strategic Flood Risk Assessment mapping, which included 23%, 35% and 65% allowances for climate change on a 1 in 100 year event shows that the site remained dry during all of these event.
- 4.11 Consequently, the actual risk of the allocation site flooding is low, at below a 1 in 1000 year event and under normal circumstances this would mean that the site would be classified as lying within Flood Zone 1. This is reflected in advice from the Environment Agency when commenting on the adjacent development proposals (para 2.4 above refers) when it was confirmed it was in process of updating mapping to show the site as lying in Flood Zone 1 *see Appendix B*. It is understood the Environment Agency has subsequently found some issues with its most recent modelling, and has therefore suspended the use of this model whilst these issues are investigated further and resolved. As such it has temporarily reverted to the use of an older version of the Flood Map for Planning.
- 4.12 It is clear there is a degree of conflict between flood related sources of information for the site, which is causing confusion as to how the site should be classified. The Environment Agency Flood Map for Planning until very recently (earlier in 2018) showed the allocation site as Flood Zone 2. However the currently available Environment Agency Flood Map for Planning shows the allocation site as defended flood zone 3a. The 2017 Huntingdonshire District Council Strategic Flood Risk Assessment Flood Zone mapping also indicates the site lies in Flood Zone 2. However, the Environment Agency flood level data and the topographical survey support that allocation site HU9 should be zone 1 and this is reflected in revised modelling being prepared by the Environment Agency. In light of the additional information that has been provided in connection with the planning application and subsequent exchanges, the Environment Agency has advised it is currently reviewing the flood zone for the allocation site HU9 with its flood modelling team.
- 4.13 It is clearly a material consideration in relation to the Sequential Test that the Environment Agency have previously indicated that when their latest modelling is finalised and released the site will likely be reclassified as Flood Zone 1, thus at a low risk of flooding from fluvial



and tidal sources, and in a zone in which the Sequential Test would be automatically passed.

- 4.14 Even if the Strategic Flood Risk Assessment flood zone 2 is given weight, due regard should be given to the defences identified above that effectively put the site in flood zone 1 according to the National Planning Policy Framework classification and the reliance on the Strategic Flood Risk Assessment, which takes no account of defences, is inappropriate. It is further highlighted that under the National Planning Policy Framework the proposed residential use is classified as a "more vulnerable" use that is appropriate in Flood Zone 2.
- 4.15 In weighing up the application of the sequential test a further material consideration is the wider sustainable development aims. The allocation site is located within the Huntingdon Spatial Planning Area which is a focus for growth in both the adopted and emerging new Local Plan. The town is one of the district's largest offering a wide range of services including the local hospital; number of schools and higher education; significant employment areas; a good range of shops; and leisure facilities and is therefore a very suitable location for housing growth. Growth in the town therefore offers the opportunity for development consistent with the sustainable development aims.
- 4.16 The relative merits of developing land in flood zone 2, but benefiting from permanent defences where the actual risk of the site flooding is low (at below a 1 in 1000 year event) and in a highly sustainable settlement, therefore needs to be weighed with the alternative of developing in less sustainable locations, such as the Key Service centres and smaller villages, or the intended greater reliance by the Council on rural exceptions sites and Prior Approvals to make up the housing numbers. The inclusion of allocation HU9 in the submission plan by implication means the Council has found the site to be sequentially preferable to other land in flood zone 1.
- 4.17 Due to its size and relationship to surrounding development the allocation site has not been in active agricultural use for a number of years and this has been limited to horse grazing. However, due to security and animal welfare issues the grazing use has tended to be intermittent and this has not generated sufficient finance for the active management of the site. Residential development with high quality well designed properties will therefore enable the land to be put to a beneficial use with landscaping enhancement for the local area.
- 4.18 Finally, the proposed Modification is prejudicial to the land owners who, as supporters of the Submission Plan, have not had the opportunity to address the flood matters outlined above or to promote the site through participation in the Examination hearing sessions.
- 4.19 In relation to the second reason for the modification that the removal of the allocation reducing the housing provision within the Huntingdon Spatial Planning Area has a neutral impact, this is challenged. Paragraph 4.15 of the Submission Plan states 'The spatial planning areas offer some of the best opportunities for promoting sustainable development in Huntingdonshire and meeting the everyday needs of residents in one place thereby reducing the need to travel'. Consequently the deletion of allocation HU9 and other allocations to be compensated by a greater number of rural exception sites will reduce the



level of growth in a sustainable Spatial Planning Area, which must be a negative impact as opposed to neutral impact.

5.0 Conclusions

- 5.1 The first justification in the Proposed Main Modifications Sustainability Appraisal for the deletion of the site is factually incorrect. The site is not flood zone 3a.
- 5.2 Allocation HU9 has been an element of the emerging plan for more than 5 years and has been through 4 consultation stages with known flood issues, and the Plan was considered to be sound. Consequently, there has been no change of circumstances in flood terms that now justify Modification 20.
- 5.3 The site benefits from flood defences maintained by the Environment Agency. The Environment Agency has previously confirmed the site flooded in 1947 however in 1998 whilst flood water was present on the fields to the east on the other side of the A1123, the Environment Agency do not believe the site was effected. Thus flood defences appear to have functioned as designed and without issue during this event.
- 5.4 A planning application for development that accords with allocation HU9 including 40% affordable units has been submitted to the Council and this is supported by a site specific Flood Risk Assessment and Sustainable Drainage Strategy, which has not been challenged by the Environment Agency or the Lead Local Flood Authority. The FRA includes modelled flood data for the area provided by the Environment Agency and a topographical survey has established the roads surrounding the site provide a raised barrier and it is not considered that flood water from the River Great Ouse would come over these roads and towards the site under any circumstances in either a 1 in 100 year or 1 in 1000 year fluvial flood event. The roads include new highways constructed since the historic 1947 flood event and unlike the Environment Agency defences, which are reliant on maintenance, the roads provide a permanent defence of the land.
- 5.5 Consequently, the actual risk of the allocation site flooding is low, at below a 1 in 1000 year event and under normal circumstances this would mean that the site would be classified as lying within Flood Zone 1.
- 5.6 This assessment is reflected in advice from the Environment Agency when commenting on the adjacent development proposals approved as recently as April 2018, when it was confirmed it was in process of updating mapping to show the site as lying in Flood Zone 1.
- 5.7 For the reasons explained above it is evident there is confusion regarding the risk of flooding at the site and at the time of submitting this representation the Environment Agency has advised it is currently reviewing the flood zone classification for the allocation site HU9 with its flood modelling team.
- 5.8 In weighing up the application of the sequential test a further material consideration is the wider sustainable development aims as the allocation site is located within the Huntingdon Spatial Planning Area, which is a focus for growth. Therefore the relative merits of developing land benefiting from permanent flood defences where the actual risk of the site



flooding is low (at below a 1 in 1000 year event) and in a highly sustainable settlement, should be weighed with the alternative of developing in less sustainable locations, such as the Key Service centres and smaller villages, or the intended greater reliance by the Council on rural exceptions sites and Prior Approvals to make up the housing numbers. The inclusion of allocation HU9 in the submission plan by implication means the Council has found the site to be sequentially preferable to other land in flood zone 1.

- 5.9 The proposed Modification is prejudicial to the land owners who, as supporters of the Submission Plan, have not had the opportunity to address the flood matters outlined above or to promote the site through participation in the Examination hearing sessions.
- 5.10 In relation to the second reason for the modification it is highlighted the deletion of allocation HU9 and other allocations to be compensated by a greater number of rural exception sites will reduce the level of growth in a sustainable Spatial Planning Area, which must be a negative impact, as opposed to the stated neutral impact.

APPENDIX A



ENGINEERING

Flood Risk Assessment & Sustainable Drainage Strategy for the Proposed Development of 27 Residential Dwellings on Land Off Main Street, Hartford

Contents

- 1 Introduction
- 2 Site Description
- 3 Sources of Potential Flood Risk
- 4 The Proposal
- 6 Sustainable Drainage Strategy
- 6 Assessment
- 7 Conclusion

Appendices

- 1 Site Location Plan
- 2 Environment Agency Flood Map for Planning
- 3 Strategic Flood Risk Assessment Mapping Flood Zones
- 4 Strategic Flood Risk Assessment Mapping Climate Change
- 5 Environment Agency Modelled and Historical Flood Data
- 6 Topographic Survey of the Site and Surrounding Road Network
- 7 Indicative Site Layout
- 8 Indicative Drainage Layout
- 9 Micro Drainage Calculations: Infiltration Discharge
- 10 Micro Drainage Calculations: Greenfield Run Off Rate
- 11 Micro Drainage Calculations: Positive Discharge

1506 - FRA & DS Aug 2018

MTC Engineering (Cambridge) Ltd.

Flood Risk Assessment & Sustainable Drainage Strategy for the Proposed Development of 27 Residential Dwellings on Land Off Main Street, Hartford

1 Introduction

- 1.1 MTC Engineering (Cambridge) Limited has been asked to provide a Flood Risk Assessment and Sustainable Drainage Strategy in respect of the proposed residential redevelopment of approximately 1.2Ha of land off Main Street, Hartford, on behalf of Messrs. N Price and E Howson.
- 1.2 This Flood Risk Assessment and Sustainable Drainage Strategy is based on the following information:-
- 1.2.1 Site survey by ASC Surveys Limited.
- 1.2.2 Environment Agency Modelled and Historical Flooding Data;
- 1.2.3 Huntingdonshire District Council Strategic Flood Risk Assessment;
- 1.2.4 Proposed Site Layout by Brown & Co;
- 1.2.5 Cambridgeshire County Council Surface Water Drainage Guidance for Developers;
- 1.2.6 British Geological Survey information.
- 1506 FRA & DS Aug 2018 1

- 1.3 All the comments and opinions contained in this report including any conclusions are based on the information available to MTC Engineering (Cambridge) Ltd. during our investigations. The conclusions drawn could therefore differ if the information is found to be inaccurate, incomplete or misleading. MTC Engineering (Cambridge) Ltd. accept no liability should this prove to be the case, nor if additional information exists or becomes available with respect to this site.
- 1.4 MTC Engineering (Cambridge) Ltd. makes no representation whatsoever concerning the legal significance of its findings or any other matters referred to in the following report. Except as otherwise requested by the client, MTC Engineering (Cambridge) Ltd. are not obliged and disclaim any obligation to update the report for events taking place after the Assessment was undertaken.
- 1.5 This report is a Flood Risk Assessment and Sustainable Drainage Strategy relating to flooding and drainage issues associated with the proposed development. The information presented and conclusions drawn are based on statistical data and are for guidance purposes only. This report provides no guarantee against flooding of the study site or elsewhere, nor as to the absolute accuracy of water levels, flow rates and associated probabilities quoted.

2 Site Description

- 2.1 The Site is located on the southeastern side of Main Street (the B1514) and western side of the A1123, in eastern Hartford.
- 2.2 The site is approximately square in shape, occupies an area of approximately 1.2Ha and is currently occupied by an agricultural field. It is allocated for the development of approximately 30 homes (HU 9) in Huntingdonshire's Local Plan to 2036: Proposed Submission 2017.
- 2.3 To the northwest the site is bound by Main Street, past which lies residential development off Owl Way. Main Street is generally about a metre or so higher than the northern part of the site, with the lowest section of Main Road present on the stretch between the roundabout junction with the A1123 at the northern corner of the site and junction with Old Huntingdon Road to the west of the site being 9.8 metres above Ordnance Datum (AOD) at the location of the existing site access. The majority of Main Road this stretch of Main Road is at levels of between 10 and 10.5 metres AOD.
- 2.4 To the northeast the site is bound by the A1123, past which lies open agricultural land and also Hartford Lake which is about 300 metres east of the site. The A1123 is again embanked above adjacent land, falling from a level of almost 11 metres AOD at the junction with Main Street at the northern corner of the site to a level of about 9.6 metres AOD at the junction with Old Houghton Road (now a cycleway/bus route only) to the southeast of the site.
- 2.5 To the south and east of the site lies number 2 Houghton Road and a training centre which are on the northern/eastern side of Old Houghton Road, along with some further agricultural land. West past Old Houghton Road lies existing residential development off The Grove, with the main body of Hartford lying to the west of the site. South past Houghton Road lies some agricultural land and then the River Great Ouse which flows in an easterly direction approximately 300 metres south of the site.

- 2.6 Old Houghton Road runs in a southerly direction from Main Street then easterly direction to the A1123, although the eastern part of Old Houghton Road in now only used as a bus route and cycleway. The southern section of Old Houghton Road is at a level of about 9.5 metres AOD, although there is a bank along the northern side of the majority of this section to levels of about 10.3 metres. Old Houghton Road then rises in a northerly direction to levels of about 10.7 metres at the junction with Main Street.
- 2.7 As such Main Street, the A1123, and Old Houghton Road form a continuous embankment to a minimum level of about 9.5 metre AOD around the triangle of land made up of the site, number 2 Old Houghton Road, the training centre, and other agricultural land, with the majority of this land being at a slightly lower level than these roads.
- 2.8 The site itself falls in a southeasterly direction from levels of above 9 metres AOD in the northern area adjacent to Main Road to levels of about 8.6/8.7 metres AOD along the southeastern boundary.
- 2.9 A small drain runs along the northeastern boundary of the site in a southerly direction, having flowed beneath Hartford Road through a 450mm culvert. This drain then flows through a short length of dual pipe (about 600mm diameter) at the eastern corner of the site, then continues southeast along the southern side of the A1123 before flowing east beneath the A1123/Old Houghton Road through a dual 600mm pipe. Environment Agency defences located at the downstream side of this outfall prevent backflow of flood water in a northerly direction along this drain towards the site.
- 2.10 There is a small pond in the eastern corner of the site, which is thought to be in continuity with ground water levels and created for agricultural use. Whilst there are a few other small drains present in the vicinity of the site these are located outside of the triangle of roads surrounding the site.
- 2.11 There are no further surface water features of note in the vicinity of the site.

2.12 British Geological Survey Mapping indicates that the bedrock geology underlying the site is the Oxford Clay formation, with a superficial geology of river terrace deposits of sand and gravel also present.

3 Sources of Potential Flood Risk

- 3.1 In accordance with The National Planning Policy Framework all forms of flood risk need to be considered in relation to any development.
- 3.2 The first form of flood risk to be considered in respect of The National Planning Policy Framework is fluvial flooding.
- 3.3 The River Great Ouse which flows in an easterly direction approximately 300m south of the site is the only significant source of fluvial flood risk to the site, with the Environment Agency Flood Map for Planning (Appendix 2) indicating that the site lies primarily within defended Flood Zone 3a but with small areas in the northern part of the site being in Flood Zone 2.
- 3.4 The Huntingdonshire District Council Strategic Flood Risk Assessment map (Appendix 3) however indicates that the site lies entirely in Flood Zone 2 with none of the site or surrounding land being classified as defended Flood Zone 3.
- 3.5 The Environment Agency Flood Map is currently based upon model data from 2016, whereas the Strategic Flood Risk Assessment was produced in 2017 using updated modelling and therefore being the most recent available source of flood data is considered to supersede the Environment Agency Flood Map, thus it is considered that the site is classified as Flood Zone 2 not defended Flood Zone 3.
- 3.6 The Strategic Flood Risk Assessment also provides mapping of a 1 in 100 year event with 'central' 25%, 'higher central' 35% and 'upper end' allowances for climate change, as provided in Appendix 4. This mapping shows that the site would remain dry in all of the above events, thus is considered to be at a low risk of flooding during a 1 in 100 year event even with allowance for climate change.
- 3.7 The Environment Agency have supplied modelled flood data for the area, a copy of which is provided in Appendix 5.
- 1506 FRA & DS Aug 2018

6

- 3.8 The node applicable to the site is node EA052349LO0117 at which the 1 in 100 year flood level is 9.06 metres AOD and 1 in 1000 year flood level 9.37m AOD, with the flows at these levels being 99.56 cumecs and 103.84 cumecs respectively.
- 3.9 As can be seen from the survey of the roads surrounding the site (Appendix 5) these provide a raised barrier of a minimum level of about 9.5 metres AOD which is more than 400mm above the modelled 1 in 100 year flood level and about 150mm above the modelled 1 in 1000 year water level.
- 3.10 As such it is not considered that flood water from the River Great Ouse would come over these roads and towards the site under any circumstances in either a 1 in 100 year or 1 in 1000 year fluvial flood event.
- 3.11 Current modelled climate change allowances have not been modelled by the Environment Agency, with the only modelled climate change water level being 9.17m AOD based upon 20% climate change, where the modelled flow was 100.02 cumecs. As the 1 in 100 year flow was 99.56 cumecs, which indicates a flow increase of 0.023 cumecs per % climate change.
- 3.12 As such even in the maximum 65% climate change flood event that requires consideration under current guidelines flows in a 1 in 100 year event would increase by approximately 1.5 cumecs to 101.06 cumecs. As such they would remain more than 2.5 cumecs below the 1 in 1000 year flow that has been modelled, and thus the 1 in 100 year plus 65% climate change water level would be less than the 1 in 1000 year water level of 9.37m AOD.
- 3.13 Given that the site would not flood during the 1 in 1000 year event due to the raised road embankments surrounding the site it would clearly not flood in a 1 in 100 year plus 65% climate change event where the water level is lower. As such the Strategic Flood Risk Assessment mapping which shows that the site would remain dry during a 1 in 100 year plus climate change event is considered to be correct.

7

- 3.14 It should be noted that whilst Environment Agency defences in the area terminate at the eastern end of Old Houghton Road, defences include measures to prevent the backflow of flood water north along the drains in the area including that running beneath Old Houghton Road and along the western side of the A1123 in the vicinity of the site.
- 3.15 As such unless this defence failed flood water would not come back up this watercourse towards the site, thus given the level of adjacent roads protecting the site from flood water coming across land it is considered that the site is fully protected against fluvial flooding from the River Great Ouse in 1 in 100 year, 1 in 100 year plus climate change and 1 in 1000 year flood events.
- 3.16 In the unlikely event that the Environment Agency defence failed and allowed water to flow northwards along the drain running along the western side of the A1123 during a fluvial flood event this would be a slow process due to the twin 600mm pipes restricting the flow capacity, with water gradually beginning to pond in the land to the north of the A1123. Lower lying areas adjacent to the drain would be effected first, with ponding gradually spreading northwards through this triangle of land towards the site.
- 3.17 It is unlikely that water levels in this area of flood plain would actually reach same level as water levels in the Great Ouse Channel under any circumstances, although even if this were to occur during a 1 in 100 year event the northern section of the site would remain dry, whilst the southeastern section would be subject to shallow ponding to a depth of up to about 300mm in the majority of the southern area. During a 1 in 1000 year event the northwestern area of the site would remain dry, with the water level in the southern part being a maximum depth of about 600mm
- 3.18 The Environment Agency have previously confirmed that the site flooded in 1947 however in 1998 whilst flood water was present on the fields to the west on the other side of the A1123 the Environment Agency do not believe the site was effected thus defences appear to have functioned as designed and without issue during this event.

- 3.19 The only other fluvial flood risk to the site comes from the small drain along the eastern boundary of the site with the worst case flood risk involving a blockage of either the channel itself or the culvert at the eastern edge of the site.
- 3.20 During any such event water would simply flow south past the blockage before rejoining the drain channel downstream, with the only anticipated impact being a little bit of surface water flooding occurring in the vicinity of the blockage.
- 3.21 Overall it is considered that the risk of fluvial flooding to the site is low with the only significant risk of flooding to the site coming from the potential failure of Environment Agency defences allowing flow in a northerly direction up the drain adjacent to the site. This would result in a gradual filling of the basin formed by the triangle of roads surrounding the site, with the higher parts of the site remaining dry and lower parts possibly subjected to shallow ponding.
- 3.22 The second source of flood risk to be considered in accordance with The National Planning Policy Framework is flooding from the sea.
- 3.23 This site is well inland and with existing ground levels in the order of 9 metres AOD is considered to be at a low risk of flooding from the sea.
- 3.24 The third form of flood risk to be considered in respect of The National Planning Policy Framework is flooding from land.
- 3.25 Intense rainfall, often of short duration, that is unable to soak into the ground or enter drainage systems can quickly run off land and result in local flooding. In developed areas, this flood water can be polluted with domestic sewage with foul sewer surcharge and overflow. Local topography and built form can have a strong influence on the direction and depth of flow. The design of development down to a micro level can influence or exacerbate this. Overland flow paths need to be taken into account in development to minimise the risk of flooding from overland flow.

- 3.26 The A1123 and Old Houghton Road provide embanked barriers against any overland flow coming towards the site from the east, south, or west.
- 3.27 Overland flow could potentially come southeast onto Main Street from the residential development to the north, however much of this area is garden space rather than impermeable hence overland flows are less likely to develop, whilst any flows that did develop would likely either enter highway drainage systems or be channeled along the local road network by raised kerbs.
- 3.28 In the event that any overland flow did come onto the site from Main Road this would likely be at the low point in Main Road at the existing site access, and any such flow would simply be across the site in a southeasterly direction and into the drain along the eastern boundary of the site without having a significant impact upon the site, other than the potential forming of shallow ponding at low spots on the site such as at the existing pond in the southeastern corner of the site.
- 3.29 The surface water flood map shows that the only area of ponding that may occur on the site in a 'high risk' 1 in 30 year event being an extremely small area of shallow flooding in the southeastern corner of the site at the low spot/pond.
- 3.30 In a 'medium risk' 1 in 100 year event the extent of flooding would be a little greater in the southeastern area of the site, however other than at the existing pond the depth of water would remain below 300mm.
- 3.31 In a 'low risk' 1 in 1000 year event the extent of flooding would again increase, with comparison of flood extents and levels on the site survey indicating a ponded water level of approximately 8.9m AOD.
- 3.32 As such the overall the majority of the site is considered to be at only a low or very low risk of flooding from surface water, however adequate steps will be taken to ensure that the proposed development is adequately protected against any potential risk of surface water flooding as detailed in Section 4.
- 1506 FRA & DS Aug 2018 10

- 3.33 The fourth form of flood risk to be considered in accordance with The National Planning Policy Framework is flooding from rising groundwater.
- 3.34 Groundwater flooding occurs when water levels in the ground rise above surface elevations. It is most likely to occur in low lying areas underlain by permeable rocks (aquifers). These may be extensive, regional aquifers, such as chalk or sandstone, or may be localised sands and river gravels in valley bottoms underlain by less permeable rocks. Water levels below the ground rise during wet winter months, and fall again in the summer as water flows out into rivers. In very wet winters, rising water levels may lead to the flooding of normally dry land.
- 3.35 Geological Mapping indicates that the site is underlain by a bedrock geology of clay which would not have a water table, however a perched water table may be present in the overlying superficial geology of sand and gravels.
- 3.36 Based upon the pond in the eastern corner of the site which is likely to be in continuity with ground water levels this indicates a water level of about 7.7 metres at the site at the time of survey, which is about a metre below most site levels.
- 3.37 Under normal circumstances it is anticipated that any outflow of groundwater would be directly to the River Great Ouse or result in the development of spring lines in the lower lying land to the south of Old Houghton Road.
- 3.38 During a fluvial flood event on the River Great Ouse however it is possible that ground water levels would rise at the site and it is possible that some outflow could occur, however the impact upon the site would be less than that which would occur in the event that Environment Agency defences failed during a 1 in 100 year plus climate change fluvial flood event or 1 in 1000 year flood event, whilst there was no recorded groundwater flooding occurring at the site during the 1998 event when water was present in surrounding fields.

- 3.39 The fifth form of flood risk to be considered in accordance with the National Planning Policy Framework is the risk of flooding from blocked, overloaded, or burst sewers and water mains.
- 3.40 Should any sewer or water main block, become overloaded, or burst on Main Road any water which came on to the site would likely do so in the vicinity of the existing access, and would simply flow across the site in a south easterly direction and into the drain along the eastern boundary of the site without having a significant impact upon the site.
- 3.41 The last form of flood risk to be considered in accordance with the National Planning Policy Framework is flooding from reservoirs, canals or other artificial sources.
- 3.42 Grafham Water lies about 11km southwest of the site, and should its dam burst water would flood down Diddington Brook to the River Great Ouse where it would occupy much of the flood plain of the River Great Ouse both upstream and downstream of this point.
- 3.43 Environment Agency mapping indicates that the flood extent in such an event would be similar to a 1 in 100 year fluvial flood event on the River Great Ouse in the vicinity of the site, however makes no allowance for defences and it is anticipated that the fluvial defences and raised roads in the vicinity of the site would ensure that the site remained dry during any such event.
- 3.44 Further to the above Grafham Water is owned and maintained by Anglian Water Services Ltd, thus it is anticipated that the dam will remain well maintained and its risk of failure is low.
- 3.45 There are no further artificial sources of flood risk to the site and the overall risk of flooding to the site from artificial sources is considered to be low.

4 The Proposal

- 4.1 The proposal involves the outline Planning Application for the residential development of the site with 27 dwellings, as shown by the indicative site layout provided in Appendix 7.
- 4.2 Overall it is considered that the flood risk to the site by any means is low, with the site being defended against flooding by the surrounding embankments. Even in the event that Environment Agency measures to prevent backflow were to fail, flow beneath these embankments would be restricted by the twin 600mm culvert, and it is anticipated that water levels that would occur on site would remain significantly below water levels in the main River Great Ouse channel.
- 4.3 Therefore the minimum finished floor level of all dwellings will be set at above 9.37 metres AOD which is equivalent to the 1 in 1000 year water level on the River Great Ouse channel which is higher than the 1 in 100 year plus 65% climate change water level and higher than any water level likely to develop on site under any circumstances.
- 4.4 It is not considered that any further flood resistant or resilient construction is required at the site.
- 4.5 The raised floor levels will ensure that the proposed dwellings are adequately protected against flooding from any other potential source including flooding from surface water where the maximum water level anticipated during a 1 in 1000 year event is approximately 8.9m AOD.
- 4.6 The superficial geology will likely provide acceptable infiltration rates for infiltration systems to be used as a means of drainage at the proposed development. Infiltration testing in accordance with BRE 365 will therefore take place to fully determine infiltration rates once outline planning permission has been granted and if acceptable infiltration rates are achieved then all surface water discharge from the development will be to infiltration systems designed in accordance with CIRIA Report 156.

- 4.7 In the event that either acceptable infiltration rates are not achieved or groundwater levels are too high to allow infiltration drainage to be used then surface water drainage will be via a positive system discharging to the adjacent ditch system running along the eastern boundary of the site, with discharge rates restricted to a maximum discharge rate of 2.0 liters per second during all events up to and including a 1 in 100 year plus 40% climate change event.
- 4.8 The outline Surface Water Drainage Strategy detailed in Section 5 has therefore been developed in compliance with all current relevant local and national guidance, with full detailed drainage design to be completed in line with this strategy and submitted for approval at the detailed design phase once outline planning permission is granted.
- 4.9 Foul drainage from the proposed development will either be to the existing foul sewerage network, via a pumped system if necessary, or to a package treatment plant discharging to the adjacent drain with all necessary discharge consents/permits obtained from relevant bodies such as the Environment Agency.

5 Sustainable Drainage Strategy

5.1 **Point of Discharge and Discharge Rate**

- 5.1.1 In line with the Drainage Hierarchy, surface water should be discharged to the ground via infiltration systems where feasible. Whilst the site is underlain by a bedrock sandstone geology which is largely permeable, the superficial geology is a much lower permeability geology in which infiltration systems are unlikely to prove feasible.
- 5.1.2 Infiltration testing in line with BRE365 will however be carried out once conditional planning permission has been granted, and if acceptable rates obtained then all surface water from the proposed development will be drained via infiltration systems.
- 5.1.3 $5x10^{-6}$ m/s is generally considered the lowest rate at which infiltration systems provide an acceptable means of surface water discharge, thus if rates below this are obtained during testing then the second preferable method of discharge in line with the Drainage Hierarchy is discharge to a surface watercourse.
- 5.1.4 If acceptable infiltration rates are not achieved and a positive discharge solution is required then discharge will be to the watercourse along the northeastern boundary of the site, with post development discharge rates will be restricted to a maximum discharge rate of 2.0 l/s during all rainfall events up to and including a 1 in 100 year plus 40% climate change event.
- 5.1.5 As such regardless of the infiltration rates obtained during testing the proposed development can be drained in line with rather the first or second method required by the Drainage Hierarchy.
- 5.1.6 It is therefore considered appropriate to require full detailed infiltration testing at the detailed design phase rather than current planning application stage, with this information to be secured by planning condition.

5.2 Drainage Areas and Attenuation Volumes

- 5.2.1 An indicative drainage area plan is provided in Appendix 8, which shows that the total post development roof area of the new buildings is anticipated to be approximately 2,020m², with approximately 2,130m² of shared access and parking areas, and 980m² of road areas. As such the total post development drained area will be approximately 0.513Ha in total.
- 5.2.2 Based upon the minimum feasible infiltration rate of 5×10^{-6} m/s (0.018m/hr), the Micro Drainage calculations (Appendix 9) indicate that a base depth of 320mm beneath the parking areas and access areas to be permeably surfaced (with 30% void space) would be sufficient to accommodate run off from the 0.415Ha area roof and permeable accesses/parking areas during a 1 in 100 year plus 40% climate change event. Alternatively dependent upon the final detailed design the base thickness of the paving may be reduced, with cellular units such as aquacell instead used beneath some areas.
- 5.2.3 Infiltration calculations also indicate that the adoptable highway area (for which the Local Highway Authority are unlikely to accept permeable paving) could be successfully drained by an infiltration basin with a base are of 61.5m² and area of 190.5m² as shown on the indicative drainage layout in Appendix 8.
- 5.2.4 As such should an infiltration rate of 5×10^{-6} m/s be achieved during testing be achieved then the full post development drained area can be drained by infiltration. Should a rate higher than 5×10^{-6} m/s be achieved during testing then a reduced area/depth pond could be provided when detailed design takes place, thus the indicative pond shown is considered the worst case in terms of land take, and the base depth to permeable paving is considered to be worst case.
- 5.2.5 In the event that following testing rates are less than 5×10^{-6} m/s and a positive discharge is required, the Micro Drainage Calculations provided in Appendix 10 show that the QBAR greenfield discharge rate from this area is 1.3 litres per second (l/s), with the 1 in 1, 1 in 30, and 1 in 100 year discharge rates being 1.11/s, 3.21/s and 4.71/s respectively.
- 1506 FRA & DS Aug 2018

- 5.2.6 Sewers for Adoption 7th Edition indicates that the minimum diameter flow control generally accepted by undertakes is 75mm. The lowest discharge rate that can be feasibly achieved using such a flow control is 2 l/s, thus discharge from the post development site would be restricted to a maximum of 2 l/s during all rainfall events upto and including a 1 in 100 year plus 40% climate change event.
- 5.2.7 Whist 2 l/s is slightly above greenfield discharge rates, it is less than two thirds the existing 1 in 30 year greenfield rate and less than half the 1 in 100 year greenfield rate. As such the flow restriction proposed will reduce flows during more extreme rainfall events when surrounding drainage infrastructure is closest to capacity thereby providing a benefit in extreme events and reducing the downstream risk of flooding in these events.
- 5.2.8 The Micro Drainage calculations provided in Appendix 11 indicate that to attenuate discharge from the full post redevelopment area of 0.513Ha to 2.0l/s during a 1 in 100 year plus 40% climate change event will require an attenuation volume of about 347m³.
- 5.2.9 The pond shown on the indicative drainage layout provided in Appendix 11 will provide approximately 63m³ of attenuation, whilst assuming a base thickness of 300mm to the permeable paving area with 30% void space would provide a further 192m³ of attenuation. The remaining 93m³ of attenuation required will be provided by using 250m² of cellular storage beneath shared/private driveway areas that are permeably surfaced, which based upon aquacell units with 0.4m depth and 95% void space would provide 95m³ of attenuation. As such the attenuation required can be comfortable accommodated at the proposed development.
- 5.2.10 The outline calculations provided clearly demonstrate that post development surface water discharge will either be to infiltration if suitable rates are obtained during testing or can be restricted to a maximum rate of 2.0l/s during all events up to and including a 1 in 100 year plus 40% climate change rainfall event.

5.2.11 Full detailed design of the surface water drainage and attenuation systems will therefore only take place once planning approval has been granted and the layout finalized, and will be submitted for approval at the conditional discharge stage.

5.3 SuDS Systems Proposed at Development

- 5.3.1 Living/green roof systems are a preferred SuDS technique, given that they are a flood reduction measure, reduce pollution through filtration, and provide a landscape and wildlife benefit. In this instance however living roofs will not prove feasible, firstly as the dwellings are likely to have pitched roofs and secondly as maintenance requirements are onerous for single dwelling owners.
- 5.3.2 Water re-use systems such as rainwater harvesting and water butts that would allow rainwater to be re-used for purposed such as irrigation may be provided at the development. This will however only be confirmed at the detailed design stage, whilst any storage provided within such systems (which would overflow to the main surface water drainage network) will not be counted towards that required to accommodate the design rainfall event as such system may be full at the time the rainfall event occurs.
- 5.3.3 Basins and ponds are considered preferred SuDS features as they provide both a flood and pollution reduction measure along with landscape and wildlife benefits.
- 5.3.4 Given the size of the site there is sufficient area in which to incorporate an infiltration/attenuation pond, which will be provided in the low eastern area of the site to enable drainage by gravity as indicated on the indicative drainage plan provided in Appendix 8.
- 5.3.5 Permeable paving is a SuDS technique that is appropriate to use at most developments, and provides both a flood reduction benefit due to the attenuation provided in the base and a pollution reduction benefit due to the filtration of water as is passes through the permeable surfacing.

5.3.6 Permeable paving will therefore be used on all private access and parking areas at the development. At present the Local Highway Authority will not adopt permeable access roads, thus it is anticipated that the main access road will be impermeably surfaced, however if the Local Highway Authority position changes prior to the detailed application/design being undertaken then the main access road will also be permeably surfaced.

5.4 SuDS Treatment Stages

- 5.4.1 All surface water will receive an appropriate level of treatment in line with requirements prior to discharge to the surface water sewer network.
- 5.4.2 Drainage from all external hard standing/access areas which will be lightly trafficked requires two treatment stages prior to discharge. For the private access areas which will be permeably surfaced the first treatment stage will be via filtration through the permeable surfacing and second stage being filtration through the membrane (such as terram) in which the base layer would be wrapped.
- 5.4.3 For impermeable areas of adoptable highway the first treatment stage will therefore be through a traditional drainage system incorporating measures such as trapped gulleys, whilst the second stage will be via settlement and adsorption in the infiltration/attenuation basin to be provided.
- 5.4.4 Surface water from the roofs is considered clean discharge thus requires one treatment stage only prior to discharge, which will be provided by filtration through the membrane such as terram in which the base layer of the permeable paving will be used, whilst if a positive discharge is required an additional stage would also be provided by means of settlement and adsorption in the infiltration/attenuation pond.
- 5.4.5 All surface water will therefore receive the required number of treatment stages prior to discharge.

19

5.5 Maintenance of SuDS Systems

- 5.5.1 All drainage systems serving single dwellings only will be the responsibility of the dwelling owner to maintain.
- 5.5.2 Drainage systems serving multiple dwellings will likely be the responsibility of the management company set up to maintain communal areas of the development to maintain, with funding provided by the ground rent/service charge to be levied on dwellings.
- 5.5.3 The possible alternative is that sewage undertakers will be accepting SuDS systems by the time detailed design takes place (Sewers for Adoption 8 which covers adoption of SuDS is likely to be released and implemented in the near future). If this happens prior to detailed design and construction then the SuDS systems may be offered for adoption rather than maintained by a management company.
- 5.5.4 A full maintenance plan will be produced at the detailed design phase to all relevant parties once conditional planning approval has been granted covering all drainage systems at the site to ensure that relevant parties are aware of their responsibilities and the maintenance requirements of the systems provided.
- 5.6 Full detailed design of the surface water drainage system serving the development will only take place once conditional planning approval has been granted, with provision of the full detailed drainage design and associated information such as infiltration test results and maintenance plans to be secured by appending an appropriate planning condition to any planning approval granted.
- 5.7 This will be based on this outline Sustainable Drainage Strategy, which clearly demonstrates that the proposed redevelopment can be drained in accordance with all national and local requirements and that the design 1 in 100 year plus 40% climate change rainfall event can be dealt with on site without having an adverse impact upon the off-site risk of flooding.
- 1506 FRA & DS Aug 2018

20

6 Assessment

- 6.1 The proposal involves erection of 27 dwellings on land off Main Street, Hartford.
- 6.2 The site is shown as lying in Flood Zone 2 on the Strategic Flood Risk Assessment, and in defended Flood Zoe 3a on the Environment Agency Flood Map for Planning.
- 6.3 As the Strategic Flood Risk Assessment is based upon more recent hydraulic modelling than the Flood Map for Planning, thus is considered to represent the most up to date classification of the site, which is therefore considered to lie in Flood Zone 2.
- 6.4 Under the National Planning Policy Framework the proposed use is classified as a "more vulnerable" use. This use is appropriate in Flood Zone 2 without the need for an Exception Test, however a Sequential Test may be required.
- 6.5 The site has an allocation (HU 9) in Huntingdonshire's Local Plan to 2036: Proposed Submission 2017 for residential development, thus the Sequential Test has already been considered and has been passed by the proposed development. No further Sequential Test information is therefore required in this instance.
- 6.6 All the sources of flood risk to the proposed development have been considered in Section 3, and the only significant risk of flooding comes from the River Great Ouse.
- 6.7 The modelled in channel 1 in 100 year flood level is 9.06 metres AOD and 1 in 1000 year flood level 9.37m AOD, with the 1 in 1000 year flood level considered to exceed the 1 in 100 year plus 65% climate change level as it involves higher flows.
- 6.8 Surrounding road levels are significantly above these levels, whilst the Environment Agency have backflow prevention systems in place to prevent flooding back onto the beneath embankments from drains in the area. As such even if water could get onto the site water levels would be significantly lower than the modelled in channel levels referred to above.

- 6.9 The minimum floor level of the proposed dwellings will in any case be set at 9.37 metres AOD, which is equivalent to the 1 in 1000 year water level on the River Great Ouse channel which is higher than the 1 in 100 year plus 65% climate change water level and higher than any water level likely to develop on site under any circumstances.
- 6.10 It is not considered that any further flood resilient or resistant construction is required in this instance.
- 6.11 Surface water drainage from the proposed development will be to infiltration systems subject to satisfactory infiltration rates being achieved during testing and groundwater levels not being too high. If infiltration systems cannot be used as a means of surface water drainage then a positive system with attenuation and a flow control limiting discharge to the adjacent drain a maximum rate of 2.0 litres per second during all events upto and including a 1 in 100 year plus 40% climate change event.
- 6.12 Further details in relation to surface water drainage will be provided at the detailed design stage, with the outline drainage strategy provided in Section 5 clearly demonstrating that the proposed development can be drained in line with all local and national requirements and without having an adverse impact upon the off-site risk of flooding.
- 6.13 Foul drainage from the proposed development will be either to the existing foul network of to a package treatment plant discharging to the adjacent drain with all necessary permits and consents to be obtained.

7 Conclusion


- 7.1 The proposal involves the development of 27 residential dwellings on land off Main Street, Hartford, as shown on the indicative layout provided in Appendix 8.
- 7.2 The site lies in Flood Zone 2 based upon the Strategic Flood Risk Assessment which is based upon more recent modelling than the Environment Agency Flood Map for Planning.
- 7.3 The Exception Test is not required for 'more vulnerable' development in Flood Zone2, whilst the site has an allocation in the Local Plan (HU 9) thus has already been considered to pass the Sequential Test.
- 7.4 Surveyed levels demonstrate that the roads surrounding the site on all sides are significantly above the modelled flood level during a 1 in 100 year event of 9.06m AOD and 1 in 1000 year water level of 9.37m AOD (considered to be higher than any 1 in 100 year plus climate change level. Environment Agency defences prevent the flow of flood water back up adjacent drains and the site is therefore fully defended against a 1 in 100 year and 1 in 1000 year event on the River Great Ouse.
- 7.5 In the unlikely event that the defences fail the finished floor level of the proposed dwellings will be set at a minimum height of 9.37 metres AOD which is the same as the modelled 1 in 1000 year flood level on the River Great Ouse which is a higher level than would occur on site in the unlikely event that defences failed and allowed water to come onto the site.
- 7.6 Surface water drainage will be to infiltration systems if acceptable rates are achieved in testing or to a positive system with discharge restricted to a maximum rate of 2 litres per second during all events upto and including a 1 in 100 year plus 40% climate change rainfall event, as fully detailed within the outline sustainable drainage strategy provided in Section 5.

- 7.7 The surface water drainage strategy clearly demonstrates that the site can be drained in line with all relevant local and national guidance and without adversely impacting the off-site risk of flooding. It is therefore appropriate to secure the full detailed drainage design by means of appending an appropriate planning condition to any approval granted.
- 7.8 There are no flood or drainage related grounds under the National Planning Policy Framework on which to oppose the erection of 27 dwellings on land off Main Road, Hartford.

APPENDIX 1

SITE LOCATION PLAN

1506 – FRA & DS Aug 2018



APPENDIX 2

ENVIRONMENT AGENCY FLOOD MAP FOR PLANNING



Flood map for planning

Your reference **1506**

Location (easting/northing) C 525993/272913 1

Created **17 Aug 2018 3:17**

Your selected location is in flood zone 3 – an area with a high probability of flooding that benefits from flood defences.

This means:


- you may need to complete a flood risk assessment for development in this area
- you should ask the Environment Agency about the level of flood protection at your location and request a Flood Defence Breach Hazard Map (You can email the Environment Agency at: enquiries@environment-agency.gov.uk)
- you should follow the Environment Agency's standing advice for carrying out a flood risk assessment (find out more at www.gov.uk/guidance/flood-risk-assessmentstanding-advice)

Notes

The flood map for planning shows river and sea flooding data only. It doesn't include other sources of flooding. It is for use in development planning and flood risk assessments.

This information relates to the selected location and is not specific to any property within it. The map is updated regularly and is correct at the time of printing.

The Open Government Licence sets out the terms and conditions for using government data. https://www.nationalarchives.gov.uk/doc/open-government-licence/version/3/



© Environment Agency copyright and / or database rights 2018. All rights reserved. © Crown Cpayeight and database right 2018. Ordnance Survey licence number 100024198.

APPENDIX 3

STRATEGIC FLOOD RISK ASSESSMENT MAPPING – FLOOD ZONES

SFRA 2017 map

Please refer to the SFRA report 2017 A for explanations of the information shown on this map.

Map Legend

Flood Zones	Flood Zone 2	Flood Zone 3a	Flood Zone 3b	
Climate Change Flood Risk	Central	Higher Central	Upper End	
Updated Flood Map for Surface Water	30 year extent	100 year extent	1,000 year extent	
Areas Susceptible to Ground Water Flooding	■ ≥ 75%	≥ 50% < 75%	≥ 25% < 50%	< 25%
Flood Warning Coverage	Flood warning area			

- Flood Zones Climate Change Flood Risk Updated Flood Map for Surface Water
- Areas Susceptible to Groundwater Flooding Flood Warning Coverage



APPENDIX 4

STRATEGIC FLOOD RISK ASSESSMENT MAPPING - CLIMATE CHANGE

SFRA 2017 map

Please refer to the SFRA report 2017 A for explanations of the information shown on this map.

Map Legend

Flood Zones	Flood Zone 2	Flood Zone 3a	Flood Zone 3b	
Climate Change Flood Risk	Central	Higher Central	Upper End	
Updated Flood Map for Surface Water	30 year extent	100 year extent	1,000 year extent	
Areas Susceptible to Ground Water Flooding	≥ 75%	≥ 50% < 75%	≥ 25% < 50%	< 25%
Flood Warning Coverage	Flood warning area			

- Flood Zones 🗷 Climate Change Flood Risk 🗉 Updated Flood Map for Surface Water
- Areas Susceptible to Groundwater Flooding Elood Warning Coverage



APPENDIX 5

ENVIRONMENT AGENCY MODELLED AND HISTORICAL FLOOD DATA

creating a better place



Emily Fell MTC Engineering (Cambridge) Ltd Our ref Date EAn2018/73180 14 February 2018

Dear Emily

Enquiry regarding Product 4 for Main Street, Hartford

Thank you for your enquiry which was received on 17 January 2018.

We respond to requests under the Freedom of Information Act 2000 and Environmental Information Regulations 2004.

The information we hold and a copy of the Flood Risk Assessment (FRA) advisory note is attached to my email. There are no defences in the area which would protect this property.

Informatives & Caveats

Limited Modelled Extents Provided - We have only provided a limited number of modelled flood extents for clarity. If you require further AEP extents we will be happy to provide them.

Historic Flooding - The historic flood map is an indicative outline of areas which have flooded. Not all properties within this area will have flooded.

AEP - Annual Exceedance Probability - The probability of a given event to occur in any one year. Please note that this is not a return period.

Climate Change Allowances - Please note that the 1%+CC AEP flood level in the above table will be based on the 1% annual probability flood event including an additional 20% increase in peak flows to account for climate change impacts. We have released new guidance on climate change allowances for the purpose of flood risk assessments, which is available on our website at https://www.gov.uk/guidance/flood-risk-assessments-climate-change-allowances. You may need to undertake further assessment / modelling of future flood risk using different climate change allowances to ensure your assessment of future flood risk is based on the best available evidence.

If you have any queries regarding our data please contact the Flood and Coastal Risk Management team on 0208 474 5245.



Name	Product 4
Description	Detailed Flood Risk Assessment Map centred on Main Street, Hartford
Licence	Open Government Licence
Information Warnings	None
Information Warning - OS background mapping	The mapping of features provided as a background in this product is © Ordnance Survey. It is provided to give context to this product. The Open Government Licence does not apply to this background mapping. You are granted a non-exclusive, royalty free, revocable licence solely to view the Licensed Data for non-commercial purposes for the period during which the Environment Agency makes it available. You are not permitted to copy, sub-license, distribute, sell or otherwise make available the Licensed Data to third parties in any form. Third party rights to enforce the terms of this licence shall be reserved to OS.
Attribution	Contains Environment Agency information © Environment Agency and/or database rights.
	Contains Ordnance Survey data © Crown copyright 2017 Ordnance Survey 100024198.

Data Available Online

Many of our flood datasets are available online:

- Flood Map For Planning (<u>Flood Zone 2</u>, <u>Flood Zone 3</u>, <u>Flood Storage Areas</u>, <u>Flood Defences</u>, <u>Areas Benefiting from Defences</u>)
- Risk of Flooding from Rivers and Sea
- Historic Flood Map
- <u>Current Flood Warnings</u>

Additional information

Please be aware that we now charge for planning advice provided to developers, agents and landowners. If you would like advice to inform a future planning application for this site then please complete our <u>https://www.gov.uk/government/publications/pre-planning-application-enquiry-form-preliminary-opinion</u> and email it to our Sustainable Places team at: <u>planning.brampton@environment-agency.gov.uk</u>. They will initially provide you with a free response identifying the following:

- the environmental constraints affecting the proposal;
- the environmental issues raised by the proposal;
- the information we need for the subsequent planning application to address the issues identified and demonstrate an acceptable development;
- any required environmental permits.

East Anglia Area

Ipswich Öffice, Iceni House, Cobham Road, Ipswich, Suffolk, IP3 9JD Brampton Office, Bromholme Lane, Brampton, Huntingdon, PE28 4NE General Enquiries: 03708 506506 Email: <u>enquiries@environment-agency.gov.uk</u> Website: <u>https://www.gov.uk/government/organisatiops/environment-agency</u> If you require any further information from them (for example, a meeting or the detailed review of a technical document) they will need to set up a charging agreement. Further information can be found on our <u>website</u>.

Please note we have published revised climate change allowances, which are available online. These new allowances will need to be reflected in your Flood Risk Assessment. If you want to discuss this please call our Sustainable Places team on 020 8474 5242.

Please get in touch if you have any further queries or contact us within two months if you'd like us to review the information we have sent.

Yours sincerely

Karen Brown

Karen Brown

Customers and Engagement Officer

Direct dial: 02030 255472

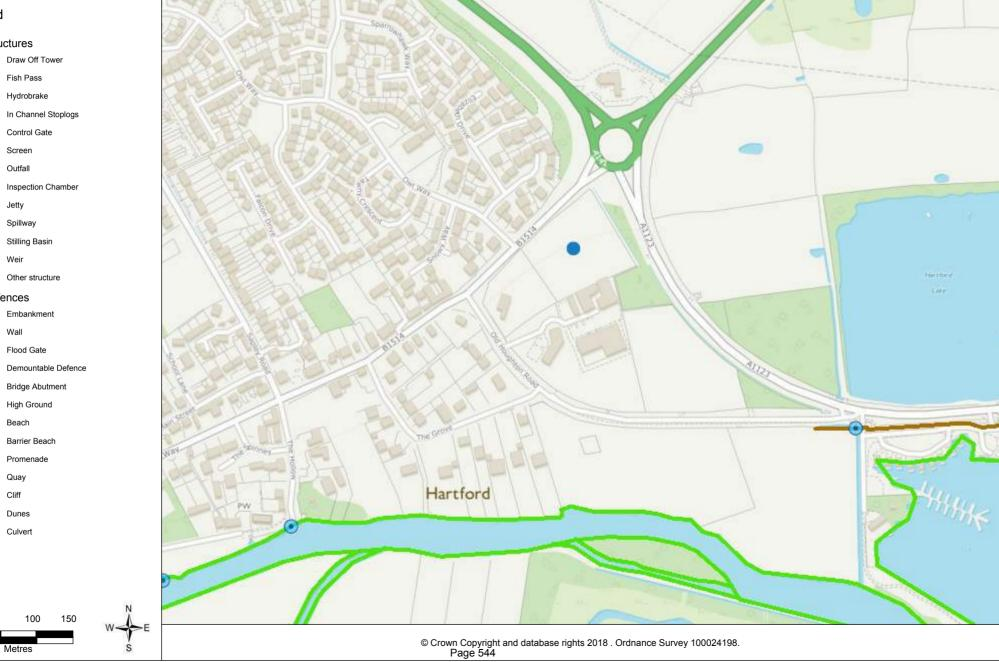
P4 73180 Hartford PE29 1XU



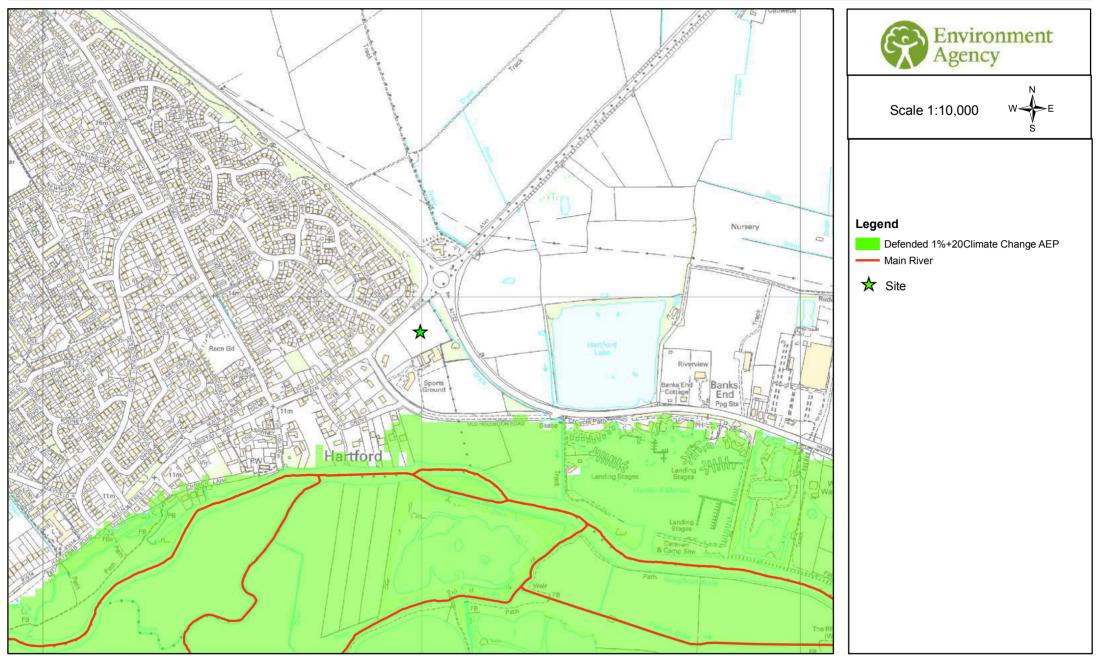
Legend Structures Draw Off Tower Fish Pass 0 Hydrobrake In Channel Stoplogs Control Gate 0 Screen Outfall Inspection Chamber 0 Jetty Spillway 0 Stilling Basin Weir 0 Other structure ۲ Defences Embankment ------Wall Flood Gate Demountable Defence Bridge Abutment High Ground Beach Barrier Beach Promenade Quay Cliff Dunes Culvert

0

50




Defended Climate Change Model Flood Outlines centred on Land at Main Street, Hartford, PE29 1XU NGR TL 25997 72909. Ref 73180 Created on 08 February 2018.



© Environment Agency copyright and / or database rights 2018. All rights reserved. © Grown Geovright and database right. All rights reserved. Environment Agency, 100026380, 2018. Contact Us: National Customer Contact Centre, PO Box 544, Rotherham, S60 1BY. Tel: 03708 506 506 (Mon-Fri 8-6). Email: enquiries@environment-agency.gov.uk

Defended Model Flood Outlines centred on Land at Main Street, Hartford, PE29 1XU. NGR TL 25997 72909. Ref 73180 Created on 08 February 2018.



© Environment Agency copyright and / or database rights 2018. All rights reserved. © Grown Gapyright and database right. All rights reserved. Environment Agency, 100026380, 2018. Contact Us: National Customer Contact Centre, PO Box 544, Rotherham, S60 1BY. Tel: 03708 506 506 (Mon-Fri 8-6). Email: enquiries@environment-agency.gov.uk

Flood risk assessments: Climate change allowances

Application of the allowances and local considerations

East Anglia; Essex, Norfolk, Suffolk, Cambridgeshire and Bedfordshire

1) The climate change allowances

The National Planning Practice Guidance refers planners, developers and advisors to the Environment Agency guidance on considering climate change in Flood Risk Assessments (FRAs). This guidance was updated in February 2016 and is available on Gov.uk. The guidance can be used for planning applications, local plans, neighbourhood plans and other projects. It provides climate change allowances for peak river flow, peak rainfall, sea level rise, wind speed and wave height. The guidance provides a range of allowances to assess fluvial flooding, rather than a single national allowance. It advises on what allowances to use for assessment based on vulnerability classification. flood zone and development lifetime.

2) Assessment of climate change impacts on fluvial flooding

Table A below indicates the level of technical assessment of climate change impacts on fluvial flooding appropriate for new developments depending on their scale and location. This should be used as a guide only. Ultimately, the agreed approach should be based on expert local knowledge of flood risk conditions, local sensitivities and other influences. For these reasons we recommend that applicants and / or their consultants should contact the Environment Agency at the preplanning application stage to confirm the assessment approach, on a case by case basis. Table A defines three possible approaches to account for flood risk impacts due to climate change, in new development proposals:

- Basic: Developer can add an allowance to the 'design flood' (i.e. 1% annual probability) peak levels to account for potential climate change impacts. The allowance should be derived and agreed locally by Environment Agency teams.
- Intermediate: Developer can use existing modelled flood and flow data to construct a stagedischarge rating curve, which can be used to interpolate a flood level based on the required peak flow allowance to apply to the 'design flood' flow.
- Detailed: Perform detailed hydraulic modelling, through either re-running Environment Agency hydraulic models (if available) or construction of a new model by the developer.

VULNERABILITY	FLOOD	DEVELOPMENT TYPE							
CLASSIFICATION	ZONE	MINOR	SMALL-MAJOR	LARGE-MAJOR					
FOOFNITIAL	Zone 2	Detailed							
ESSENTIAL INFRASTRUCTURE	Zone 3a	Detailed	Detailed						
	Zone 3b	Detailed							
	Zone 2	Intermediate/ Basic	Intermediate/ Basic	Detailed					
HIGHLY VULNERABLE	Zone 3a	Not appropriate development							
	Zone 3b	Not appropriate development							
MORE	Zone 2	Basic	Basic	Intermediate/ Basic					
	Zone 3a	Intermediate/ Basic	Detailed						
VULNERABLE	Zone 3b	Not appropriate developn	nent						
1 500	Zone 2	Basic	Basic	Intermediate/ Basic					
LESS VULNERABLE	Zone 3a	Basic	Basic	Detailed					
VOLNERABLE	Zone 3b	Not appropriate development							
WATER	Zone 2	None							
WATER	Zone 3a	Intermediate/ Basic							
COMPATIBLE	Zone 3b	Detailed							
		priate development', this is proposed							

Table A – Indicative guide to assessment approach

detailed modelling approach to be used.

NOTES:

- Minor: 1-9 dwellings/ less than 0.5 ha | Office / light industrial under 1 ha | General industrial under 1 ha | Retail under 1 ha | Gypsy/traveller site between 0 and 9 pitches
- Small-Major: 10 to 30 dwellings | Office / light industrial 1ha to 5ha | General industrial 1ha to 5ha | Retail over 1ha to 5ha | Gypsy/traveller site over 10 to 30 pitches
- Large-Major: 30+ dwellings | Office / light industrial 5ha+ | General industrial 5ha+ | Retail 5ha+ | Gypsy/traveller site over 30+ pitches | any other development that creates a non residential building or development over 1000 sq m.

The assessment approach should be agreed with the Environment Agency as part of preplanning application discussions to avoid abortive work.

3) Specific local considerations

Where the Environment Agency and the applicant and / or their consultant has agreed that a 'basic' level of assessment is appropriate the figures in Table B below can be used as a precautionary allowance for potential climate change impacts on peak 'design' (i.e. 1% annual probability) fluvial flood level rather than undertaking detailed modelling.

Table B – Local precautionary allowances for potential climate change impacts

Essex, Norfolk and Suffolk

Hydraulic Model (Watercourse)	Central	Higher Central	Upper		
Blackwater & Brain - Blackwater between TL7520925623 and TL7820324314 Brain between TL7373323312 and TL7683821321	500mm	600mm	900mm		
Chelmer - between TL6872107082 and TL7161609422 and TL7436306592	350mm	450mm	750mm		
Colne (Model Extent)	450mm	600mm	950mm		
Gipping – Downstream of Needham Market	400mm	500mm	850mm		
Gipping – Needham Market and upstream including Somersham W/C	200mm	250mm	400mm		
Norwich Downstream of TG2332009072	450mm	600mm	950mm		
Norwich Upstream of TG2332009072	600mm	800mm	1200mm		
Wensum (Model Extent)	400mm	500mm	800mm		
Yare (Model Extent)	200mm	250mm	450mm		
Broads (2008 Model Extent)	Please use the current 1 in 1000 (0.1%) annual				
Bure and Ant (2012 Model Extent)	probability including climate change allowance				
Other main rivers, tributaries and ordinary watercourses	 For other main rivers, tributaries and ordinary watercourses that are not stated above, basic allowances have not been calculated. In this instance you can either: If flow data is available you can request data from us and can conduct an intermediate assessment yourself Or alternatively, you can choose to undertake a Detailed Assessment and "perform detailed hydraulic modelling, through either re-running our hydraulic models (if available) or constructing a n model 				

Cambridgeshire and Bedfordshire

Watercourse / Model	Central	Higher Central	Upper End
Alconbury Brook	600mm	700mm	900mm
River Kym			
Lower Ouse (Model	700mm	800mm	1100mm
Extent)			
Mid Ouse (Cold	700mm	800mm	1100mm
Brayfield to Bromham –			
between			
SP9156852223 and			
TL0132950919)			
Mid Ouse (East of	700mm	850mm	1200mm
Bedford to Roxton –			
between			
TL0791848903 and			
TL1618854543)			
River Hiz and River	400mm	450mm	550mm
Purwell			
River Ivel	500mm	600mm	750mm
Pix Brook	450mm	500mm	600mm
Potton Brook	500mm	600mm	700mm
River Cam and	600mm	700mm	950mm
tributaries (excluding			
the Cam Lodes and the			
Slade System)			
Great Barford (ordinary	500mm	550mm	650mm
watercourses)			
Bromham (ordinary	550mm	650mm	850mm
watercourse)			

NOTES:

Urban areas excluded from the 'basic' approach: St Ives, Holywell, Godmanchester, Swavesey, Over, Bedford, Newport Pagnell, Buckingham and Leighton Buzzard. More detailed assessment of climate change allowances will need to be undertaken in these locations.

Use of these allowances will only be accepted after discussion with the Environment Agency.

4) Fluvial food risk mitigation

For planning consultations where we are a statutory consultee and our <u>Flood risk standing</u> advice does not apply we use the following benchmarks to inform flood risk mitigation for different vulnerability classifications. <u>These are a guide only</u>. We strongly recommend you contact us at the pre-planning application stage to confirm this on a case by case basis. For planning consultations where we are not a statutory consultee or our <u>Flood risk Standing advice</u> applies we recommend local planning authorities and developers use these benchmarks but we do not expect to be consulted.

- For development classed as 'Essential Infrastructure' our benchmark for flood risk mitigation is for it to be designed to the 'upper end' climate change allowance for the epoch that most closely represents the lifetime of the development, including decommissioning.
- For highly vulnerable or more vulnerable developments in flood zone 2, the 'central' climate change allowance is our minimum benchmark for flood risk mitigation, and in flood zone 3 the 'higher central' climate change allowance is our minimum benchmark for flood risk mitigation. In sensitive locations it may be necessary to use the higher central (in flood zone 2) and the upper end allowance (in flood zone 3).
- For water compatible or less vulnerable development (e.g. commercial), the 'central' climate change allowance for the epoch that most closely represents the lifetime of the development is our minimum benchmark for flood risk mitigation. In sensitive locations it may be necessary to use the higher central (particularly in flood zone 3) to inform built in resilience.

For a visual representation of the above, please see Tables 1 and 2 overleaf.

5) Development in Tidal Areas

There is no change to the way we respond to sites affected solely by tidal flood risk as the sea level allowances are unchanged.

6) Our Service

Non-chargeable service

We will give a free opinion on:

- What climate change allowance to apply to a particular development type
- Which technical approach is suitable in the FRA

Chargeable service:

• Review of climate change impacts using intermediate and detailed technical approaches (i.e. modelling review)

• Assessment and review of proposals for managed adaptation.

Table 1 p baseline)	se 1961 to 1990			
River basin district	Allowance category	Total potential change anticipated for '2020s' (2015 to 39)	Total potential change anticipated for '2050s' (2040 to 2069)	Total potential change anticipated for '2080s' (2070 to 2115)
Anglian	Upper end	25%	35%	65%
	Higher central	15%	20%	35%
	Central	10%	15%	25%
Thames	Upper end	25%	35%	70%
	Higher central	15%	25%	35%
	Central	10%	15%	25%

Table 2: Using	poak river flow	allowances fr	or flood rick a	ecocomonte
I able Z. Usiliu	Dear nvei now	anowances n		issessilleills


Flood Zone	Essential Infrastructure				Water Compatible			
2	higher central and upper end allowances	higher central and upper end allowances	central and higher central allowances	central allowance	none of the allowances			
3a	upper end allowance	X	higher central and upper end	central and higher central	central allowance			
3b	upper end allowance	X	X	X	central allowance			

X – Development should not be permitted

If (exceptionally) development is considered appropriate when not in accordance with flood zone vulnerability categories, then it would be appropriate to use the upper end allowance.

There may be circumstances where local evidence supports the use of other data or allowances. Where you think this is the case we may want to check this data and how you propose to use it.

Flood Map for Planning (Rivers and Sea) centred on Land at Main Street, Hartford, PE29 1XU. NGR TL 25997 72909. Ref 73180 Created on 08 February 2018.



© Environment Agency copyright and / or database rights 2018. All rights reserved. © Grown Goovright and database right. All rights reserved. Environment Agency, 100026380, 2018. Contact Us: National Customer Contact Centre, PO Box 544, Rotherham, S60 1BY. Tel: 03708 506 506 (Mon-Fri 8-6). Email: enquiries@environment-agency.gov.uk

Use of Environment Agency Information for Flood Risk Assessments

Important

The Environment Agency are keen to work with partners to enable development which is resilient to flooding for its lifetime and provides wider benefits to communities. If you have requested this information to help inform a development proposal, then we recommend engaging with us as early as possible by using the pre-application form available from our website:

https://www.gov.uk/government/publications/pre-planning-application-enquiry-form-preliminary-opinion

We recognise the value of early engagement in development planning decisions. This allows complex issues to be discussed, innovative solutions to be developed that both enables new development and protects existing communities. Such engagement can often avoid delays in the planning process following planning application submission, by reaching agreements upfront. We offer a charged pre-application advice service for applicants who wish to discuss a development proposal.

We can also provide a preliminary opinion for free which will identify environmental constraints related to our responsibilities including flooding, waste, land contamination, water quality, biodiversity, navigation, pollution, water resources, foul drainage or Environmental Impact Assessment.

In preparing your planning application submission, you should refer to the Environment Agency's Flood Risk Standing Advice and the Planning Practice Guidance for information about what flood risk assessment is needed for new development in the different Flood Zones. This information can be accessed via:

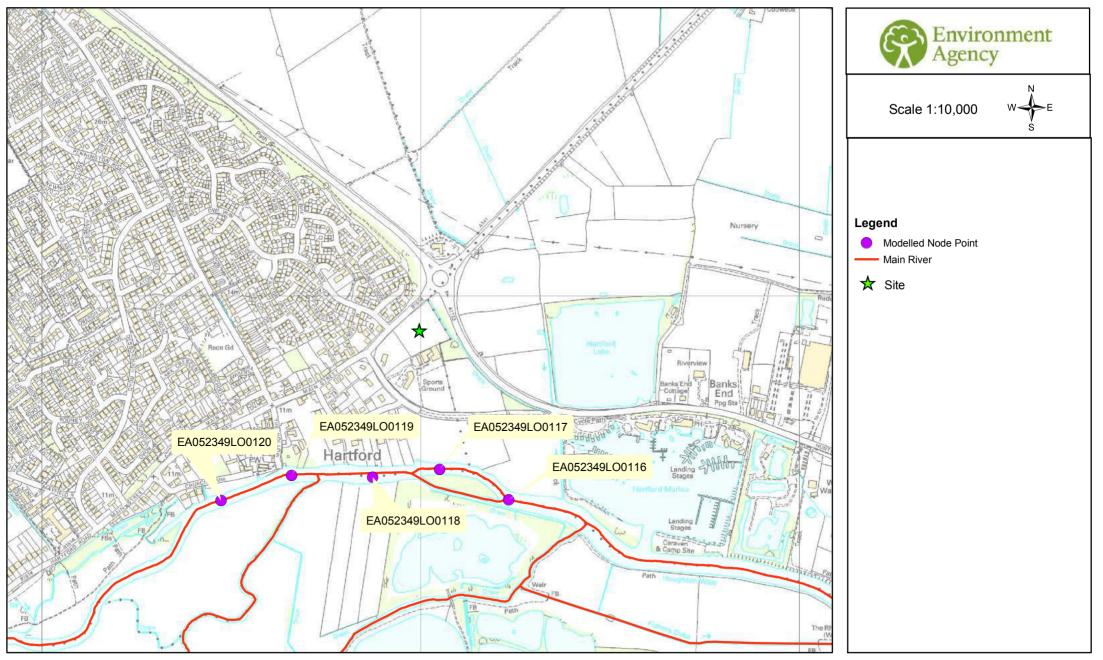
https://www.gov.uk/flood-risk-assessment-standing-advice http://planningguidance.planningportal.gov.uk/

You should also consult the Strategic Flood Risk Assessment or other relevant materials produced by your local planning authority.

You should note that:

- 1. Information supplied by the Environment Agency may be used to assist in producing a Flood Risk Assessment (FRA) where one is required, but does not constitute such an assessment on its own.
- 2. This information covers flood risk from main rivers and the sea, and you will need to consider other potential sources of flooding, such as groundwater or surface water runoff. Information produced by the local planning authority referred to above may assist here.
- 3. Where a planning application requires an FRA and this is not submitted or is deficient, the Environment Agency may raise an objection.

Modelled Node Point Locations centred on Land at Main Street, Hartford, PE29 1XU NGR TL 25997 72909. Ref 73180 Created on 08 February 2018.



© Environment Agency copyright and / or database rights 2018. All rights reserved. © Grown Gopyright and database right. All rights reserved. Environment Agency, 100026380, 2018. Contact Us: National Customer Contact Centre, PO Box 544, Rotherham, S60 TBY. Tel: 03708 506 506 (Mon-Fri 8-6). Email: enquiries@environment-agency.gov.uk



Our Reference	Enquirer	Site	Grid Reference
73180	Emily Fell	Land at Main Street, Hartford, PE29 1XU	TL2599772909

Model Information

The following table shows a summary of all the model information relevant to the area of interest.

Model Code	Model Name	Release Date
EA052349	Lower Ouse	01/04/2016

Level Information

The following table shows modelled level information from the above models.

Node	Model	Easting	Northing	20% AEP	10% AEP	5% AEP	4% AEP	2% AEP	1.33% AEP	1% AEP	0.5% AEP	0.1% AEP
EA052349LO0116	EA052349_003	526233	272462	8.71	8.8	8.857	8.88	8.97	8.99	9.02	9.1	9.34
EA052349LO0117	EA052349_003	526051	272542	8.78	8.86	8.913	8.93	9.01	9.04	9.06	9.14	9.37
EA052349LO0118	EA052349_003	525873	272522	8.87	8.94	8.996	9.01	9.09	9.11	9.13	9.2	9.42
EA052349LO0119	EA052349_003	525659	272526	8.91	8.98	9.029	9.05	9.12	9.14	9.16	9.23	9.45
EA052349LO0120	EA052349_003	525474	272460	8.94	9.01	9.061	9.08	9.15	9.17	9.19	9.26	9.48

Levels Climate Change subform

The following table shows modelled level information from the above models.

Node	Model	Easting	Northing	1%(20%cc) AEP
EA052349LO0116	EA052349_003	526233	272462	9.13
EA052349LO0117	EA052349_003	526051	272542	9.17
EA052349LO0118	EA052349_003	525873	272522	9.23
EA052349LO0119	EA052349_003	525659	272526	9.26
EA052349LO0120	EA052349_003	525474	272460	9.28

Flow Information

The following table shows modelled flow information from the above models.

Node	Model	Easting	Northing	20% AEP	10% AEP	5% AEP	4% AEP	2% AEP	1.33% AEP	1% AEP	0.5% AEP	0.1% AEP
EA052349LO0116	EA052349_003	526233	272462	107.1	108.55	109.855	108.79	108.99	109.01	109.03	110.05	113.12
EA052349LO0117	EA052349_003	526051	272542	95.61	97.4	98.855	99.12	99.26	99.31	99.56	100.25	103.84
EA052349LO0118	EA052349_003	525873	272522	90.94	91.75	92.663	93.05	94.7	95.4	95.65	99.43	109.22
EA052349LO0119	EA052349_003	525659	272526	97.2	97.35	97.63	97.64	97.48	97.52	97.64	98.38	106.05
EA052349LO0120	EA052349_003	525474	272460	101.89	101.9	101.91	101.91	101.23	101.19	100.95	101.13	109.2

Flows Climate Change subform

The following table shows modelled flow information from the above models.

Node	Model	Easting	Northing	1%(20%cc) AEP
EA052349LO0116	EA052349_003	526233	272462	109.31
EA052349LO0117	EA052349_003	526051	272542	100.02
EA052349LO0118	EA052349_003	525873	272522	100.12
EA052349LO0119	EA052349_003	525659	272526	98.24
EA052349LO0120	EA052349_003	525474	272460	101.33

Historic Flooding Information

Code	Event	Start	Source	Cause
EA052199804	Easter 1998	08/04/1998	Main River	Channel Capacity Exceeded (no raised defences)
EA052194703	March 1947	13/03/1947	Main River	Channel Capacity Exceeded (no raised defences)


Informatives

Limited Modelled Extents Provided - We have only provided a limited number of modelled flood extents for clarity. If you require further AEP extents we will be happy to provide them.

Historic Flooding - The historic flood map is an indicative outline of areas which have flooded. Not all properties within this area will have flooded.

AEP - Annual Exceedance Probability - The probability of a given event to occur in any one year. Please note that this is not a return period.

Climate Change Allowances - Please note that the 1%+CC AEP flood level in the above table will be based on the 1% annual probability flood event including an additional 20% increase in peak flows to account for climate change impacts. We have released new guidance on climate change allowances for the purpose of flood risk assessments, which is available on our website at https://www.gov.uk/guidance/flood-risk-assessments-climate-change-allowances. You may need to undertake further assessment / modelling of future flood risk using different climate change allowances to ensure your assessment of future flood risk is based on the best available evidence.



© Environment Agency copyright and / or database rights 2018. All rights reserved. © Grown Copyright and database right. All rights reserved. Environment Agency, 100026380, 2018. Contact Us: National Customer Contact Centre, PO Box 544, Rotherham, S60 1BY. Tel: 03708 506 506 (Mon-Fri 8-6). Email: enquiries@environment-agency.gov.uk

Dear Emily,

Thank you for your enquiry of 17th January 2018 regarding Land at Main Street, Hartford, PE29 1XU (Product 4 request).

We are liaising with our technical teams to gather the information/data you have requested. Your enquiry has been allocated the reference number 73180.

We will aim to send you our response as soon as possible, but by no later than 14th February 2018, which is in accordance with the Freedom of Information Act (2000) and the Environment Information Regulations (2004).

In the meantime if we can be of further assistance, please contact us quoting the above reference number.

Kind regards,

Ethan Cross.

Customers & Engagement Officer, Customers & Engagement Team, East Anglia Area Environment Agency | Bromholme Lane, Brampton, Huntingdon, Cambridgeshire, PE28 4NE Environment Agency | Iceni House, Cobham Road, Ipswich IP3 9JD

Email team: <u>Enquiries_EastAnglia@enviornment-agency.gov.uk</u> Team Number: 020 3025 5472

Working days: Monday-Friday (part time) National Duty Communications Officer (24/7) | 0800 023 2522 National Duty Communications Manager | 0800 028 2411



Creating a better place for people and wildlife






Information in this message may be confidential and may be legally privileged. If you have received this message by mistake, please notify the sender immediately, delete it and do not copy it to anyone else.

We have checked this email and its attachments for viruses. But you should still check any attachment before opening it. We may have to make this message and any reply to it public if asked to under the Freedom of Information Act, Data Protection Act or for litigation. Email messages and attachments sent to or from any Environment Agency address may also be accessed by someone other than the sender or recipient, for business purposes. Click <u>here</u> to report this email as spam

TOPOGRAPHIC SURVEY OF THE SITE AND SURROUNDING ROAD NETWORK



INDICATIVE SITE LAYOUT



INDICATIVE DRIANAGE LAYOUT



MICRO DRAINAGE CALCULATIONS: INFILTRATION DISCHARGE

MTC Engineering	Ltd						Page 1
24 High Street		M	MAIN STR	EET, HAR	FORD		
Whittlesford		l	NFILTRA	TION - PI	RIVATE 2	AREAS	4
CB22 4LT				YEAR PL			1 mm
Date 20/08/2018	11.00			by M.J.			Micro
			-	-	D		Drainad
File 1506 - INF	ILTRATION.Src		Checked	-			
Micro Drainage		5	Source C	ontrol 2	017.1.2		
Sum	<u>mary of Resul</u>	ts foi	<u>r 100 y</u> e	ear Retur	n Perio	<u>d (+40%)</u>	_
	Hal	f Drair	n Time :	321 minute	s.		
	Storm	Max	Max	Max	Max	Status	
	Event	Level	Depth Ir	filtration	n Volume		
		(m)	(m)	(1/s)	(m³)		
	15 min Summer	0 153	0 153	5 3	976	0 K	
	30 min Summer				97.6 126.6		
	60 min Summer						
	120 min Summer			5.3	3 152.0 3 170.5	ΟK	
	180 min Summer			5.3	3 175.3	ΟK	
	240 min Summer				3 174.4		
	360 min Summer			5.3	3 168.4	ОК	
	480 min Summer			5.3	3 168.4 3 162.4	ОК	
	600 min Summer	8.244	0.244		3 156.1		
	720 min Summer	8.234	0.234				
	960 min Summer	8.214	0.214	5.3	3 149.5 3 136.5	ОК	
	1440 min Summer	8.175	0.175	5.3	3 112.1	ОК	
	2160 min Summer	8.128	0.128	5.3	8 81.7	ΟK	
	2880 min Summer	8.092	0.092	5.3	58.7	ОК	
	4320 min Summer				33.3		
	5760 min Summer				26.6		
	7200 min Summer			3.8	22.5 19.5	ΟK	
	8640 min Summer			3.3	3 19.5	ΟK	
1	.0080 min Summer						
	15 min Winter	8.174	0.174	5.3	3 111.0	ОК	
	G to a		Dain		in Deel		
	Stor		Rain	Flooded T			
	Stor Even			Volume	ime-Peak (mins)		
	Even	t	(mm/hr)	Volume (m³)	(mins)		
	Even 15 min	summer	(mm/hr) 143.954	Volume (m³) 0.0	(mins) 18		
	Even 15 min 30 min	Summer Summer	(mm/hr) 143.954 92.629	Volume (m ³) 0.0 0.0	(mins) 18 33		
	Even 15 min 30 min 60 min	Summer Summer Summer	(mm/hr) 143.954 92.629 56.713	Volume (m ³) 0.0 0.0 0.0	(mins) 18 33 62		
	15 min 30 min 60 min 120 min	Summer Summer Summer Summer	(mm/hr) 143.954 92.629 56.713 33.583	Volume (m ³) 0.0 0.0 0.0 0.0	(mins) 18 33 62 122		
	Even 15 min 30 min 60 min 120 min 180 min	Summer Summer Summer Summer Summer	(mm/hr) 143.954 92.629 56.713 33.583 24.424	Volume (m ³) 0.0 0.0 0.0 0.0 0.0	(mins) 18 33 62 122 180		
	15 min 30 min 60 min 120 min 180 min 240 min	Summer Summer Summer Summer Summer	(mm/hr) 143.954 92.629 56.713 33.583 24.424 19.389	Volume (m ³) 0.0 0.0 0.0 0.0 0.0 0.0	(mins) 18 33 62 122 180 240		
	Even 15 min 30 min 60 min 120 min 180 min 240 min 360 min	Summer Summer Summer Summer Summer Summer	(mm/hr) 143.954 92.629 56.713 33.583 24.424 19.389 13.924	Volume (m ³) 0.0 0.0 0.0 0.0 0.0 0.0 0.0	(mins) 18 33 62 122 180 240 292		
	Even 15 min 30 min 60 min 120 min 180 min 240 min 360 min 480 min	Summer Summer Summer Summer Summer Summer Summer	(mm/hr) 143.954 92.629 56.713 33.583 24.424 19.389 13.924 11.018	Volume (m ³) 0.0 0.0 0.0 0.0 0.0 0.0 0.0 0.0 0.0	(mins) 18 33 62 122 180 240 292 354		
	Even 15 min 30 min 60 min 120 min 180 min 240 min 360 min 480 min 600 min	Summer Summer Summer Summer Summer Summer Summer	(mm/hr) 143.954 92.629 56.713 33.583 24.424 19.389 13.924 11.018 9.182	Volume (m ³) 0.0 0.0 0.0 0.0 0.0 0.0 0.0 0.0 0.0 0.	(mins) 18 33 62 122 180 240 292 354 418		
	Even 15 min 30 min 60 min 120 min 180 min 240 min 360 min 480 min 600 min 720 min	Summer Summer Summer Summer Summer Summer Summer Summer	(mm/hr) 143.954 92.629 56.713 33.583 24.424 19.389 13.924 11.018 9.182 7.908	Volume (m ³) 0.0 0.0 0.0 0.0 0.0 0.0 0.0 0.0 0.0 0.	(mins) 18 33 62 122 180 240 292 354 418 486		
	Even 15 min 30 min 60 min 120 min 180 min 240 min 360 min 480 min 600 min	Summer Summer Summer Summer Summer Summer Summer Summer Summer	(mm/hr) 143.954 92.629 56.713 33.583 24.424 19.389 13.924 11.018 9.182 7.908 6.245	Volume (m ³) 0.0 0.0 0.0 0.0 0.0 0.0 0.0 0.0 0.0 0.	(mins) 18 33 62 122 180 240 292 354 418		
	Even 15 min 30 min 60 min 120 min 180 min 240 min 360 min 480 min 600 min 720 min 960 min	Summer Summer Summer Summer Summer Summer Summer Summer Summer	(mm/hr) 143.954 92.629 56.713 33.583 24.424 19.389 13.924 11.018 9.182 7.908 6.245 4.471	Volume (m ³) 0.0 0.0 0.0 0.0 0.0 0.0 0.0 0.0 0.0 0.	(mins) 18 33 62 122 180 240 292 354 418 486 618		
	Even 15 min 30 min 60 min 120 min 180 min 240 min 360 min 480 min 600 min 720 min 960 min 1440 min	Summer Summer Summer Summer Summer Summer Summer Summer Summer Summer	(mm/hr) 143.954 92.629 56.713 33.583 24.424 19.389 13.924 11.018 9.182 7.908 6.245 4.471 3.197	Volume (m ³) 0.0 0.0 0.0 0.0 0.0 0.0 0.0 0.0 0.0 0.	(mins) 18 33 62 122 180 240 292 354 418 486 618 882		
	Even 15 min 30 min 60 min 120 min 180 min 240 min 360 min 480 min 600 min 720 min 960 min 1440 min 2160 min	Summer Summer Summer Summer Summer Summer Summer Summer Summer Summer Summer	(mm/hr) 143.954 92.629 56.713 33.583 24.424 19.389 13.924 11.018 9.182 7.908 6.245 4.471 3.197 2.518	Volume (m ³) 0.0 0.0 0.0 0.0 0.0 0.0 0.0 0.0 0.0 0.	(mins) 18 33 62 122 180 240 292 354 418 486 618 882 1256		
	Even 15 min 30 min 60 min 120 min 180 min 240 min 360 min 480 min 600 min 720 min 960 min 1440 min 2160 min 2880 min	Summer Summer Summer Summer Summer Summer Summer Summer Summer Summer Summer	(mm/hr) 143.954 92.629 56.713 33.583 24.424 19.389 13.924 11.018 9.182 7.908 6.245 4.471 3.197 2.518 1.796	Volume (m ³) 0.0 0.0 0.0 0.0 0.0 0.0 0.0 0.0 0.0 0.	(mins) 18 33 62 122 180 240 292 354 418 486 618 882 1256 1612		
	Even 15 min 30 min 60 min 120 min 180 min 240 min 360 min 480 min 600 min 720 min 960 min 1440 min 2160 min 2880 min 4320 min	Summer Summer Summer Summer Summer Summer Summer Summer Summer Summer Summer Summer	(mm/hr) 143.954 92.629 56.713 33.583 24.424 19.389 13.924 11.018 9.182 7.908 6.245 4.471 3.197 2.518 1.796 1.413	Volume (m ³) 0.0 0.0 0.0 0.0 0.0 0.0 0.0 0.0 0.0 0.	(mins) 18 33 62 122 180 240 292 354 418 486 618 882 1256 1612 2248		
	Even 15 min 30 min 60 min 120 min 120 min 240 min 360 min 480 min 600 min 720 min 960 min 1440 min 2160 min 2880 min 4320 min 5760 min	Summer Summer Summer Summer Summer Summer Summer Summer Summer Summer Summer Summer	(mm/hr) 143.954 92.629 56.713 33.583 24.424 19.389 13.924 11.018 9.182 7.908 6.245 4.471 3.197 2.518 1.796 1.413 1.172	Volume (m ³) 0.0 0.0 0.0 0.0 0.0 0.0 0.0 0.0 0.0 0.	(mins) 18 33 62 122 180 240 292 354 418 486 618 882 1256 1612 2248 294		
	Even 15 min 30 min 60 min 120 min 120 min 240 min 360 min 480 min 600 min 720 min 960 min 1440 min 2160 min 2880 min 4320 min 5760 min 7200 min	Summer Summer Summer Summer Summer Summer Summer Summer Summer Summer Summer Summer Summer Summer	(mm/hr) 143.954 92.629 56.713 33.583 24.424 19.389 13.924 11.018 9.182 7.908 6.245 4.471 3.197 2.518 1.796 1.413 1.172 1.006	Volume (m ³) 0.0 0.0 0.0 0.0 0.0 0.0 0.0 0.0 0.0 0.	(mins) 18 33 62 122 180 240 292 354 418 486 618 882 1256 1612 2248 2944 3672		
	Even 15 min 30 min 60 min 120 min 120 min 240 min 240 min 360 min 480 min 600 min 720 min 960 min 1440 min 2160 min 2880 min 4320 min 5760 min 7200 min 8640 min 10080 min	Summer Summer Summer Summer Summer Summer Summer Summer Summer Summer Summer Summer Summer Summer	(mm/hr) 143.954 92.629 56.713 33.583 24.424 19.389 13.924 11.018 9.182 7.908 6.245 4.471 3.197 2.518 1.796 1.413 1.172 1.006	Volume (m ³) 0.0 0.0 0.0 0.0 0.0 0.0 0.0 0.0 0.0 0.	(mins) 18 33 62 122 180 240 292 354 418 486 618 882 1256 1612 2248 2944 3672 4408		

MTC Engineering Ltd	l						Page 2
24 High Street		M	AIN STR	REET, HAR	TFORD		
Whittlesford				ATION - P		AREAS	4
CB22 4LT) YEAR PL			1 mm
	0.0					C.C	Micro
Date 20/08/2018 11:			-	d by M.J.	В		Drainage
File 1506 - INFILTE	ATION.srcx		hecked				brainage
Micro Drainage		S	ource (Control 2	017.1.2		
<u>Summary</u>	of Result	s for	<u>100 y</u> e	ear Retur	n Perio	d (+40%)	
	Storm	Max	Max	Max	Max	Status	
	Event		-	nfiltratio			
		(m)	(m)	(1/s)	(m³)		
30	min Winter	8.225	0.225	5.	3 143.6	ОК	
	min Winter			5.	3 143.6 3 172.8	ОК	
120	min Winter	8.305	0.305	5.	3 194.9	O K	
	min Winter				3 201.8		
	min Winter				3 202.4	O K	
	min Winter			5.			
	min Winter min Winter			5. 5.			
	min Winter min Winter			5.		ОК	
	min Winter			5.			
	min Winter			5.			
2160	min Winter	8.108	0.108	5.	3 68.9	ΟK	
	min Winter			5.	3 39.2	O K	
	min Winter				2 25.3		
	min Winter			3.	3 20.1 8 16.6	ОК	
	min Winter min Winter				4 14.2		
	min Winter			2.			
	6 h a sum		D ain	51			
	Storm Event			Flooded 7 Volume	(mins)		
	Lvent	•	(1111)	(m ³)	(1113)		
			92.629 56.713	0.0			
	60 min 1 120 min 1				62 120		
	180 min 1				120		
	240 min 1				232		
	360 min 1	Winter	13.924	0.0	338		
	480 min 1				380		
	600 min 1				454		
	720 min 1				530		
	960 min 1 1440 min 1				676 952		
	2160 min N				1320		
	2880 min 1				1612		
	4320 min 1				2248		
	5760 min 1				2992		
	7200 min 1				3712		
	8640 min 1				4408		
	10080 min 1	winter	U.884	0.0	5128		
			017	Solution			

MTC Engineering Ltd		Page 3
24 High Street	MAIN STREET, HARTFORD	
Whittlesford	INFILTRATION - PRIVATE AREAS	Y
CB22 4LT	1 IN 100 YEAR PLUS 40% C.C	Micro
Date 20/08/2018 11:00	Designed by M.J.B	
File 1506 - INFILTRATION.srcx	Checked by	Diamaye
Micro Drainage	Source Control 2017.1.2	

<u>Rainfall Details</u>

Rainfall Model	FSR	Winter Storms Yes
Return Period (years)	100	Cv (Summer) 0.750
Region	England and Wales	Cv (Winter) 0.840
M5-60 (mm)	20.000	Shortest Storm (mins) 15
Ratio R	0.450	Longest Storm (mins) 10080
Summer Storms	Yes	Climate Change % +40

<u>Time Area Diagram</u>

Total Area (ha) 0.415

Time	(mins)	Area
From:	To:	(ha)

0 4 0.415

MTC Engineering Ltd		Page 4
24 High Street	MAIN STREET, HARTFORD	
Whittlesford	INFILTRATION - PRIVATE AREAS	L
CB22 4LT	1 IN 100 YEAR PLUS 40% C.C	Micro
Date 20/08/2018 11:00	Designed by M.J.B	Desinado
File 1506 - INFILTRATION.srcx	Checked by	Diamaye
Micro Drainage	Source Control 2017.1.2	1

<u>Model Details</u>

Storage is Online Cover Level (m) 9.000

Porous Car Park Structure

Infiltration Coefficient Base (m/hr)	0.01800	Width (m)	5.0
Membrane Percolation (mm/hr)	1000	Length (m)	426.0
Max Percolation (l/s)	591.7	Slope (1:X)	0.0
Safety Factor	2.0	Depression Storage (mm)	5
Porosity	0.30	Evaporation (mm/day)	3
Invert Level (m)	8.000	Cap Volume Depth (m)	0.320

MTC Engineering Ltd							Page 1
24 High Street		MAIN	ROAD, H	ARTE	FORD		
Whittlesford			INFILTRATION CALCS-ADOPT ROAD				4
CB22 4LT			1 IN 100 YEAR PLUS 40% C.C				1 mm
Date 20/08/2018 10:58	<u> </u>						— Micro
			gned by	M.J.	, В		Drainage
File 1506 - Infiltration - A			ked by				
Micro Drainage	Sour	ce Contr	01 2	2017.1.	.2		
					_		
Summary o	of Results	<u>for 10</u>	<u>0 year F</u>	<u>letu</u>	<u>rn Per</u>	iod (+40 ⁹	<u></u>
		mi	745				
	Hali Dr	ain Tim	e : 745 m	.inut	es.		
Stor	m Max	Max	Max		Max	Status	
Even	t Level	l Depth	Infiltra	tion	Volume		
	(m)	(m)	(l/s)		(m³)		
15 min	Summer 8.284	4 0.284		0.5	26.1	Flood Ris	k
	Summer 8.338					Flood Ris	
	Summer 8.385					Flood Ris	
120 min	Summer 8.422	2 0.422		0.7		Flood Ris	
	Summer 8.439			0.7		Flood Ris	
	Summer 8.44					Flood Ris	
	Summer 8.452					Flood Ris	
	Summer 8.452			0.7		Flood Ris	
	Summer 8.449			0.7		Flood Ris	
	Summer 8.447 Summer 8.441			0.7 0.7		Flood Ris Flood Ris	
	Summer 8.428			0.7		Flood Ris	
	Summer 8.400			0.7		Flood Ris	
	Summer 8.385			0.6		Flood Ris	
	Summer 8.348			0.6		Flood Ris	
5760 min	Summer 8.315	5 0.315		0.5	30.2	Flood Ris	k
7200 min	Summer 8.288	8 0.288		0.5	26.6	Flood Ris	k
	Summer 8.264			0.5		Flood Ris	
	Summer 8.242					Flood Ris	
15 min	Winter 8.309	9 0.309		0.5	29.3	Flood Ris	K
						_	
	Storm				Time-Pe		
	Event	(mm	/hr) Volu (m [:]		(mins)		
			(m	-)			
	15 min Sum	mer 143	.954	0.0		19	
	30 min Sum	mer 92	.629	0.0		34	
	60 min Sum			0.0		64	
	120 min Sum			0.0		22	
	180 min Sum			0.0		82	
	240 min Sum			0.0		42	
	360 min Sum			0.0		60 70	
	480 min Sum 600 min Sum			0.0		78 22	
	720 min Sum			0.0		22 84	
	960 min Sum			0.0		06	
	1440 min Sum			0.0		80	
	2160 min Sum			0.0	13		
	2880 min Sum			0.0	17		
	4320 min Sum	mer 1	.796	0.0	25	96	
	5760 min Sum	mer 1	.413	0.0	33	92	
	7200 min Sum			0.0	41		
	8640 min Sum			0.0	48		
1	15 min Sum			0.0	56		
	15 min Win	.uer 143	. >34	0.0		19	
	- 1 0 - 1	001=	XP Solu				

	Ltd						Page 2
24 High Street			MAIN ROAD, HARTFORD				
Whittlesford			INFILTRA	TION CAI	LCS-ADO	OPT ROAD	4
CB22 4LT			INFILTRATION CALCS-ADOPT ROAD 1 IN 100 YEAR PLUS 40% C.C				- Cu
Date 20/08/2018	10.58		Designed				Micro
		7	-	-	. В		Drainago
File 1506 - Infi	Itration -	A	Checked				
Micro Drainage			Source C	ontrol 2	2017.1	. 2	
Summa	ary of Resu	ults f	or 100 ye	ear Retu	rn Per	iod (+40%)	
	Storm	Max	Max	Max	Max	Status	
	Event	Level	Depth Infi	ltration	Volume		
		(m)	(m)	(1/s)	(m³)		
31	0 min Winter	8.366	0.366	0.6	37.4	Flood Risk	
6	0 min Winter	8.416	0.416	0.7	45.1	Flood Risk	
12	0 min Winter	8.456	0.456	0.7	52.0	Flood Risk	
18	0 min Winter	8.474	0.474	0.8	55.2	Flood Risk	
24	0 min Winter	8.483	0.483	0.8	56.9	Flood Risk	
36	0 min Winter	8.491	0.491	0.8		Flood Risk	
48	0 min Winter	8.492	0.492	0.8		Flood Risk	
	0 min Winter			0.8		Flood Risk	
	0 min Winter			0.8		Flood Risk	
	0 min Winter 0 min Winter			0.8		Flood Risk	
	0 min Winter			0.7		Flood Risk	
	0 min Winter			0.7		Flood Risk	
	0 min Winter			0.7		Flood Risk	
	0 min Winter 0 min Winter			0.6		Flood Risk	
	0 min Winter 0 min Winter			0.0		Flood Risk	
	0 min Winter 0 min Winter			0.5		Flood Risk	
	0 min Winter 0 min Winter			0.3		Flood Risk	
	0 min Winter 0 min Winter			0.4		Flood Risk	
			Daia	Ti e de d	Time De	- 1-	
	C +	orm	Rain	Flooded	1.1 WG - 66	ак	
	St		(
		ent	(mm/hr)	Volume (m³)	(mins)	1	
	Ev			(m³)	(mins)		
	Ev 30 mi	in Winte	er 92.629	(m ³) 0.0	(mins)	33	
	Ev 30 mi 60 mi	In Winte	er 92.629 er 56.713	(m ³) 0.0 0.0	(mins)	33 62	
	Ev 30 mi 60 mi 120 mi	in Winto	er 92.629 er 56.713 er 33.583	(m ³) 0.0 0.0 0.0	(mins)	33 62 20	
	30 mi 60 mi 120 mi 180 mi	in Winte In Winte In Winte	er 92.629 er 56.713 er 33.583 er 24.424	(m ³) 0.0 0.0 0.0 0.0	(mins) 1 1	33 62 20 80	
	30 mi 60 mi 120 mi 180 mi 240 mi	In Winto In Winto In Winto In Winto	er 92.629 er 56.713 er 33.583 er 24.424 er 19.389	(m ³) 0.0 0.0 0.0 0.0 0.0	(mins) 1 1 2	33 62 20 80 36	
	30 mi 60 mi 120 mi 180 mi 240 mi 360 mi	In Winto In Winto In Winto In Winto In Winto	er 92.629 er 56.713 er 33.583 er 24.424 er 19.389 er 13.924	(m ³) 0.0 0.0 0.0 0.0 0.0 0.0	(mins) 1 2 3	33 62 20 80 36 50	
	30 mi 60 mi 120 mi 180 mi 240 mi 360 mi 480 mi	In Winte In Winte In Winte In Winte In Winte In Winte	er 92.629 er 56.713 er 33.583 er 24.424 er 19.389 er 13.924 er 11.018	(m ³) 0.0 0.0 0.0 0.0 0.0 0.0 0.0	(mins) 1 1 2 3 4	33 62 20 80 36 50 62	
	30 mi 60 mi 120 mi 180 mi 240 mi 360 mi 480 mi 600 mi	In Winte In Winte In Winte In Winte In Winte In Winte In Winte	er 92.629 er 56.713 er 33.583 er 24.424 er 19.389 er 13.924 er 11.018 er 9.182	(m ³) 0.0 0.0 0.0 0.0 0.0 0.0 0.0 0.0	(mins) 1 1 2 3 4 5	33 62 20 80 36 50 62 66	
	30 mi 60 mi 120 mi 180 mi 240 mi 360 mi 480 mi 600 mi 720 mi	In Winte In Winte In Winte In Winte In Winte In Winte In Winte In Winte	er 92.629 er 56.713 er 33.583 er 24.424 er 19.389 er 13.924 er 11.018 er 9.182 er 7.908	(m ³) 0.0 0.0 0.0 0.0 0.0 0.0 0.0 0.0 0.0	(mins) 1 1 2 3 4 5 6	33 62 20 80 36 50 62 66 58	
	30 mi 60 mi 120 mi 180 mi 240 mi 360 mi 480 mi 600 mi 720 mi 960 mi	In Winte In Winte In Winte In Winte In Winte In Winte In Winte In Winte	er 92.629 er 56.713 er 33.583 er 24.424 er 19.389 er 13.924 er 11.018 er 9.182 er 7.908 er 6.245	(m ³) 0.0 0.0 0.0 0.0 0.0 0.0 0.0 0.0 0.0 0.	(mins) 1 1 2 3 4 5 6 7	33 62 20 80 36 50 62 66 58 44	
	30 mi 60 mi 120 mi 180 mi 240 mi 360 mi 480 mi 600 mi 720 mi 960 mi	In Winte In Winte In Winte In Winte In Winte In Winte In Winte In Winte In Winte	er 92.629 er 56.713 er 33.583 er 24.424 er 19.389 er 13.924 er 11.018 er 9.182 er 7.908 er 6.245 er 4.471	(m ³) 0.0 0.0 0.0 0.0 0.0 0.0 0.0 0.0 0.0 0.	(mins) 1 1 2 3 4 5 6 7 7	33 62 20 80 36 50 62 66 58 44 52	
	30 mi 60 mi 120 mi 180 mi 240 mi 360 mi 480 mi 600 mi 720 mi 960 mi 1440 mi	n Winto n Winto n Winto n Winto n Winto n Winto n Winto n Winto n Winto	er 92.629 er 56.713 er 33.583 er 24.424 er 19.389 er 13.924 er 11.018 er 9.182 er 7.908 er 6.245 er 4.471 er 3.197	(m ³) 0.0 0.0 0.0 0.0 0.0 0.0 0.0 0.0 0.0 0.	(mins) 1 1 2 3 4 5 6 7 10 14	33 62 20 80 36 50 62 66 58 44 52 96	
	30 mi 60 mi 120 mi 180 mi 240 mi 360 mi 480 mi 600 mi 720 mi 960 mi 1440 mi 2160 mi	n Winto n Winto n Winto n Winto n Winto n Winto n Winto n Winto n Winto n Winto	er 92.629 er 56.713 er 33.583 er 24.424 er 19.389 er 13.924 er 11.018 er 9.182 er 7.908 er 6.245 er 4.471 er 3.197 er 2.518	(m ³) 0.0 0.0 0.0 0.0 0.0 0.0 0.0 0.0 0.0 0.	(mins) 1 1 2 3 4 5 6 7 10 14 19	33 62 20 80 36 50 62 66 58 44 52 96 32	
	30 mi 60 mi 120 mi 180 mi 240 mi 360 mi 480 mi 600 mi 720 mi 960 mi 1440 mi 2160 mi 2880 mi	n Winto n Winto n Winto n Winto n Winto n Winto n Winto n Winto n Winto n Winto	er 92.629 er 56.713 er 33.583 er 24.424 er 19.389 er 13.924 er 11.018 er 9.182 er 7.908 er 6.245 er 4.471 er 3.197 er 2.518 er 1.796	(m ³) 0.0 0.0 0.0 0.0 0.0 0.0 0.0 0.0 0.0 0.	(mins) 1 1 2 3 4 5 6 7 10 14 19 27	33 62 20 80 36 50 62 66 58 44 52 96 32 64	
	30 mi 60 mi 120 mi 180 mi 240 mi 360 mi 480 mi 600 mi 720 mi 960 mi 1440 mi 2160 mi 2880 mi 4320 mi	n Winto n Winto	er 92.629 er 56.713 er 33.583 er 24.424 er 19.389 er 13.924 er 11.018 er 9.182 er 7.908 er 6.245 er 4.471 er 3.197 er 2.518 er 1.796 er 1.413	(m ³) 0.0 0.0 0.0 0.0 0.0 0.0 0.0 0.0 0.0 0.	(mins) 1 1 2 3 4 5 6 7 10 14 19 27 35	33 62 20 80 36 50 62 66 58 44 52 96 32 64 68	
	8 v 30 mi 60 mi 120 mi 180 mi 240 mi 360 mi 480 mi 600 mi 720 mi 960 mi 1440 mi 2880 mi 4320 mi 5760 mi 7200 mi	n Winto n Winto	er 92.629 er 56.713 er 33.583 er 24.424 er 19.389 er 13.924 er 11.018 er 9.182 er 7.908 er 6.245 er 4.471 er 3.197 er 2.518 er 1.796 er 1.413 er 1.172	(m ³) 0.0 0.0 0.0 0.0 0.0 0.0 0.0 0.0 0.0 0.	(mins) 1 1 2 3 4 5 6 7 10 14 19 27 35 43	33 62 20 80 36 50 62 66 58 44 52 96 32 64 68 28	
	8 v 30 mi 60 mi 120 mi 180 mi 240 mi 360 mi 480 mi 600 mi 720 mi 960 mi 1440 mi 2880 mi 4320 mi 5760 mi 7200 mi	n Winto n Winto	er 92.629 er 56.713 er 33.583 er 24.424 er 19.389 er 13.924 er 11.018 er 9.182 er 7.908 er 6.245 er 4.471 er 3.197 er 2.518 er 1.796 er 1.413 er 1.172 er 1.006	(m ³) 0.0 0.0 0.0 0.0 0.0 0.0 0.0 0.0 0.0 0.	(mins) 1 1 2 3 4 5 6 7 10 14 19 27 35 43 50	33 62 20 80 36 50 62 66 58 44 52 96 32 64 68 28 96	
	8 v 30 mi 60 mi 120 mi 180 mi 240 mi 360 mi 480 mi 600 mi 720 mi 960 mi 1440 mi 2880 mi 4320 mi 5760 mi 7200 mi 8640 mi	n Winto n Winto	er 92.629 er 56.713 er 33.583 er 24.424 er 19.389 er 13.924 er 11.018 er 9.182 er 7.908 er 6.245 er 4.471 er 3.197 er 2.518 er 1.796 er 1.413 er 1.172 er 1.006	(m ³) 0.0 0.0 0.0 0.0 0.0 0.0 0.0 0.0 0.0 0.	(mins) 1 1 2 3 4 5 6 7 10 14 19 27 35 43	33 62 20 80 36 50 62 66 58 44 52 96 32 64 68 28 96	
	8 v 30 mi 60 mi 120 mi 180 mi 240 mi 360 mi 480 mi 600 mi 720 mi 960 mi 1440 mi 2880 mi 4320 mi 5760 mi 7200 mi 8640 mi	n Winto n Winto	er 92.629 er 56.713 er 33.583 er 24.424 er 19.389 er 13.924 er 11.018 er 9.182 er 7.908 er 6.245 er 4.471 er 3.197 er 2.518 er 1.796 er 1.413 er 1.172 er 1.006	(m ³) 0.0 0.0 0.0 0.0 0.0 0.0 0.0 0.0 0.0 0.	(mins) 1 1 2 3 4 5 6 7 10 14 19 27 35 43 50	33 62 20 80 36 50 62 66 58 44 52 96 32 64 68 28 96	

MTC Engineering Ltd		Page 3
24 High Street	MAIN ROAD, HARTFORD	
Whittlesford	INFILTRATION CALCS-ADOPT ROAD	L.
CB22 4LT	1 IN 100 YEAR PLUS 40% C.C	Micro
Date 20/08/2018 10:58	Designed by M.J.B	Desinado
File 1506 - Infiltration - A	Checked by	Diamaye
Micro Drainage	Source Control 2017.1.2	

<u>Rainfall Details</u>

Rainfall Model	FSR	Winter Storms Yes
Return Period (years)	100	Cv (Summer) 0.750
Region	England and Wales	Cv (Winter) 0.840
M5-60 (mm)	20.000	Shortest Storm (mins) 15
Ratio R	0.450	Longest Storm (mins) 10080
Summer Storms	Yes	Climate Change % +40

<u>Time Area Diagram</u>

Total Area (ha) 0.098

Time	(mins)	Area
From:	To:	(ha)

0 4 0.098

MTC Engineering Ltd		Page 4
24 High Street	MAIN ROAD, HARTFORD	
Whittlesford	INFILTRATION CALCS-ADOPT ROAD	L.
CB22 4LT	1 IN 100 YEAR PLUS 40% C.C	Micro
Date 20/08/2018 10:58	Designed by M.J.B	Desinado
File 1506 - Infiltration - A	Checked by	Dialitaye
Micro Drainage	Source Control 2017.1.2	

Model Details

Storage is Online Cover Level (m) 8.500

Infiltration Basin Structure

Invert Level (m) 8.000 Safety Factor 2.0 Infiltration Coefficient Base (m/hr) 0.01800 Porosity 1.00 Infiltration Coefficient Side (m/hr) 0.01800

Depth (m) Area (m²) Depth (m) Area (m²)

0.000 61.5 0.500 190.5

MICRO DRAINAGE CALCULATIONS: GREENFIELD RUN OFF RATE

MTC Engineering Ltd		Page 1
24 High Street	MIN STREET, HARTFORD	
Whittlesford	GREENFIELD RUN OFF RATE	L.
CB22 4LT		Mirco
Date 20/08/2018 10:18	Designed by M.J.B	Dcaipago
File	Checked by	Diamage
Micro Drainage	Source Control 2017.1.2	

ICP SUDS Mean Annual Flood

Input

Return Period (year	s) 1	Soil	0.400
Area (h	na) 0.513	Urban	0.000
SAAR (m	ım) 550	Region Number	Region 5

Results 1/s

QBAR Rural 1.3 QBAR Urban 1.3

Q1 year 1.1

Q1 year 1.1 Q30 years 3.2 Q100 years 4.7

MICRO DRAINAGE CALCULATIONS: POSITIVE DISCHARGE

MTC Engineering Ltd							Page 1
4 High Street MAIN STREET, HARTFORD						-	
Whittlesford		POSITIVE DISCHARGE - FULL DEV				4	
							M m
CB22 4LT			N 100 Y			18 C.C	Mirro
Date 20/08/2018 11:14	1	Desi	igned b	by M.J	.B		Dcainago
File 1506 - Positive	Dischar	. Cheo	cked by	7			Diamage
Micro Drainage		Sou	rce Con	trol :	2017.1	.2	
Summary c	of Results	for 1	00 yeau	r Retu	rn Pei	ciod (+40%)	
	Storm Max Max Max Max Status						
	Event	Level	Depth C	ontrol	Volume		
		(m)	(m)	(l/s)	(m³)		
15	min Summer	8 183	0 183	2.0	137.1	ОК	
	min Summer			2.0			
60	min Summer	8.284	0.284	2.0			
120	min Summer	8.332	0.332	2.0			
180	min Summer	8.357	0.357	2.0	267.7	O K	
	min Summer			2.0	279.3	ΟK	
	min Summer			2.0			
	min Summer			2.0	299.9	ОК	
	min Summer min Summer			2.0 2.0		ок ок	
	min Summer			2.0			
	min Summer			2.0			
	min Summer			2.0			
	min Summer			2.0			
4320	min Summer	8.310	0.310	2.0			
5760	min Summer	8.270	0.270	2.0	202.8	O K	
	min Summer			2.0			
	min Summer				153.3		
	min Summer			2.0	133.1	ОК	
	min Winter min Winter				153.7 197.0		
		0.200	0.200	2.0	107.0	0 1	
5	Storm	Rain	Floode	d Disch	narge T	ime-Peak	
I	Event	(mm/hr)	Volume			(mins)	
			(m³)	(m	3)		
15	min Summer	143.954	0.	0 1	L17.6	19	
	min Summer	92.629			L47.3	34	
60	min Summer	56.713	0.	0 2	206.3	64	
	min Summer	33.583			242.9	124	
	min Summer	24.424			263.0	184	
	min Summer	19.389			276.1	242	
	min Summer	13.924			292.1	362	
	min Summer min Summer	11.018 9.182			300.9 304.2	482 602	
	min Summer	7.908			303.5	722	
	min Summer	6.245			296.1	960	
	min Summer	4.471			279.3	1256	
1440		3.197	0.	0 4	132.6	1624	
	min Summer	5.157		-		2020	
2160 2880	min Summer	2.518			152.0		
2160 2880 4320	min Summer min Summer	2.518 1.796	0.	0 4	175.6	2812	
2160 2880 4320 5760	min Summer min Summer min Summer	2.518 1.796 1.413	0. 0.	0 <u>4</u> 0 5	475.6 518.5	2812 3584	
2160 2880 4320 5760 7200	min Summer min Summer min Summer min Summer	2.518 1.796 1.413 1.172	0. 0. 0.	0 4 0 5 0 5	475.6 518.5 537.2	2812 3584 4328	
2160 2880 4320 5760 7200 8640	min Summer min Summer min Summer min Summer min Summer	2.518 1.796 1.413 1.172 1.006	0. 0. 0.	0 <u>4</u> 0 5 0 5	475.6 518.5 537.2 552.0	2812 3584 4328 5096	
2160 2880 4320 5760 7200 8640 10080	min Summer min Summer min Summer min Summer min Summer min Summer	2.518 1.796 1.413 1.172 1.006 0.884	0 . (0 . (0 . (0 . (0 4 0 5 0 5 0 5 0 5	475.6 518.5 537.2 552.0 562.9	2812 3584 4328 5096 5760	
2160 2880 4320 5760 7200 8640 10080 15	min Summer min Summer min Summer min Summer min Summer	2.518 1.796 1.413 1.172 1.006 0.884	0 . 0 . 0 . 0 . 0 .	0 4 0 5 0 5 0 5 0 5 0 5	475.6 518.5 537.2 552.0	2812 3584 4328 5096	

MTC Engineering Lto	d d						Page 2
24 High Street		MAI	N STREE	т, на	RTFORD	1	
Whittlesford		POSI	ITIVE D	ISCHA	rge –	FULL DEV	4
CB22 4LT		1 11	100 Y	EAR P	LUS 40	% C.C	c
Date 20/08/2018 11	• 1 4		igned b				- MICCO
			-	-	• D		Drainag
File 1506 - Positiv	ve Dischar		cked by				
Micro Drainage		Soui	rce Con	trol	2017.1	.2	
Summary	y of Results	for 1	<u>00 year</u>	Retu	rn Per	riod (+40	<u>%)</u>
	Storm	Max	Max	Max	Max	Status	
	Event	Level (m)	Depth Co (m) ((1/s)	(m ³)		
		(111)	(111)	(1/5)	(111)		
	60 min Winter	8.319	0.319	2.0	239.4	ОК	
	120 min Winter			2.0			
	180 min Winter			2.0			
	240 min Winter 360 min Winter			2.0 2.0			
	480 min Winter 480 min Winter			2.0			
	600 min Winter			2.0			
	720 min Winter			2.0			
	960 min Winter	8.463	0.463	2.0			
14	440 min Winter	8.452	0.452	2.0	338.7	O K	
	160 min Winter			2.0			
	880 min Winter			2.0			
	320 min Winter 760 min Winter			2.0 2.0			
	200 min Winter			2.0			
81	640 min Winter	8.183	0.183	2.0	13/.0	0 1	
	640 min Winter 080 min Winter			2.0	137.0 109.5		
	080 min Winter Storm	8.146 Rain	0.146 Flooded	2.0 I Disch	109.5		
	080 min Winter Storm	8.146 Rain	0.146	2.0 I Disch Vol	109.5	O K ime-Peak	
100	080 min Winter Storm Event	8.146 Rain (mm/hr)	0.146 Flooded Volume (m ³)	2.0 I Disch Vol (m	109.5 harge T: ume	OK ime-Peak (mins)	
100	080 min Winter Storm Event 60 min Winter	8.146 Rain (mm/hr) 56.713	0.146 Flooded Volume (m ³) 0.0	2.0 I Disch Vol (m	109.5 harge T: ume ³) 230.5	OK ime-Peak (mins)	
100	080 min Winter Storm Event 60 min Winter 20 min Winter	8.146 Rain (mm/hr) 56.713 33.583	0.146 Flooded Volume (m ³) 0.0 0.0	2.0 I Disch Vol (m	109.5 harge T: ume ³) 230.5 269.6	0 K ime-Peak (mins) 64 122	
100 11 11 12	080 min Winter Storm Event 60 min Winter	8.146 Rain (mm/hr) 56.713 33.583 24.424	0.146 Flooded Volume (m ³) 0.0 0.0 0.0	2.0 I Disch Vol (m) 2) 2) 2) 2 2 2 2 2 2 2 2 2 2 2 2 2	109.5 harge T: ume ³) 230.5	OK ime-Peak (mins)	
100 11 11 12	080 min Winter Storm Event 60 min Winter 20 min Winter 80 min Winter	8.146 Rain (mm/hr) 56.713 33.583 24.424 19.389	0.146 Flooded Volume (m ³) 0.0 0.0 0.0 0.0 0.0	2.0 I Disch Vol (m) 2) 2) 2) 2) 2) 2 2 3 3 3 3 3 3 3 3 3 3 3 3 3	109.5 harge T: ume ³) 230.5 269.6 289.9	0 K ime-Peak (mins) 64 122 180	
100 11 12 12 3	080 min Winter Storm Event 60 min Winter 20 min Winter 80 min Winter 40 min Winter	8.146 Rain (mm/hr) 56.713 33.583 24.424 19.389	0.146 Flooded Volume (m ³) 0.0 0.0 0.0 0.0 0.0 0.0 0.0	2.0 I Disch Vol (m) 2) 2) 2) 3 3 3 3 3 3 3 3 3 3 3 3 3	109.5 harge T: ume 3) 230.5 269.6 289.9 301.9	0 K ime-Peak (mins) 64 122 180 240	
100 11 12 13 14 14 10 10 10 10 10 10 10 10 10 10 10 10 10	Storm Event 60 min Winter 20 min Winter 80 min Winter 40 min Winter 60 min Winter 80 min Winter 80 min Winter 90 min Winter	8.146 Rain (mm/hr) 56.713 33.583 24.424 19.389 13.924 11.018 9.182	0.146 Flooded Volume (m ³) 0.0 0.0 0.0 0.0 0.0 0.0 0.0 0.	2.0 I Disch Vol (m) 2) 2) 2) 3) 3) 3 3) 3 3 3 3 3 3 3 3 3 3 3 3 3	109.5 harge T: ume 3) 230.5 269.6 289.9 301.9 312.4 313.4 310.2	O K ime-Peak (mins) 64 122 180 240 358 474 590	
100 100 11 12 14 14 16 72	Storm Event 60 min Winter 20 min Winter 80 min Winter 40 min Winter 60 min Winter 80 min Winter 20 min Winter 20 min Winter	8.146 Rain (mm/hr) 56.713 33.583 24.424 19.389 13.924 11.018 9.182 7.908	0.146 Flooded Volume (m ³) 0.0 0.0 0.0 0.0 0.0 0.0 0.0 0.	2.0 I Disch Vol (m) 2) 2) 2) 2) 2) 2) 2) 2) 2) 2) 2) 2) 3 2) 3 2) 3 2) 3 2) 3 2) 3 2) 3 2 3 3 3 3 3 3 3 3 3 3 3 3 3	109.5 harge T: ume 3) 230.5 269.6 289.9 301.9 312.4 313.4 310.2 306.7	O K ime-Peak (mins) 64 122 180 240 358 474 590 704	
100 110 12 14 14 10 10 10 10 10 10 10 10 10 10 10 10 10	Storm Event 60 min Winter 20 min Winter 80 min Winter 40 min Winter 60 min Winter 80 min Winter 20 min Winter 20 min Winter 60 min Winter	8.146 Rain (mm/hr) 56.713 33.583 24.424 19.389 13.924 11.018 9.182 7.908 6.245	<pre>0.146 Flooded Volume (m³) 0.0 0.0 0.0 0.0 0.0 0.0 0.0 0.0 0.0 0.</pre>	2.0 I Disch Vol (m) 2 2) 2) 2 2) 2 2) 2 2) 2 2) 2 2) 2 2) 2 2) 2 2) 2 2) 2 2 2) 2 2 2) 2 2 2) 2 2 2 2 2 2 2 2 2 2 2 2 2	109.5 harge T: ume 3) 230.5 269.6 289.9 301.9 312.4 313.4 310.2 306.7 299.7	O K ime-Peak (mins) 64 122 180 240 358 474 590 704 932	
100 100 11 12 14 10 10 11 10 11 10 10 10 10 10 10 10 10	Storm Event 60 min Winter 20 min Winter 80 min Winter 40 min Winter 60 min Winter 80 min Winter 20 min Winter 20 min Winter	8.146 Rain (mm/hr) 56.713 33.583 24.424 19.389 13.924 11.018 9.182 7.908	<pre>0.146 Flooded Volume (m³) 0.0 0.0 0.0 0.0 0.0 0.0 0.0 0.0 0.0 0.</pre>	2.0 I Disch Vol (m) 2 2) 2 2) 2) 2 2) 2 2) 2 2) 2 2) 2 2) 2 2) 2 2) 2 2) 2 2) 2 2) 2 2) 2 2) 2 2) 2 2) 2 2) 2 2) 2 2) 2 2) 2 2 2) 2 2 2 2 2 2 2 2 2 2 2 2 2	109.5 harge T: ume 3) 230.5 269.6 289.9 301.9 312.4 313.4 310.2 306.7	O K ime-Peak (mins) 64 122 180 240 358 474 590 704	
100 100 11 12 14 14 60 72 9 14 21	Storm Event 60 min Winter 20 min Winter 80 min Winter 80 min Winter 60 min Winter 80 min Winter 00 min Winter 20 min Winter 60 min Winter 40 min Winter	8.146 Rain (mm/hr) 56.713 33.583 24.424 19.389 13.924 11.018 9.182 7.908 6.245 4.471	<pre>0.146 Flooded Volume (m³) 0.0 0.0 0.0 0.0 0.0 0.0 0.0 0.0 0.0 0.</pre>	2.0 I Disch Vol (m) 2 2) 2 2) 2 2) 2 2) 2 2) 2 2) 2 2) 2 2) 2 2) 2 2) 2 2) 2 2) 2 2) 2 2) 2 2) 2 2) 2 2) 2 2 2) 2 2 2) 2 2 2) 2 2 2 2 2 2 2 2 2 2 2 2 2	109.5 harge T: ume 3) 230.5 269.6 289.9 301.9 312.4 313.4 310.2 306.7 299.7 285.9	O K ime-Peak (mins) 64 122 180 240 358 474 590 704 932 1358	
100 100 11 12 12 14 10 14 10 10 14 10 10 10 10 10 10 10 10 10 10 10 10 10	Storm Event 60 min Winter 20 min Winter 20 min Winter 80 min Winter 40 min Winter 60 min Winter 20 min Winter 20 min Winter 60 min Winter 40 min Winter 60 min Winter 80 min Winter 80 min Winter 80 min Winter 20 min Winter	8.146 Rain (mm/hr) 56.713 33.583 24.424 19.389 13.924 11.018 9.182 7.908 6.245 4.471 3.197	<pre>0.146 Flooded Volume (m³) 0.0 0.0 0.0 0.0 0.0 0.0 0.0 0.0 0.0 0.</pre>	2.0 I Disch Vol (m) 2 2) 2 2) 2 2) 2 2) 2 2) 2 2) 2 2) 2 2) 2 2) 2 2) 2 2 2) 2 2 2) 2 2 2) 2 2 2) 2 2 2 2 2 2 2 2 2 2 2 2 2	109.5 harge T: ume 3) 230.5 269.6 289.9 301.9 312.4 313.4 310.2 306.7 299.7 285.9 483.3	O K ime-Peak (mins) 64 122 180 240 358 474 590 704 932 1358 1708	
100 100 11 12 14 10 10 10 10 10 10 10 10 10 10 10 10 10	Storm Event 60 min Winter 20 min Winter 20 min Winter 80 min Winter 40 min Winter 60 min Winter 20 min Winter 20 min Winter 60 min Winter 40 min Winter 60 min Winter 80 min Winter 80 min Winter 80 min Winter 20 min Winter 80 min Winter 80 min Winter	8.146 Rain (mm/hr) 56.713 33.583 24.424 19.389 13.924 11.018 9.182 7.908 6.245 4.471 3.197 2.518 1.796 1.413	<pre>0.146 Flooded Volume (m³) 0.0 0.0 0.0 0.0 0.0 0.0 0.0 0.0 0.0 0.</pre>	2.0 I Disch Vol (m) 2 2) 2 2) 2 2) 2 2) 2 2) 2 2) 2 2) 2 2) 2 2) 2 2) 2 2) 2 2) 2 2 2) 2 2 2) 2 2 2) 2 2 2 2 2 2 2 2 2 2 2 2 2	109.5 harge T: ume 3) 230.5 269.6 289.9 301.9 312.4 313.4 310.2 306.7 299.7 285.9 483.3 503.8 518.8 581.0	O K ime-Peak (mins) 64 122 180 240 358 474 590 704 932 1358 1708 2164 3108 3912	
100 100 11 12 13 14 14 14 14 14 14 14 14 14 14 14 14 14	Storm Event 60 min Winter 20 min Winter 20 min Winter 80 min Winter 40 min Winter 60 min Winter 60 min Winter 60 min Winter 60 min Winter 60 min Winter 80 min Winter 80 min Winter 80 min Winter 80 min Winter 80 min Winter 90 min Winter 90 min Winter 90 min Winter	8.146 Rain (mm/hr) 56.713 33.583 24.424 19.389 13.924 11.018 9.182 7.908 6.245 4.471 3.197 2.518 1.796 1.413 1.172	<pre>0.146 Flooded Volume (m³) 0.0 0.0 0.0 0.0 0.0 0.0 0.0 0.0 0.0 0.</pre>	2.0 I Disch Vol (m) 2 2) 2 2) 2 2) 2 2) 2 2) 2 2) 2 2) 2 2) 2 2) 2 2) 2 2) 2 2) 2 2 2) 2 2 2) 2 2 2) 2 2 2) 2 2 2) 2 2 2) 2 2 2) 2 2 2) 2 2) 2 2 2) 2 2 2) 2 2 2 2 2 2 2 2 2 2 2 2 2	109.5 harge T: ume 3) 230.5 269.6 289.9 301.9 312.4 313.4 310.2 306.7 299.7 285.9 483.3 503.8 518.8 518.8 581.0 502.1	O K ime-Peak (mins) 64 122 180 240 358 474 590 704 932 1358 1708 2164 3108 3912 4680	
100 100 11 12 12 12 12 12 12 12 12 12	Storm Event 60 min Winter 20 min Winter 20 min Winter 80 min Winter 40 min Winter 60 min Winter 80 min Winter 20 min Winter 60 min Winter 60 min Winter 80 min Winter 80 min Winter 80 min Winter 20 min Winter 80 min Winter 90 min Winter 90 min Winter 90 min Winter 90 min Winter 90 min Winter	8.146 Rain (mm/hr) 56.713 33.583 24.424 19.389 13.924 11.018 9.182 7.908 6.245 4.471 3.197 2.518 1.796 1.413 1.172 1.006	0.146 Flooded Volume (m ³) 0.0 0.0 0.0 0.0 0.0 0.0 0.0 0.	2.0 I Disch Vol (m) 2 2) 2 2) 2 2) 2 2) 2 2) 2 2) 2 2) 2 2) 2 2) 2 2) 2 2) 2 2) 2 2 2) 2 2 2) 2 2 2) 2 2 2) 2 2 2 2 2 2 2 2 2 2 2 2 2	109.5 harge T: ume 3) 230.5 269.6 289.9 301.9 312.4 313.4 310.2 306.7 299.7 285.9 483.3 503.8 518.8 518.8 518.0 502.1 519.0	O K ime-Peak (mins) 64 122 180 240 358 474 590 704 932 1358 1708 2164 3108 3912 4680 5360	
100 100 11 12 13 14 14 14 14 14 14 14 14 14 14 14 14 14	Storm Event 60 min Winter 20 min Winter 20 min Winter 80 min Winter 40 min Winter 60 min Winter 60 min Winter 60 min Winter 60 min Winter 60 min Winter 80 min Winter 80 min Winter 80 min Winter 80 min Winter 80 min Winter 90 min Winter 90 min Winter 90 min Winter	8.146 Rain (mm/hr) 56.713 33.583 24.424 19.389 13.924 11.018 9.182 7.908 6.245 4.471 3.197 2.518 1.796 1.413 1.172	0.146 Flooded Volume (m ³) 0.0 0.0 0.0 0.0 0.0 0.0 0.0 0.	2.0 I Disch Vol (m) 2 2) 2 2) 2 2) 2 2) 2 2) 2 2) 2 2) 2 2) 2 2) 2 2) 2 2) 2 2) 2 2 2) 2 2 2) 2 2 2) 2 2 2) 2 2 2 2 2 2 2 2 2 2 2 2 2	109.5 harge T: ume 3) 230.5 269.6 289.9 301.9 312.4 313.4 310.2 306.7 299.7 285.9 483.3 503.8 518.8 518.8 581.0 502.1	O K ime-Peak (mins) 64 122 180 240 358 474 590 704 932 1358 1708 2164 3108 3912 4680	
100 100 11 12 13 14 14 14 14 14 14 14 14 14 14 14 14 14	Storm Event 60 min Winter 20 min Winter 20 min Winter 80 min Winter 40 min Winter 60 min Winter 80 min Winter 20 min Winter 60 min Winter 60 min Winter 80 min Winter 80 min Winter 80 min Winter 20 min Winter 80 min Winter 90 min Winter 90 min Winter 90 min Winter 90 min Winter 90 min Winter	8.146 Rain (mm/hr) 56.713 33.583 24.424 19.389 13.924 11.018 9.182 7.908 6.245 4.471 3.197 2.518 1.796 1.413 1.172 1.006	0.146 Flooded Volume (m ³) 0.0 0.0 0.0 0.0 0.0 0.0 0.0 0.	2.0 I Disch Vol (m) 2 2) 2 2) 2 2) 2 2) 2 2) 2 2) 2 2) 2 2) 2 2) 2 2) 2 2) 2 2) 2 2 2) 2 2 2) 2 2 2) 2 2 2) 2 2 2 2 2 2 2 2 2 2 2 2 2	109.5 harge T: ume 3) 230.5 269.6 289.9 301.9 312.4 313.4 310.2 306.7 299.7 285.9 483.3 503.8 518.8 518.8 518.0 502.1 519.0	O K ime-Peak (mins) 64 122 180 240 358 474 590 704 932 1358 1708 2164 3108 3912 4680 5360	
100 100 11 12 13 14 14 14 14 14 14 14 14 14 14 14 14 14	Storm Event 60 min Winter 20 min Winter 20 min Winter 80 min Winter 40 min Winter 60 min Winter 80 min Winter 20 min Winter 60 min Winter 60 min Winter 80 min Winter 80 min Winter 80 min Winter 20 min Winter 80 min Winter 90 min Winter 90 min Winter 90 min Winter 90 min Winter 90 min Winter	8.146 Rain (mm/hr) 56.713 33.583 24.424 19.389 13.924 11.018 9.182 7.908 6.245 4.471 3.197 2.518 1.796 1.413 1.172 1.006	0.146 Flooded Volume (m ³) 0.0 0.0 0.0 0.0 0.0 0.0 0.0 0.	2.0 I Disch Vol (m) 2 2) 2 2) 2 2) 2 2) 2 2) 2 2) 2 2) 2 2) 2 2) 2 2) 2 2) 2 2) 2 2 2) 2 2 2) 2 2 2) 2 2 2) 2 2 2 2 2 2 2 2 2 2 2 2 2	109.5 harge T: ume 3) 230.5 269.6 289.9 301.9 312.4 313.4 310.2 306.7 299.7 285.9 483.3 503.8 518.8 518.8 518.0 502.1 519.0	O K ime-Peak (mins) 64 122 180 240 358 474 590 704 932 1358 1708 2164 3108 3912 4680 5360	
100 100 11 12 13 14 14 14 14 14 14 14 14 14 14 14 14 14	Storm Event 60 min Winter 20 min Winter 20 min Winter 80 min Winter 40 min Winter 60 min Winter 80 min Winter 20 min Winter 60 min Winter 60 min Winter 80 min Winter 80 min Winter 80 min Winter 20 min Winter 80 min Winter 90 min Winter 90 min Winter 90 min Winter 90 min Winter 90 min Winter	8.146 Rain (mm/hr) 56.713 33.583 24.424 19.389 13.924 11.018 9.182 7.908 6.245 4.471 3.197 2.518 1.796 1.413 1.172 1.006	0.146 Flooded Volume (m ³) 0.0 0.0 0.0 0.0 0.0 0.0 0.0 0.	2.0 I Disch Vol (m) 2 2) 2 2) 2 2) 2 2) 2 2) 2 2) 2 2) 2 2) 2 2) 2 2) 2 2) 2 2) 2 2 2) 2 2 2) 2 2 2) 2 2 2) 2 2 2 2 2 2 2 2 2 2 2 2 2	109.5 harge T: ume 3) 230.5 269.6 289.9 301.9 312.4 313.4 310.2 306.7 299.7 285.9 483.3 503.8 518.8 518.8 518.0 502.1 519.0	O K ime-Peak (mins) 64 122 180 240 358 474 590 704 932 1358 1708 2164 3108 3912 4680 5360	
100 100 11 12 13 14 14 14 14 14 14 14 14 14 14 14 14 14	Storm Event 60 min Winter 20 min Winter 20 min Winter 80 min Winter 40 min Winter 60 min Winter 80 min Winter 20 min Winter 60 min Winter 60 min Winter 80 min Winter 80 min Winter 80 min Winter 20 min Winter 80 min Winter 90 min Winter 90 min Winter 90 min Winter 90 min Winter 90 min Winter	8.146 Rain (mm/hr) 56.713 33.583 24.424 19.389 13.924 11.018 9.182 7.908 6.245 4.471 3.197 2.518 1.796 1.413 1.172 1.006	0.146 Flooded Volume (m ³) 0.0 0.0 0.0 0.0 0.0 0.0 0.0 0.	2.0 I Disch Vol (m) 2 2) 2 2) 2 2) 2 2) 2 2) 2 2) 2 2) 2 2) 2 2) 2 2) 2 2) 2 2) 2 2 2) 2 2 2) 2 2 2) 2 2 2) 2 2 2 2 2 2 2 2 2 2 2 2 2	109.5 harge T: ume 3) 230.5 269.6 289.9 301.9 312.4 313.4 310.2 306.7 299.7 285.9 483.3 503.8 518.8 518.8 518.0 502.1 519.0	O K ime-Peak (mins) 64 122 180 240 358 474 590 704 932 1358 1708 2164 3108 3912 4680 5360	
100 100 11 12 13 14 14 14 14 14 14 14 14 14 14 14 14 14	Storm Event 60 min Winter 20 min Winter 20 min Winter 80 min Winter 40 min Winter 60 min Winter 80 min Winter 20 min Winter 60 min Winter 60 min Winter 80 min Winter 80 min Winter 80 min Winter 20 min Winter 80 min Winter 90 min Winter 90 min Winter 90 min Winter 90 min Winter 90 min Winter	8.146 Rain (mm/hr) 56.713 33.583 24.424 19.389 13.924 11.018 9.182 7.908 6.245 4.471 3.197 2.518 1.796 1.413 1.172 1.006	0.146 Flooded Volume (m ³) 0.0 0.0 0.0 0.0 0.0 0.0 0.0 0.	2.0 I Disch Vol (m) 2 2) 2 2) 2 2) 2 2) 2 2) 2 2) 2 2) 2 2) 2 2) 2 2) 2 2) 2 2) 2 2 2) 2 2 2) 2 2 2) 2 2 2) 2 2 2 2 2 2 2 2 2 2 2 2 2	109.5 harge T: ume 3) 230.5 269.6 289.9 301.9 312.4 313.4 310.2 306.7 299.7 285.9 483.3 503.8 518.8 518.8 518.0 502.1 519.0	O K ime-Peak (mins) 64 122 180 240 358 474 590 704 932 1358 1708 2164 3108 3912 4680 5360	
100 100 11 12 12 12 12 12 12 12 12 12	Storm Event 60 min Winter 20 min Winter 20 min Winter 80 min Winter 80 min Winter 80 min Winter 80 min Winter 90 min Winter	8.146 Rain (mm/hr) 56.713 33.583 24.424 19.389 13.924 11.018 9.182 7.908 6.245 4.471 3.197 2.518 1.796 1.413 1.172 1.006 0.884	0.146 Flooded Volume (m ³) 0.0 0.0 0.0 0.0 0.0 0.0 0.0 0.	2.0 A Disch vol (m) 2) 2) 2) 2) 2) 2) 2) 2) 2)	109.5 harge T: ume 3) 230.5 269.6 289.9 301.9 312.4 313.4 310.2 306.7 299.7 285.9 483.3 503.8 518.8 518.8 581.0 502.1 519.0 531.8	O K ime-Peak (mins) 64 122 180 240 358 474 590 704 932 1358 1708 2164 3108 3912 4680 5360	

MTC Engineering Ltd		Page 3
24 High Street	MAIN STREET, HARTFORD	
Whittlesford	POSITIVE DISCHARGE - FULL DEV	Y.
CB22 4LT	1 IN 100 YEAR PLUS 40% C.C	Micco
Date 20/08/2018 11:14	Designed by M.J.B	Desinado
File 1506 - Positive Dischar	Checked by	Diamage
Micro Drainage	Source Control 2017.1.2	1

<u>Rainfall Details</u>

Rainfall Model	FSR	Winter Storms Yes
Return Period (years)	100	Cv (Summer) 0.750
Region	England and Wales	Cv (Winter) 0.840
M5-60 (mm)	20.000	Shortest Storm (mins) 15
Ratio R	0.450	Longest Storm (mins) 10080
Summer Storms	Yes	Climate Change % +40

<u>Time Area Diagram</u>

Total Area (ha) 0.513

Time	(mins)	Area
From:	To:	(ha)

0 4 0.513

MAIN STRI POSITIVE 1 IN 100 Designed Checked B Source Co	DISCHARG YEAR PLU by M.J.H	GE - FULL JS 40% C.		u.
1 IN 100 Designed Checked B	YEAR PLU by M.J.H by	JS 40% C.		n north
Designed Checked B	by M.J.H by		С	Micro
Checked b	ру	3		
Checked b	ру			MILIU
	-			Urainage
)17.1.2		
or Pond S ert Level (m ea (m²) Dep 750.0) Optimum t Reference gn Head (m) Flow (1/s) Flush-Flo™ Objective Application p Available	Level (m) tructure 1) 8.000 th (m) Are 0.500 Outflow MD-SHE-00	ea (m²) 750.0 <u>Control</u> 75-2000-04 Cal upstream	0.475 2.0 culated storage Surface Yes	
t Level (m) ameter (mm) ameter (mm)	Head (m) I	flow (l/s)	8.000 100 1200	
ed. Should ised then t	another t hese stora	type of con ige routing	trol devi calculat	ce other ions will be
3.1	3.000	4.7	7.000	7.0
3.3	3.500	5.0	7.500	7.3
3.5	4.000	5.3	8.000	7.5
	4.500 5.000	5.6 5.9	8.500 9.000	7.7 8.0
		2.9		8.0 8.2
3.9 4.0		6 2	9.500	0.2
3.9 4.0 4.2	5.500	6.2 6.5	9.500	
	or Pond S ert Level (m ea (m ²) Dep 750.0 Optimum C Reference gn Head (m) Flow (1/s) Flush-Flo™ Objective Available ameter (mm) is Level (m) ameter (mm) ameter (mm) oints alculated) Flush-Flo™ Kick-Flo® Head Range been based ed. Should ised then t w (1/s) Dep 3.1 3.3	or Pond Structure ert Level (m) 8.000 ea (m ²) Depth (m) Arc 750.0 0.500 D Optimum Outflow of Reference MD-SHE-00 gn Head (m) Flow (1/s) Flush-Flo™ Objective Minimise Application D Available ameter (mm) is Level (m) ameter (mm) Dints Head (m) Head alculated) 0.475 Flush-Flo™ 0.142 Kick-Flo® 0.329 Head Range - been based on the Head ed. Should another to ised then these stora w (1/s) Depth (m) Flo 3.1 3.000 3.3 3.500 4.000	ea (m^2) Depth (m) Area (m^2) 750.00.500750.00 Optimum Outflow Control2 Reference MD-SHE-0075-2000-043 m Head (m) Flow (1/s)Flush-Flo TM Calcological0 Djective Minimise upstream0 Diptimum Outflow Minimise upstream0 Availableameter (mm) 2 Level (m) ameter (mm) alculated)0.4750.1422.0Flush-Flo TM 0.1420.1422.0Kick-Flo®0.3291.7been based on the Head/Discharged. Should another type of comised then these storage routingw (1/s)Depth (m) Flow (1/s)3.13.0003.13.0003.54.0005.3	or Pond Structure ert Level (m) 8.000 ea (m²) Depth (m) Area (m²) 750.0 0.500 750.0 O Optimum Outflow Control 0.475 State (m) 0.475 Flow (1/s) 2.0 Flush-Flo™ Calculated Objective Minimise upstream storage Application Surface 0 Available Yes meter (mm) 75 1 Level (m) 8.000 ameter (mm) 100 ameter (mm) 1200 Dints Head (m) Flow (1/s) alculated) 0.475 2.0 Flush-Flo™ 0.142 2.0 Kick-Flo® 0.329 1.7 Head Range - 1.7 been based on the Head/Discharge relation ed. Should another type of control devi ised then these storage routing calculat 3.1 3.000 4.7 3.3 3.500 5.0 7.500 3.500

APPENDIX B



• • •

James Lloyd Huntingdonshire District Council Pathfinder House St Mary's Street Huntingdon Cambridgeshire PE29 3TN Our ref: Your ref:

AC/2016/124826/01-L01 16/00597/FUL

Date:

06 September 2016

Dear Mr Lloyd

RESUBMISSION OF WITHDRAWN APPLICATION HDC REF 15/01172/FUL PROPOSED ERECTION OF TWO DETACHED DWELLINGS WITH GARAGES. 2 OLD HOUGHTON ROAD, HARTFORD

Thank you for referring the above application which was received on 18 August 2016.

A copy of the subsequent decision notice would be appreciated.

We have reviewed the FRA submitted and have the following comments to make:

The site is currently within defended flood zone 3 of the Environment Agency's Flood Map. However since we previously commented on this planning application in August 2015 we have completed and released the outputs to our Lower Ouse Modelling Project. The outputs of this modelling project now place the site into flood zone 1. The updated Flood Map will be published later this year to reflect these changes.

In light of these changes we have no objection on flood risk grounds to the proposed development in relation to main river flooding though would suggest raising the finished floor levels to 9.55m AOD as stated in the FRA.

All surface water from roofs shall be piped direct to an approved surface water system using sealed downpipes. Open gullies should not be used.

Only clean, uncontaminated surface water should be discharged to any soakaway, watercourse or surface water sewer.

Environment Agency (East Anglia area), Sustainable Places Team, Bromholme Lane, Brampton, Huntingdon, Cambridgeshire, PE28 4NE Email: planning_lialson.anglian_central@environment-agency.gov.uk Customer services line: 03708 506 506



Cont/d..

Where soakaways are proposed for the disposal of uncontaminated surface water, percolation tests should be undertaken, and soakaways designed and constructed in accordance with BRE Digest 365 (or CIRIA Report 156), and to the satisfaction of the Local Authority. The maximum acceptable depth for soakaways is 2 metres below existing ground level. Soakaways must not be located in contaminated areas. If, after tests, it is found that soakaways do not work satisfactorily, alternative proposals must be submitted.

Surface water from roads and impermeable vehicle parking areas shall be discharged via trapped gullies.

Anglian Water Services Ltd. should be consulted by the Local Planning Authority and be requested to demonstrate that the sewerage and sewage disposal systems serving the development have sufficient capacity to accommodate the additional flows, generated as a result of the development, without causing pollution or flooding. If there is not capacity in either of the sewers, the Agency must be reconsulted with alternative methods of disposal.

Site operators should ensure that there is no possibility of contaminated water entering and polluting surface or underground waters.

Yours sincerely

- - - **-**

Mrs Dawn Porter Sustainable Places Planning Advisor

Direct dial 020302 51819 Direct e-mail Planning_Liaison.Anglian_Central@environment-agency.gov.uk

Environment Agency (East Anglia area). Sustainable Places Team, Bromholme Lane, Brampton, Huntingdon, Cambridgeshire, PE28 4NE Email: planning_liaison.anglian_central@environment-agency.gov.uk Customer services line: 03708 506 506





ENGINEERING

Flood Risk Assessment & Sustainable Drainage Strategy for the Proposed Development of 27 Residential Dwellings on Land Off Main Street, Hartford

Contents

- 1 Introduction
- 2 Site Description
- 3 Sources of Potential Flood Risk
- 4 The Proposal
- 6 Sustainable Drainage Strategy
- 6 Assessment
- 7 Conclusion

Appendices

- 1 Site Location Plan
- 2 Environment Agency Flood Map for Planning
- 3 Strategic Flood Risk Assessment Mapping Flood Zones
- 4 Strategic Flood Risk Assessment Mapping Climate Change
- 5 Environment Agency Modelled and Historical Flood Data
- 6 Topographic Survey of the Site and Surrounding Road Network
- 7 Indicative Site Layout
- 8 Indicative Drainage Layout
- 9 Micro Drainage Calculations: Infiltration Discharge
- 10 Micro Drainage Calculations: Greenfield Run Off Rate
- 11 Micro Drainage Calculations: Positive Discharge

1506 - FRA & DS Aug 2018

MTC Engineering (Cambridge) Ltd.

Flood Risk Assessment & Sustainable Drainage Strategy for the Proposed Development of 27 Residential Dwellings on Land Off Main Street, Hartford

1 Introduction

- 1.1 MTC Engineering (Cambridge) Limited has been asked to provide a Flood Risk Assessment and Sustainable Drainage Strategy in respect of the proposed residential redevelopment of approximately 1.2Ha of land off Main Street, Hartford, on behalf of Messrs. N Price and E Howson.
- 1.2 This Flood Risk Assessment and Sustainable Drainage Strategy is based on the following information:-
- 1.2.1 Site survey by ASC Surveys Limited.
- 1.2.2 Environment Agency Modelled and Historical Flooding Data;
- 1.2.3 Huntingdonshire District Council Strategic Flood Risk Assessment;
- 1.2.4 Proposed Site Layout by Brown & Co;
- 1.2.5 Cambridgeshire County Council Surface Water Drainage Guidance for Developers;
- 1.2.6 British Geological Survey information.
- 1506 FRA & DS Aug 2018 1

- 1.3 All the comments and opinions contained in this report including any conclusions are based on the information available to MTC Engineering (Cambridge) Ltd. during our investigations. The conclusions drawn could therefore differ if the information is found to be inaccurate, incomplete or misleading. MTC Engineering (Cambridge) Ltd. accept no liability should this prove to be the case, nor if additional information exists or becomes available with respect to this site.
- 1.4 MTC Engineering (Cambridge) Ltd. makes no representation whatsoever concerning the legal significance of its findings or any other matters referred to in the following report. Except as otherwise requested by the client, MTC Engineering (Cambridge) Ltd. are not obliged and disclaim any obligation to update the report for events taking place after the Assessment was undertaken.
- 1.5 This report is a Flood Risk Assessment and Sustainable Drainage Strategy relating to flooding and drainage issues associated with the proposed development. The information presented and conclusions drawn are based on statistical data and are for guidance purposes only. This report provides no guarantee against flooding of the study site or elsewhere, nor as to the absolute accuracy of water levels, flow rates and associated probabilities quoted.

2 Site Description

- 2.1 The Site is located on the southeastern side of Main Street (the B1514) and western side of the A1123, in eastern Hartford.
- 2.2 The site is approximately square in shape, occupies an area of approximately 1.2Ha and is currently occupied by an agricultural field. It is allocated for the development of approximately 30 homes (HU 9) in Huntingdonshire's Local Plan to 2036: Proposed Submission 2017.
- 2.3 To the northwest the site is bound by Main Street, past which lies residential development off Owl Way. Main Street is generally about a metre or so higher than the northern part of the site, with the lowest section of Main Road present on the stretch between the roundabout junction with the A1123 at the northern corner of the site and junction with Old Huntingdon Road to the west of the site being 9.8 metres above Ordnance Datum (AOD) at the location of the existing site access. The majority of Main Road this stretch of Main Road is at levels of between 10 and 10.5 metres AOD.
- 2.4 To the northeast the site is bound by the A1123, past which lies open agricultural land and also Hartford Lake which is about 300 metres east of the site. The A1123 is again embanked above adjacent land, falling from a level of almost 11 metres AOD at the junction with Main Street at the northern corner of the site to a level of about 9.6 metres AOD at the junction with Old Houghton Road (now a cycleway/bus route only) to the southeast of the site.
- 2.5 To the south and east of the site lies number 2 Houghton Road and a training centre which are on the northern/eastern side of Old Houghton Road, along with some further agricultural land. West past Old Houghton Road lies existing residential development off The Grove, with the main body of Hartford lying to the west of the site. South past Houghton Road lies some agricultural land and then the River Great Ouse which flows in an easterly direction approximately 300 metres south of the site.

- 2.6 Old Houghton Road runs in a southerly direction from Main Street then easterly direction to the A1123, although the eastern part of Old Houghton Road in now only used as a bus route and cycleway. The southern section of Old Houghton Road is at a level of about 9.5 metres AOD, although there is a bank along the northern side of the majority of this section to levels of about 10.3 metres. Old Houghton Road then rises in a northerly direction to levels of about 10.7 metres at the junction with Main Street.
- 2.7 As such Main Street, the A1123, and Old Houghton Road form a continuous embankment to a minimum level of about 9.5 metre AOD around the triangle of land made up of the site, number 2 Old Houghton Road, the training centre, and other agricultural land, with the majority of this land being at a slightly lower level than these roads.
- 2.8 The site itself falls in a southeasterly direction from levels of above 9 metres AOD in the northern area adjacent to Main Road to levels of about 8.6/8.7 metres AOD along the southeastern boundary.
- 2.9 A small drain runs along the northeastern boundary of the site in a southerly direction, having flowed beneath Hartford Road through a 450mm culvert. This drain then flows through a short length of dual pipe (about 600mm diameter) at the eastern corner of the site, then continues southeast along the southern side of the A1123 before flowing east beneath the A1123/Old Houghton Road through a dual 600mm pipe. Environment Agency defences located at the downstream side of this outfall prevent backflow of flood water in a northerly direction along this drain towards the site.
- 2.10 There is a small pond in the eastern corner of the site, which is thought to be in continuity with ground water levels and created for agricultural use. Whilst there are a few other small drains present in the vicinity of the site these are located outside of the triangle of roads surrounding the site.
- 2.11 There are no further surface water features of note in the vicinity of the site.

2.12 British Geological Survey Mapping indicates that the bedrock geology underlying the site is the Oxford Clay formation, with a superficial geology of river terrace deposits of sand and gravel also present.

3 Sources of Potential Flood Risk

- 3.1 In accordance with The National Planning Policy Framework all forms of flood risk need to be considered in relation to any development.
- 3.2 The first form of flood risk to be considered in respect of The National Planning Policy Framework is fluvial flooding.
- 3.3 The River Great Ouse which flows in an easterly direction approximately 300m south of the site is the only significant source of fluvial flood risk to the site, with the Environment Agency Flood Map for Planning (Appendix 2) indicating that the site lies primarily within defended Flood Zone 3a but with small areas in the northern part of the site being in Flood Zone 2.
- 3.4 The Huntingdonshire District Council Strategic Flood Risk Assessment map (Appendix 3) however indicates that the site lies entirely in Flood Zone 2 with none of the site or surrounding land being classified as defended Flood Zone 3.
- 3.5 The Environment Agency Flood Map is currently based upon model data from 2016, whereas the Strategic Flood Risk Assessment was produced in 2017 using updated modelling and therefore being the most recent available source of flood data is considered to supersede the Environment Agency Flood Map, thus it is considered that the site is classified as Flood Zone 2 not defended Flood Zone 3.
- 3.6 The Strategic Flood Risk Assessment also provides mapping of a 1 in 100 year event with 'central' 25%, 'higher central' 35% and 'upper end' allowances for climate change, as provided in Appendix 4. This mapping shows that the site would remain dry in all of the above events, thus is considered to be at a low risk of flooding during a 1 in 100 year event even with allowance for climate change.
- 3.7 The Environment Agency have supplied modelled flood data for the area, a copy of which is provided in Appendix 5.
- 1506 FRA & DS Aug 2018

6

- 3.8 The node applicable to the site is node EA052349LO0117 at which the 1 in 100 year flood level is 9.06 metres AOD and 1 in 1000 year flood level 9.37m AOD, with the flows at these levels being 99.56 cumecs and 103.84 cumecs respectively.
- 3.9 As can be seen from the survey of the roads surrounding the site (Appendix 5) these provide a raised barrier of a minimum level of about 9.5 metres AOD which is more than 400mm above the modelled 1 in 100 year flood level and about 150mm above the modelled 1 in 1000 year water level.
- 3.10 As such it is not considered that flood water from the River Great Ouse would come over these roads and towards the site under any circumstances in either a 1 in 100 year or 1 in 1000 year fluvial flood event.
- 3.11 Current modelled climate change allowances have not been modelled by the Environment Agency, with the only modelled climate change water level being 9.17m AOD based upon 20% climate change, where the modelled flow was 100.02 cumecs. As the 1 in 100 year flow was 99.56 cumecs, which indicates a flow increase of 0.023 cumecs per % climate change.
- 3.12 As such even in the maximum 65% climate change flood event that requires consideration under current guidelines flows in a 1 in 100 year event would increase by approximately 1.5 cumecs to 101.06 cumecs. As such they would remain more than 2.5 cumecs below the 1 in 1000 year flow that has been modelled, and thus the 1 in 100 year plus 65% climate change water level would be less than the 1 in 1000 year water level of 9.37m AOD.
- 3.13 Given that the site would not flood during the 1 in 1000 year event due to the raised road embankments surrounding the site it would clearly not flood in a 1 in 100 year plus 65% climate change event where the water level is lower. As such the Strategic Flood Risk Assessment mapping which shows that the site would remain dry during a 1 in 100 year plus climate change event is considered to be correct.

7

- 3.14 It should be noted that whilst Environment Agency defences in the area terminate at the eastern end of Old Houghton Road, defences include measures to prevent the backflow of flood water north along the drains in the area including that running beneath Old Houghton Road and along the western side of the A1123 in the vicinity of the site.
- 3.15 As such unless this defence failed flood water would not come back up this watercourse towards the site, thus given the level of adjacent roads protecting the site from flood water coming across land it is considered that the site is fully protected against fluvial flooding from the River Great Ouse in 1 in 100 year, 1 in 100 year plus climate change and 1 in 1000 year flood events.
- 3.16 In the unlikely event that the Environment Agency defence failed and allowed water to flow northwards along the drain running along the western side of the A1123 during a fluvial flood event this would be a slow process due to the twin 600mm pipes restricting the flow capacity, with water gradually beginning to pond in the land to the north of the A1123. Lower lying areas adjacent to the drain would be effected first, with ponding gradually spreading northwards through this triangle of land towards the site.
- 3.17 It is unlikely that water levels in this area of flood plain would actually reach same level as water levels in the Great Ouse Channel under any circumstances, although even if this were to occur during a 1 in 100 year event the northern section of the site would remain dry, whilst the southeastern section would be subject to shallow ponding to a depth of up to about 300mm in the majority of the southern area. During a 1 in 1000 year event the northwestern area of the site would remain dry, with the water level in the southern part being a maximum depth of about 600mm
- 3.18 The Environment Agency have previously confirmed that the site flooded in 1947 however in 1998 whilst flood water was present on the fields to the west on the other side of the A1123 the Environment Agency do not believe the site was effected thus defences appear to have functioned as designed and without issue during this event.

8

- 3.19 The only other fluvial flood risk to the site comes from the small drain along the eastern boundary of the site with the worst case flood risk involving a blockage of either the channel itself or the culvert at the eastern edge of the site.
- 3.20 During any such event water would simply flow south past the blockage before rejoining the drain channel downstream, with the only anticipated impact being a little bit of surface water flooding occurring in the vicinity of the blockage.
- 3.21 Overall it is considered that the risk of fluvial flooding to the site is low with the only significant risk of flooding to the site coming from the potential failure of Environment Agency defences allowing flow in a northerly direction up the drain adjacent to the site. This would result in a gradual filling of the basin formed by the triangle of roads surrounding the site, with the higher parts of the site remaining dry and lower parts possibly subjected to shallow ponding.
- 3.22 The second source of flood risk to be considered in accordance with The National Planning Policy Framework is flooding from the sea.
- 3.23 This site is well inland and with existing ground levels in the order of 9 metres AOD is considered to be at a low risk of flooding from the sea.
- 3.24 The third form of flood risk to be considered in respect of The National Planning Policy Framework is flooding from land.
- 3.25 Intense rainfall, often of short duration, that is unable to soak into the ground or enter drainage systems can quickly run off land and result in local flooding. In developed areas, this flood water can be polluted with domestic sewage with foul sewer surcharge and overflow. Local topography and built form can have a strong influence on the direction and depth of flow. The design of development down to a micro level can influence or exacerbate this. Overland flow paths need to be taken into account in development to minimise the risk of flooding from overland flow.

- 3.26 The A1123 and Old Houghton Road provide embanked barriers against any overland flow coming towards the site from the east, south, or west.
- 3.27 Overland flow could potentially come southeast onto Main Street from the residential development to the north, however much of this area is garden space rather than impermeable hence overland flows are less likely to develop, whilst any flows that did develop would likely either enter highway drainage systems or be channeled along the local road network by raised kerbs.
- 3.28 In the event that any overland flow did come onto the site from Main Road this would likely be at the low point in Main Road at the existing site access, and any such flow would simply be across the site in a southeasterly direction and into the drain along the eastern boundary of the site without having a significant impact upon the site, other than the potential forming of shallow ponding at low spots on the site such as at the existing pond in the southeastern corner of the site.
- 3.29 The surface water flood map shows that the only area of ponding that may occur on the site in a 'high risk' 1 in 30 year event being an extremely small area of shallow flooding in the southeastern corner of the site at the low spot/pond.
- 3.30 In a 'medium risk' 1 in 100 year event the extent of flooding would be a little greater in the southeastern area of the site, however other than at the existing pond the depth of water would remain below 300mm.
- 3.31 In a 'low risk' 1 in 1000 year event the extent of flooding would again increase, with comparison of flood extents and levels on the site survey indicating a ponded water level of approximately 8.9m AOD.
- 3.32 As such the overall the majority of the site is considered to be at only a low or very low risk of flooding from surface water, however adequate steps will be taken to ensure that the proposed development is adequately protected against any potential risk of surface water flooding as detailed in Section 4.
- 1506 FRA & DS Aug 2018 10

- 3.33 The fourth form of flood risk to be considered in accordance with The National Planning Policy Framework is flooding from rising groundwater.
- 3.34 Groundwater flooding occurs when water levels in the ground rise above surface elevations. It is most likely to occur in low lying areas underlain by permeable rocks (aquifers). These may be extensive, regional aquifers, such as chalk or sandstone, or may be localised sands and river gravels in valley bottoms underlain by less permeable rocks. Water levels below the ground rise during wet winter months, and fall again in the summer as water flows out into rivers. In very wet winters, rising water levels may lead to the flooding of normally dry land.
- 3.35 Geological Mapping indicates that the site is underlain by a bedrock geology of clay which would not have a water table, however a perched water table may be present in the overlying superficial geology of sand and gravels.
- 3.36 Based upon the pond in the eastern corner of the site which is likely to be in continuity with ground water levels this indicates a water level of about 7.7 metres at the site at the time of survey, which is about a metre below most site levels.
- 3.37 Under normal circumstances it is anticipated that any outflow of groundwater would be directly to the River Great Ouse or result in the development of spring lines in the lower lying land to the south of Old Houghton Road.
- 3.38 During a fluvial flood event on the River Great Ouse however it is possible that ground water levels would rise at the site and it is possible that some outflow could occur, however the impact upon the site would be less than that which would occur in the event that Environment Agency defences failed during a 1 in 100 year plus climate change fluvial flood event or 1 in 1000 year flood event, whilst there was no recorded groundwater flooding occurring at the site during the 1998 event when water was present in surrounding fields.

- 3.39 The fifth form of flood risk to be considered in accordance with the National Planning Policy Framework is the risk of flooding from blocked, overloaded, or burst sewers and water mains.
- 3.40 Should any sewer or water main block, become overloaded, or burst on Main Road any water which came on to the site would likely do so in the vicinity of the existing access, and would simply flow across the site in a south easterly direction and into the drain along the eastern boundary of the site without having a significant impact upon the site.
- 3.41 The last form of flood risk to be considered in accordance with the National Planning Policy Framework is flooding from reservoirs, canals or other artificial sources.
- 3.42 Grafham Water lies about 11km southwest of the site, and should its dam burst water would flood down Diddington Brook to the River Great Ouse where it would occupy much of the flood plain of the River Great Ouse both upstream and downstream of this point.
- 3.43 Environment Agency mapping indicates that the flood extent in such an event would be similar to a 1 in 100 year fluvial flood event on the River Great Ouse in the vicinity of the site, however makes no allowance for defences and it is anticipated that the fluvial defences and raised roads in the vicinity of the site would ensure that the site remained dry during any such event.
- 3.44 Further to the above Grafham Water is owned and maintained by Anglian Water Services Ltd, thus it is anticipated that the dam will remain well maintained and its risk of failure is low.
- 3.45 There are no further artificial sources of flood risk to the site and the overall risk of flooding to the site from artificial sources is considered to be low.

4 The Proposal

- 4.1 The proposal involves the outline Planning Application for the residential development of the site with 27 dwellings, as shown by the indicative site layout provided in Appendix 7.
- 4.2 Overall it is considered that the flood risk to the site by any means is low, with the site being defended against flooding by the surrounding embankments. Even in the event that Environment Agency measures to prevent backflow were to fail, flow beneath these embankments would be restricted by the twin 600mm culvert, and it is anticipated that water levels that would occur on site would remain significantly below water levels in the main River Great Ouse channel.
- 4.3 Therefore the minimum finished floor level of all dwellings will be set at above 9.37 metres AOD which is equivalent to the 1 in 1000 year water level on the River Great Ouse channel which is higher than the 1 in 100 year plus 65% climate change water level and higher than any water level likely to develop on site under any circumstances.
- 4.4 It is not considered that any further flood resistant or resilient construction is required at the site.
- 4.5 The raised floor levels will ensure that the proposed dwellings are adequately protected against flooding from any other potential source including flooding from surface water where the maximum water level anticipated during a 1 in 1000 year event is approximately 8.9m AOD.
- 4.6 The superficial geology will likely provide acceptable infiltration rates for infiltration systems to be used as a means of drainage at the proposed development. Infiltration testing in accordance with BRE 365 will therefore take place to fully determine infiltration rates once outline planning permission has been granted and if acceptable infiltration rates are achieved then all surface water discharge from the development will be to infiltration systems designed in accordance with CIRIA Report 156.

- 4.7 In the event that either acceptable infiltration rates are not achieved or groundwater levels are too high to allow infiltration drainage to be used then surface water drainage will be via a positive system discharging to the adjacent ditch system running along the eastern boundary of the site, with discharge rates restricted to a maximum discharge rate of 2.0 liters per second during all events up to and including a 1 in 100 year plus 40% climate change event.
- 4.8 The outline Surface Water Drainage Strategy detailed in Section 5 has therefore been developed in compliance with all current relevant local and national guidance, with full detailed drainage design to be completed in line with this strategy and submitted for approval at the detailed design phase once outline planning permission is granted.
- 4.9 Foul drainage from the proposed development will either be to the existing foul sewerage network, via a pumped system if necessary, or to a package treatment plant discharging to the adjacent drain with all necessary discharge consents/permits obtained from relevant bodies such as the Environment Agency.

5 Sustainable Drainage Strategy

5.1 **Point of Discharge and Discharge Rate**

- 5.1.1 In line with the Drainage Hierarchy, surface water should be discharged to the ground via infiltration systems where feasible. Whilst the site is underlain by a bedrock sandstone geology which is largely permeable, the superficial geology is a much lower permeability geology in which infiltration systems are unlikely to prove feasible.
- 5.1.2 Infiltration testing in line with BRE365 will however be carried out once conditional planning permission has been granted, and if acceptable rates obtained then all surface water from the proposed development will be drained via infiltration systems.
- 5.1.3 $5x10^{-6}$ m/s is generally considered the lowest rate at which infiltration systems provide an acceptable means of surface water discharge, thus if rates below this are obtained during testing then the second preferable method of discharge in line with the Drainage Hierarchy is discharge to a surface watercourse.
- 5.1.4 If acceptable infiltration rates are not achieved and a positive discharge solution is required then discharge will be to the watercourse along the northeastern boundary of the site, with post development discharge rates will be restricted to a maximum discharge rate of 2.0 l/s during all rainfall events up to and including a 1 in 100 year plus 40% climate change event.
- 5.1.5 As such regardless of the infiltration rates obtained during testing the proposed development can be drained in line with rather the first or second method required by the Drainage Hierarchy.
- 5.1.6 It is therefore considered appropriate to require full detailed infiltration testing at the detailed design phase rather than current planning application stage, with this information to be secured by planning condition.

5.2 Drainage Areas and Attenuation Volumes

- 5.2.1 An indicative drainage area plan is provided in Appendix 8, which shows that the total post development roof area of the new buildings is anticipated to be approximately 2,020m², with approximately 2,130m² of shared access and parking areas, and 980m² of road areas. As such the total post development drained area will be approximately 0.513Ha in total.
- 5.2.2 Based upon the minimum feasible infiltration rate of 5×10^{-6} m/s (0.018m/hr), the Micro Drainage calculations (Appendix 9) indicate that a base depth of 320mm beneath the parking areas and access areas to be permeably surfaced (with 30% void space) would be sufficient to accommodate run off from the 0.415Ha area roof and permeable accesses/parking areas during a 1 in 100 year plus 40% climate change event. Alternatively dependent upon the final detailed design the base thickness of the paving may be reduced, with cellular units such as aquacell instead used beneath some areas.
- 5.2.3 Infiltration calculations also indicate that the adoptable highway area (for which the Local Highway Authority are unlikely to accept permeable paving) could be successfully drained by an infiltration basin with a base are of 61.5m² and area of 190.5m² as shown on the indicative drainage layout in Appendix 8.
- 5.2.4 As such should an infiltration rate of 5×10^{-6} m/s be achieved during testing be achieved then the full post development drained area can be drained by infiltration. Should a rate higher than 5×10^{-6} m/s be achieved during testing then a reduced area/depth pond could be provided when detailed design takes place, thus the indicative pond shown is considered the worst case in terms of land take, and the base depth to permeable paving is considered to be worst case.
- 5.2.5 In the event that following testing rates are less than 5×10^{-6} m/s and a positive discharge is required, the Micro Drainage Calculations provided in Appendix 10 show that the QBAR greenfield discharge rate from this area is 1.3 litres per second (l/s), with the 1 in 1, 1 in 30, and 1 in 100 year discharge rates being 1.11/s, 3.21/s and 4.71/s respectively.
- 1506 FRA & DS Aug 2018

- 5.2.6 Sewers for Adoption 7th Edition indicates that the minimum diameter flow control generally accepted by undertakes is 75mm. The lowest discharge rate that can be feasibly achieved using such a flow control is 2 l/s, thus discharge from the post development site would be restricted to a maximum of 2 l/s during all rainfall events upto and including a 1 in 100 year plus 40% climate change event.
- 5.2.7 Whist 2 l/s is slightly above greenfield discharge rates, it is less than two thirds the existing 1 in 30 year greenfield rate and less than half the 1 in 100 year greenfield rate. As such the flow restriction proposed will reduce flows during more extreme rainfall events when surrounding drainage infrastructure is closest to capacity thereby providing a benefit in extreme events and reducing the downstream risk of flooding in these events.
- 5.2.8 The Micro Drainage calculations provided in Appendix 11 indicate that to attenuate discharge from the full post redevelopment area of 0.513Ha to 2.0l/s during a 1 in 100 year plus 40% climate change event will require an attenuation volume of about 347m³.
- 5.2.9 The pond shown on the indicative drainage layout provided in Appendix 11 will provide approximately 63m³ of attenuation, whilst assuming a base thickness of 300mm to the permeable paving area with 30% void space would provide a further 192m³ of attenuation. The remaining 93m³ of attenuation required will be provided by using 250m² of cellular storage beneath shared/private driveway areas that are permeably surfaced, which based upon aquacell units with 0.4m depth and 95% void space would provide 95m³ of attenuation. As such the attenuation required can be comfortable accommodated at the proposed development.
- 5.2.10 The outline calculations provided clearly demonstrate that post development surface water discharge will either be to infiltration if suitable rates are obtained during testing or can be restricted to a maximum rate of 2.0l/s during all events up to and including a 1 in 100 year plus 40% climate change rainfall event.

5.2.11 Full detailed design of the surface water drainage and attenuation systems will therefore only take place once planning approval has been granted and the layout finalized, and will be submitted for approval at the conditional discharge stage.

5.3 SuDS Systems Proposed at Development

- 5.3.1 Living/green roof systems are a preferred SuDS technique, given that they are a flood reduction measure, reduce pollution through filtration, and provide a landscape and wildlife benefit. In this instance however living roofs will not prove feasible, firstly as the dwellings are likely to have pitched roofs and secondly as maintenance requirements are onerous for single dwelling owners.
- 5.3.2 Water re-use systems such as rainwater harvesting and water butts that would allow rainwater to be re-used for purposed such as irrigation may be provided at the development. This will however only be confirmed at the detailed design stage, whilst any storage provided within such systems (which would overflow to the main surface water drainage network) will not be counted towards that required to accommodate the design rainfall event as such system may be full at the time the rainfall event occurs.
- 5.3.3 Basins and ponds are considered preferred SuDS features as they provide both a flood and pollution reduction measure along with landscape and wildlife benefits.
- 5.3.4 Given the size of the site there is sufficient area in which to incorporate an infiltration/attenuation pond, which will be provided in the low eastern area of the site to enable drainage by gravity as indicated on the indicative drainage plan provided in Appendix 8.
- 5.3.5 Permeable paving is a SuDS technique that is appropriate to use at most developments, and provides both a flood reduction benefit due to the attenuation provided in the base and a pollution reduction benefit due to the filtration of water as is passes through the permeable surfacing.

5.3.6 Permeable paving will therefore be used on all private access and parking areas at the development. At present the Local Highway Authority will not adopt permeable access roads, thus it is anticipated that the main access road will be impermeably surfaced, however if the Local Highway Authority position changes prior to the detailed application/design being undertaken then the main access road will also be permeably surfaced.

5.4 SuDS Treatment Stages

- 5.4.1 All surface water will receive an appropriate level of treatment in line with requirements prior to discharge to the surface water sewer network.
- 5.4.2 Drainage from all external hard standing/access areas which will be lightly trafficked requires two treatment stages prior to discharge. For the private access areas which will be permeably surfaced the first treatment stage will be via filtration through the permeable surfacing and second stage being filtration through the membrane (such as terram) in which the base layer would be wrapped.
- 5.4.3 For impermeable areas of adoptable highway the first treatment stage will therefore be through a traditional drainage system incorporating measures such as trapped gulleys, whilst the second stage will be via settlement and adsorption in the infiltration/attenuation basin to be provided.
- 5.4.4 Surface water from the roofs is considered clean discharge thus requires one treatment stage only prior to discharge, which will be provided by filtration through the membrane such as terram in which the base layer of the permeable paving will be used, whilst if a positive discharge is required an additional stage would also be provided by means of settlement and adsorption in the infiltration/attenuation pond.
- 5.4.5 All surface water will therefore receive the required number of treatment stages prior to discharge.

5.5 Maintenance of SuDS Systems

- 5.5.1 All drainage systems serving single dwellings only will be the responsibility of the dwelling owner to maintain.
- 5.5.2 Drainage systems serving multiple dwellings will likely be the responsibility of the management company set up to maintain communal areas of the development to maintain, with funding provided by the ground rent/service charge to be levied on dwellings.
- 5.5.3 The possible alternative is that sewage undertakers will be accepting SuDS systems by the time detailed design takes place (Sewers for Adoption 8 which covers adoption of SuDS is likely to be released and implemented in the near future). If this happens prior to detailed design and construction then the SuDS systems may be offered for adoption rather than maintained by a management company.
- 5.5.4 A full maintenance plan will be produced at the detailed design phase to all relevant parties once conditional planning approval has been granted covering all drainage systems at the site to ensure that relevant parties are aware of their responsibilities and the maintenance requirements of the systems provided.
- 5.6 Full detailed design of the surface water drainage system serving the development will only take place once conditional planning approval has been granted, with provision of the full detailed drainage design and associated information such as infiltration test results and maintenance plans to be secured by appending an appropriate planning condition to any planning approval granted.
- 5.7 This will be based on this outline Sustainable Drainage Strategy, which clearly demonstrates that the proposed redevelopment can be drained in accordance with all national and local requirements and that the design 1 in 100 year plus 40% climate change rainfall event can be dealt with on site without having an adverse impact upon the off-site risk of flooding.
- 1506 FRA & DS Aug 2018

6 Assessment

- 6.1 The proposal involves erection of 27 dwellings on land off Main Street, Hartford.
- 6.2 The site is shown as lying in Flood Zone 2 on the Strategic Flood Risk Assessment, and in defended Flood Zoe 3a on the Environment Agency Flood Map for Planning.
- 6.3 As the Strategic Flood Risk Assessment is based upon more recent hydraulic modelling than the Flood Map for Planning, thus is considered to represent the most up to date classification of the site, which is therefore considered to lie in Flood Zone 2.
- 6.4 Under the National Planning Policy Framework the proposed use is classified as a "more vulnerable" use. This use is appropriate in Flood Zone 2 without the need for an Exception Test, however a Sequential Test may be required.
- 6.5 The site has an allocation (HU 9) in Huntingdonshire's Local Plan to 2036: Proposed Submission 2017 for residential development, thus the Sequential Test has already been considered and has been passed by the proposed development. No further Sequential Test information is therefore required in this instance.
- 6.6 All the sources of flood risk to the proposed development have been considered in Section 3, and the only significant risk of flooding comes from the River Great Ouse.
- 6.7 The modelled in channel 1 in 100 year flood level is 9.06 metres AOD and 1 in 1000 year flood level 9.37m AOD, with the 1 in 1000 year flood level considered to exceed the 1 in 100 year plus 65% climate change level as it involves higher flows.
- 6.8 Surrounding road levels are significantly above these levels, whilst the Environment Agency have backflow prevention systems in place to prevent flooding back onto the beneath embankments from drains in the area. As such even if water could get onto the site water levels would be significantly lower than the modelled in channel levels referred to above.

- 6.9 The minimum floor level of the proposed dwellings will in any case be set at 9.37 metres AOD, which is equivalent to the 1 in 1000 year water level on the River Great Ouse channel which is higher than the 1 in 100 year plus 65% climate change water level and higher than any water level likely to develop on site under any circumstances.
- 6.10 It is not considered that any further flood resilient or resistant construction is required in this instance.
- 6.11 Surface water drainage from the proposed development will be to infiltration systems subject to satisfactory infiltration rates being achieved during testing and groundwater levels not being too high. If infiltration systems cannot be used as a means of surface water drainage then a positive system with attenuation and a flow control limiting discharge to the adjacent drain a maximum rate of 2.0 litres per second during all events upto and including a 1 in 100 year plus 40% climate change event.
- 6.12 Further details in relation to surface water drainage will be provided at the detailed design stage, with the outline drainage strategy provided in Section 5 clearly demonstrating that the proposed development can be drained in line with all local and national requirements and without having an adverse impact upon the off-site risk of flooding.
- 6.13 Foul drainage from the proposed development will be either to the existing foul network of to a package treatment plant discharging to the adjacent drain with all necessary permits and consents to be obtained.

7 Conclusion


- 7.1 The proposal involves the development of 27 residential dwellings on land off Main Street, Hartford, as shown on the indicative layout provided in Appendix 8.
- 7.2 The site lies in Flood Zone 2 based upon the Strategic Flood Risk Assessment which is based upon more recent modelling than the Environment Agency Flood Map for Planning.
- 7.3 The Exception Test is not required for 'more vulnerable' development in Flood Zone2, whilst the site has an allocation in the Local Plan (HU 9) thus has already been considered to pass the Sequential Test.
- 7.4 Surveyed levels demonstrate that the roads surrounding the site on all sides are significantly above the modelled flood level during a 1 in 100 year event of 9.06m AOD and 1 in 1000 year water level of 9.37m AOD (considered to be higher than any 1 in 100 year plus climate change level. Environment Agency defences prevent the flow of flood water back up adjacent drains and the site is therefore fully defended against a 1 in 100 year and 1 in 1000 year event on the River Great Ouse.
- 7.5 In the unlikely event that the defences fail the finished floor level of the proposed dwellings will be set at a minimum height of 9.37 metres AOD which is the same as the modelled 1 in 1000 year flood level on the River Great Ouse which is a higher level than would occur on site in the unlikely event that defences failed and allowed water to come onto the site.
- 7.6 Surface water drainage will be to infiltration systems if acceptable rates are achieved in testing or to a positive system with discharge restricted to a maximum rate of 2 litres per second during all events upto and including a 1 in 100 year plus 40% climate change rainfall event, as fully detailed within the outline sustainable drainage strategy provided in Section 5.

- 7.7 The surface water drainage strategy clearly demonstrates that the site can be drained in line with all relevant local and national guidance and without adversely impacting the off-site risk of flooding. It is therefore appropriate to secure the full detailed drainage design by means of appending an appropriate planning condition to any approval granted.
- 7.8 There are no flood or drainage related grounds under the National Planning Policy Framework on which to oppose the erection of 27 dwellings on land off Main Road, Hartford.

APPENDIX 1

SITE LOCATION PLAN

1506 – FRA & DS Aug 2018



APPENDIX 2

ENVIRONMENT AGENCY FLOOD MAP FOR PLANNING



Flood map for planning

Your reference **1506**

Location (easting/northing) C 525993/272913 12

Created **17 Aug 2018 3:17**

Your selected location is in flood zone 3 – an area with a high probability of flooding that benefits from flood defences.

This means:


- you may need to complete a flood risk assessment for development in this area
- you should ask the Environment Agency about the level of flood protection at your location and request a Flood Defence Breach Hazard Map (You can email the Environment Agency at: enquiries@environment-agency.gov.uk)
- you should follow the Environment Agency's standing advice for carrying out a flood risk assessment (find out more at www.gov.uk/guidance/flood-risk-assessmentstanding-advice)

Notes

The flood map for planning shows river and sea flooding data only. It doesn't include other sources of flooding. It is for use in development planning and flood risk assessments.

This information relates to the selected location and is not specific to any property within it. The map is updated regularly and is correct at the time of printing.

The Open Government Licence sets out the terms and conditions for using government data. https://www.nationalarchives.gov.uk/doc/open-government-licence/version/3/



© Environment Agency copyright and / or database rights 2018. All rights reserved. © Crown Cpgyeights and database right 2018. Ordnance Survey licence number 100024198.

APPENDIX 3

STRATEGIC FLOOD RISK ASSESSMENT MAPPING – FLOOD ZONES

SFRA 2017 map

Please refer to the SFRA report 2017 A for explanations of the information shown on this map.

Map Legend

Flood Zones	Flood Zone 2	Flood Zone 3a	Flood Zone 3b	
Climate Change Flood Risk	Central	Higher Central	Upper End	
Updated Flood Map for Surface Water	30 year extent	100 year extent	1,000 year extent	
Areas Susceptible to Ground Water Flooding	■ ≥ 75%	≥ 50% < 75%	≥ 25% < 50%	< 25%
Flood Warning Coverage	Flood warning area			

- Flood Zones Climate Change Flood Risk Updated Flood Map for Surface Water
- Areas Susceptible to Groundwater Flooding Elood Warning Coverage



APPENDIX 4

STRATEGIC FLOOD RISK ASSESSMENT MAPPING - CLIMATE CHANGE

SFRA 2017 map

Please refer to the SFRA report 2017 A for explanations of the information shown on this map.

Map Legend

Flood Zones	Flood Zone 2	Flood Zone 3a	Flood Zone 3b	
Climate Change Flood Risk		Higher Central	Upper End	
Updated Flood Map for 30 year extent Surface Water		100 year extent	1,000 year extent	
Areas Susceptible to Ground $\geq 75\%$ Water Flooding		≥ 50% < 75%	≥ 25% < 50%	< 25%
Flood Warning Coverage	Flood warning area			

- Flood Zones 🗷 Climate Change Flood Risk 🗉 Updated Flood Map for Surface Water
- Areas Susceptible to Groundwater Flooding Elood Warning Coverage



APPENDIX 5

ENVIRONMENT AGENCY MODELLED AND HISTORICAL FLOOD DATA

creating a better place



Emily Fell MTC Engineering (Cambridge) Ltd Our ref Date EAn2018/73180 14 February 2018

Dear Emily

Enquiry regarding Product 4 for Main Street, Hartford

Thank you for your enquiry which was received on 17 January 2018.

We respond to requests under the Freedom of Information Act 2000 and Environmental Information Regulations 2004.

The information we hold and a copy of the Flood Risk Assessment (FRA) advisory note is attached to my email. There are no defences in the area which would protect this property.

Informatives & Caveats

Limited Modelled Extents Provided - We have only provided a limited number of modelled flood extents for clarity. If you require further AEP extents we will be happy to provide them.

Historic Flooding - The historic flood map is an indicative outline of areas which have flooded. Not all properties within this area will have flooded.

AEP - Annual Exceedance Probability - The probability of a given event to occur in any one year. Please note that this is not a return period.

Climate Change Allowances - Please note that the 1%+CC AEP flood level in the above table will be based on the 1% annual probability flood event including an additional 20% increase in peak flows to account for climate change impacts. We have released new guidance on climate change allowances for the purpose of flood risk assessments, which is available on our website at https://www.gov.uk/guidance/flood-risk-assessments-climate-change-allowances. You may need to undertake further assessment / modelling of future flood risk using different climate change allowances to ensure your assessment of future flood risk is based on the best available evidence.

If you have any queries regarding our data please contact the Flood and Coastal Risk Management team on 0208 474 5245.



Name	Product 4
Description	Detailed Flood Risk Assessment Map centred on Main Street, Hartford
Licence	Open Government Licence
Information Warnings	None
Information Warning - OS background mapping	The mapping of features provided as a background in this product is © Ordnance Survey. It is provided to give context to this product. The Open Government Licence does not apply to this background mapping. You are granted a non-exclusive, royalty free, revocable licence solely to view the Licensed Data for non-commercial purposes for the period during which the Environment Agency makes it available. You are not permitted to copy, sub-license, distribute, sell or otherwise make available the Licensed Data to third parties in any form. Third party rights to enforce the terms of this licence shall be reserved to OS.
Attribution	Contains Environment Agency information © Environment Agency and/or database rights.
	Contains Ordnance Survey data © Crown copyright 2017 Ordnance Survey 100024198.

Data Available Online

Many of our flood datasets are available online:

- Flood Map For Planning (<u>Flood Zone 2</u>, <u>Flood Zone 3</u>, <u>Flood Storage Areas</u>, <u>Flood Defences</u>, <u>Areas Benefiting from Defences</u>)
- Risk of Flooding from Rivers and Sea
- Historic Flood Map
- <u>Current Flood Warnings</u>

Additional information

Please be aware that we now charge for planning advice provided to developers, agents and landowners. If you would like advice to inform a future planning application for this site then please complete our <u>https://www.gov.uk/government/publications/pre-planning-application-enquiry-form-preliminary-opinion</u> and email it to our Sustainable Places team at: <u>planning.brampton@environment-agency.gov.uk</u>. They will initially provide you with a free response identifying the following:

- the environmental constraints affecting the proposal;
- the environmental issues raised by the proposal;
- the information we need for the subsequent planning application to address the issues identified and demonstrate an acceptable development;
- any required environmental permits.

East Anglia Area

Ipswich Öffice, Iceni House, Cobham Road, Ipswich, Suffolk, IP3 9JD Brampton Office, Bromholme Lane, Brampton, Huntingdon, PE28 4NE General Enquiries: 03708 506506 Email: <u>enquiries@environment-agency.gov.uk</u> Website: <u>https://www.gov.uk/government/organisatiops/environment-agency</u> If you require any further information from them (for example, a meeting or the detailed review of a technical document) they will need to set up a charging agreement. Further information can be found on our <u>website</u>.

Please note we have published revised climate change allowances, which are available online. These new allowances will need to be reflected in your Flood Risk Assessment. If you want to discuss this please call our Sustainable Places team on 020 8474 5242.

Please get in touch if you have any further queries or contact us within two months if you'd like us to review the information we have sent.

Yours sincerely

Karen Brown

Karen Brown

Customers and Engagement Officer

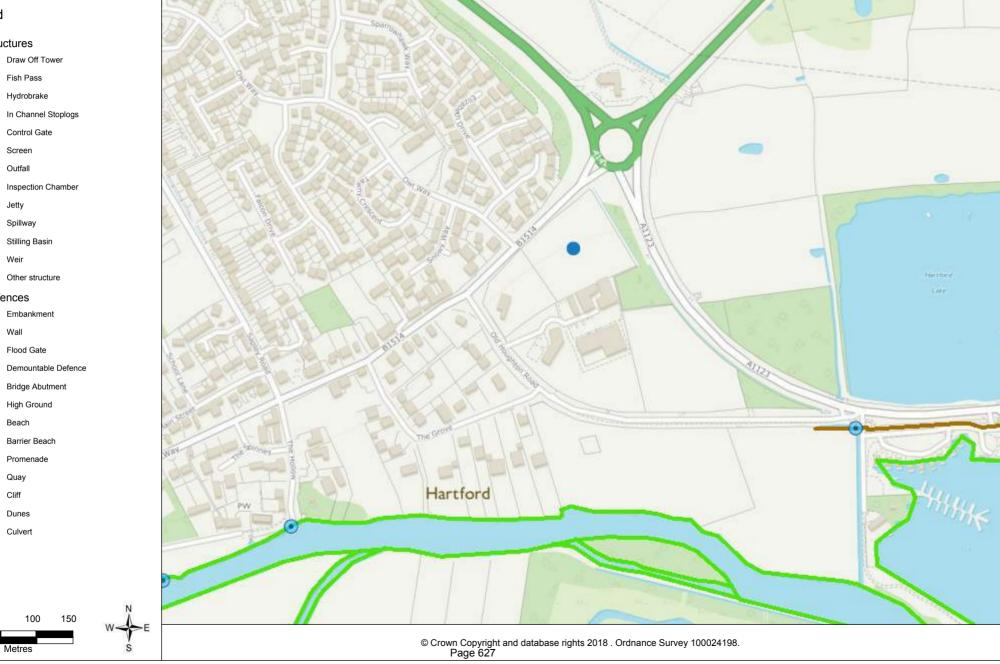
Direct dial: 02030 255472

P4 73180 Hartford PE29 1XU




Legend Structures Draw Off Tower Fish Pass 0 Hydrobrake In Channel Stoplogs Control Gate 0 Screen Outfall Inspection Chamber 0 0 Jetty Spillway 0 Stilling Basin Weir 0 Other structure ۲ Defences Embankment Wall Flood Gate Demountable Defence Bridge Abutment High Ground Beach Barrier Beach Promenade Quay Cliff Dunes Culvert

0




Defended Climate Change Model Flood Outlines centred on Land at Main Street, Hartford, PE29 1XU NGR TL 25997 72909. Ref 73180 Created on 08 February 2018.



© Environment Agency copyright and / or database rights 2018. All rights reserved. © Grown Copyright and database right. All rights reserved. Environment Agency, 100026380, 2018. Contact Us: National Customer Contact Centre, PO Box 544, Rotherham, S60 1BY. Tel: 03708 506 (Mon-Fri 8-6). Email: enquiries@environment-agency.gov.uk

Defended Model Flood Outlines centred on Land at Main Street, Hartford, PE29 1XU. NGR TL 25997 72909. Ref 73180 Created on 08 February 2018.



© Environment Agency copyright and / or database rights 2018. All rights reserved. © Grown Copyright and database right. All rights reserved. Environment Agency, 100026380, 2018. Contact Us: National Customer Contact Centre, PO Box 544, Rotherham, S60 1BY. Tel: 03708 506 506 (Mon-Fri 8-6). Email: enquiries@environment-agency.gov.uk

Flood risk assessments: Climate change allowances

Application of the allowances and local considerations

East Anglia; Essex, Norfolk, Suffolk, Cambridgeshire and Bedfordshire

1) The climate change allowances

The National Planning Practice Guidance refers planners, developers and advisors to the Environment Agency guidance on considering climate change in Flood Risk Assessments (FRAs). This guidance was updated in February 2016 and is available on Gov.uk. The guidance can be used for planning applications, local plans, neighbourhood plans and other projects. It provides climate change allowances for peak river flow, peak rainfall, sea level rise, wind speed and wave height. The guidance provides a range of allowances to assess fluvial flooding, rather than a single national allowance. It advises on what allowances to use for assessment based on vulnerability classification. flood zone and development lifetime.

2) Assessment of climate change impacts on fluvial flooding

Table A below indicates the level of technical assessment of climate change impacts on fluvial flooding appropriate for new developments depending on their scale and location. This should be used as a guide only. Ultimately, the agreed approach should be based on expert local knowledge of flood risk conditions, local sensitivities and other influences. For these reasons we recommend that applicants and / or their consultants should contact the Environment Agency at the preplanning application stage to confirm the assessment approach, on a case by case basis. Table A defines three possible approaches to account for flood risk impacts due to climate change, in new development proposals:

- Basic: Developer can add an allowance to the 'design flood' (i.e. 1% annual probability) peak levels to account for potential climate change impacts. The allowance should be derived and agreed locally by Environment Agency teams.
- Intermediate: Developer can use existing modelled flood and flow data to construct a stagedischarge rating curve, which can be used to interpolate a flood level based on the required peak flow allowance to apply to the 'design flood' flow.
- Detailed: Perform detailed hydraulic modelling, through either re-running Environment Agency hydraulic models (if available) or construction of a new model by the developer.

VULNERABILITY	FLOOD	DEVELOPMENT TYPE			
CLASSIFICATION	ZONE	MINOR	SMALL-MAJOR	LARGE-MAJOR	
FOOFNITIAL	Zone 2	Detailed			
ESSENTIAL INFRASTRUCTURE	Zone 3a	Detailed			
INTRASTRUCTURE	Zone 3b	Detailed			
	Zone 2	Intermediate/ Basic	Intermediate/ Basic	Detailed	
HIGHLY VULNERABLE	Zone 3a	Not appropriate development			
VULNERADLE	Zone 3b	Not appropriate development			
NODE	Zone 2	Basic	Basic	Intermediate/ Basic	
MORE	Zone 3a	Intermediate/ Basic	Detailed	Detailed	
VULNERABLE	Zone 3b	Not appropriate development			
1 500	Zone 2	Basic	Basic	Intermediate/ Basic	
LESS VULNERABLE	Zone 3a	Basic	Basic	Detailed	
VOLNERABLE	Zone 3b	Not appropriate development			
WATER	Zone 2	None			
WATER COMPATIBLE	Zone 3a	Intermediate/ Basic			
	Zone 3b	Detailed			
Note: Where the table states 'not appropriate development', this is in line with national planning policy. If in exceptional circumstances such development types are proposed in these locations, we would expect a					

Table A – Indicative guide to assessment approach

detailed modelling approach to be used.

NOTES:

- Minor: 1-9 dwellings/ less than 0.5 ha | Office / light industrial under 1 ha | General industrial under 1 ha | Retail under 1 ha | Gypsy/traveller site between 0 and 9 pitches
- Small-Major: 10 to 30 dwellings | Office / light industrial 1ha to 5ha | General industrial 1ha to 5ha | Retail over 1ha to 5ha | Gypsy/traveller site over 10 to 30 pitches
- Large-Major: 30+ dwellings | Office / light industrial 5ha+ | General industrial 5ha+ | Retail 5ha+ | Gypsy/traveller site over 30+ pitches | any other development that creates a non residential building or development over 1000 sq m.

The assessment approach should be agreed with the Environment Agency as part of preplanning application discussions to avoid abortive work.

3) Specific local considerations

Where the Environment Agency and the applicant and / or their consultant has agreed that a 'basic' level of assessment is appropriate the figures in Table B below can be used as a precautionary allowance for potential climate change impacts on peak 'design' (i.e. 1% annual probability) fluvial flood level rather than undertaking detailed modelling.

Table B – Local precautionary allowances for potential climate change impacts

Essex, Norfolk and Suffolk

Hydraulic Model (Watercourse)	Central	Higher Central	Upper	
Blackwater & Brain - Blackwater between TL7520925623 and TL7820324314 Brain between TL7373323312 and TL7683821321	500mm	600mm	900mm	
Chelmer - between TL6872107082 and TL7161609422 and TL7436306592	350mm	450mm	750mm	
Colne (Model Extent)	450mm	600mm	950mm	
Gipping – Downstream of Needham Market	400mm	500mm	850mm	
Gipping – Needham Market and upstream including Somersham W/C	200mm	250mm	400mm	
Norwich Downstream of TG2332009072	450mm	600mm	950mm	
Norwich Upstream of TG2332009072	600mm	800mm	1200mm	
Wensum (Model Extent)	400mm	500mm	800mm	
Yare (Model Extent)	200mm	250mm	450mm	
Broads (2008 Model Extent)	Please use the current 1 in 1000 (0.1%) annual			
Bure and Ant (2012 Model Extent)		cluding climate cha		
Other main rivers, tributaries and ordinary watercourses	 For other main rivers, tributaries and ordinary watercourses that are not stated above, basic allowances have not been calculated. In this instance you can either: If flow data is available you can request this data from us and can conduct an intermediate assessment yourself Or alternatively, you can choose to undertake a Detailed Assessment and "perform detailed hydraulic modelling, through either re-running our hydraulic models (if available) or constructing a new model 			

Cambridgeshire and Bedfordshire

Watercourse / Model	Central	Higher Central	Upper End
Alconbury Brook	600mm	700mm	900mm
River Kym			
Lower Ouse (Model	700mm	800mm	1100mm
Extent)			
Mid Ouse (Cold	700mm	800mm	1100mm
Brayfield to Bromham –			
between			
SP9156852223 and			
TL0132950919)			
Mid Ouse (East of	700mm	850mm	1200mm
Bedford to Roxton –			
between			
TL0791848903 and			
TL1618854543)			
River Hiz and River	400mm	450mm	550mm
Purwell			
River Ivel	500mm	600mm	750mm
Pix Brook	450mm	500mm	600mm
Potton Brook	500mm	600mm	700mm
River Cam and	600mm	700mm	950mm
tributaries (excluding			
the Cam Lodes and the			
Slade System)			
Great Barford (ordinary	500mm	550mm	650mm
watercourses)			
Bromham (ordinary	550mm	650mm	850mm
watercourse)			

NOTES:

Urban areas excluded from the 'basic' approach: St Ives, Holywell, Godmanchester, Swavesey, Over, Bedford, Newport Pagnell, Buckingham and Leighton Buzzard. More detailed assessment of climate change allowances will need to be undertaken in these locations.

Use of these allowances will only be accepted after discussion with the Environment Agency.

4) Fluvial food risk mitigation

For planning consultations where we are a statutory consultee and our <u>Flood risk standing</u> advice does not apply we use the following benchmarks to inform flood risk mitigation for different vulnerability classifications. <u>These are a guide only</u>. We strongly recommend you contact us at the pre-planning application stage to confirm this on a case by case basis. For planning consultations where we are not a statutory consultee or our <u>Flood risk Standing advice</u> applies we recommend local planning authorities and developers use these benchmarks but we do not expect to be consulted.

- For development classed as 'Essential Infrastructure' our benchmark for flood risk mitigation is for it to be designed to the 'upper end' climate change allowance for the epoch that most closely represents the lifetime of the development, including decommissioning.
- For highly vulnerable or more vulnerable developments in flood zone 2, the 'central' climate change allowance is our minimum benchmark for flood risk mitigation, and in flood zone 3 the 'higher central' climate change allowance is our minimum benchmark for flood risk mitigation. In sensitive locations it may be necessary to use the higher central (in flood zone 2) and the upper end allowance (in flood zone 3).
- For water compatible or less vulnerable development (e.g. commercial), the 'central' climate change allowance for the epoch that most closely represents the lifetime of the development is our minimum benchmark for flood risk mitigation. In sensitive locations it may be necessary to use the higher central (particularly in flood zone 3) to inform built in resilience.

For a visual representation of the above, please see Tables 1 and 2 overleaf.

5) Development in Tidal Areas

There is no change to the way we respond to sites affected solely by tidal flood risk as the sea level allowances are unchanged.

6) Our Service

Non-chargeable service

We will give a free opinion on:

- What climate change allowance to apply to a particular development type
- Which technical approach is suitable in the FRA

Chargeable service:

• Review of climate change impacts using intermediate and detailed technical approaches (i.e. modelling review)

• Assessment and review of proposals for managed adaptation.

Table 1 p baseline)				
River basin district	Allowance category	Total potential change anticipated for '2020s' (2015 to 39)	Total potential change anticipated for '2050s' (2040 to 2069)	Total potential change anticipated for '2080s' (2070 to 2115)
Anglian	Upper end	25%	35%	65%
	Higher central	15%	20%	35%
	Central	10%	15%	25%
Thames	Upper end	25%	35%	70%
	Higher central	15%	25%	35%
	Central	10%	15%	25%

Table 2. Lising	naak rivar flow allowar	nces for flood risk assessme	nte
I able 2. Usiliu	bear niver now anowar	1662 101 11000 1128 02262311161	IIIS


Flood Zone	Essential Infrastructure	Highly Vulnerable	More Vulnerable	Less Vulnerable	Water Compatible
2	higher central and upper end allowances	higher central and upper end allowances	central and higher central allowances	central allowance	none of the allowances
3a	upper end allowance	X	higher central and upper end	central and higher central	central allowance
3b	upper end allowance	X	X	X	central allowance

X – Development should not be permitted

If (exceptionally) development is considered appropriate when not in accordance with flood zone vulnerability categories, then it would be appropriate to use the upper end allowance.

There may be circumstances where local evidence supports the use of other data or allowances. Where you think this is the case we may want to check this data and how you propose to use it.

Flood Map for Planning (Rivers and Sea) centred on Land at Main Street, Hartford, PE29 1XU. NGR TL 25997 72909. Ref 73180 Created on 08 February 2018.



© Environment Agency copyright and / or database rights 2018. All rights reserved. © Grown Copyright and database right. All rights reserved. Environment Agency, 100026380, 2018. Contact Us: National Customer Contact Centre, PO Box 544, Rotherham, S60 1BY. Tel: 03708 506 506 (Mon-Fri 8-6). Email: enquiries@environment-agency.gov.uk

Use of Environment Agency Information for Flood Risk Assessments

Important

The Environment Agency are keen to work with partners to enable development which is resilient to flooding for its lifetime and provides wider benefits to communities. If you have requested this information to help inform a development proposal, then we recommend engaging with us as early as possible by using the pre-application form available from our website:

https://www.gov.uk/government/publications/pre-planning-application-enquiry-form-preliminary-opinion

We recognise the value of early engagement in development planning decisions. This allows complex issues to be discussed, innovative solutions to be developed that both enables new development and protects existing communities. Such engagement can often avoid delays in the planning process following planning application submission, by reaching agreements upfront. We offer a charged pre-application advice service for applicants who wish to discuss a development proposal.

We can also provide a preliminary opinion for free which will identify environmental constraints related to our responsibilities including flooding, waste, land contamination, water quality, biodiversity, navigation, pollution, water resources, foul drainage or Environmental Impact Assessment.

In preparing your planning application submission, you should refer to the Environment Agency's Flood Risk Standing Advice and the Planning Practice Guidance for information about what flood risk assessment is needed for new development in the different Flood Zones. This information can be accessed via:


https://www.gov.uk/flood-risk-assessment-standing-advice http://planningguidance.planningportal.gov.uk/

You should also consult the Strategic Flood Risk Assessment or other relevant materials produced by your local planning authority.

You should note that:

- 1. Information supplied by the Environment Agency may be used to assist in producing a Flood Risk Assessment (FRA) where one is required, but does not constitute such an assessment on its own.
- 2. This information covers flood risk from main rivers and the sea, and you will need to consider other potential sources of flooding, such as groundwater or surface water runoff. Information produced by the local planning authority referred to above may assist here.
- 3. Where a planning application requires an FRA and this is not submitted or is deficient, the Environment Agency may raise an objection.

Modelled Node Point Locations centred on Land at Main Street, Hartford, PE29 1XU NGR TL 25997 72909. Ref 73180 Created on 08 February 2018.



© Environment Agency copyright and / or database rights 2018. All rights reserved. © Grown Copyright and database right. All rights reserved. Environment Agency, 100026380, 2018. Contact Us: National Customer Contact Centre, PO Box 544, Rotherham, S60 1BY. 1el: 03708 506 506 (Mon-Fri 8-6). Email: enquiries@environment-agency.gov.uk



Our Reference	Enquirer	Site	Grid Reference
73180	Emily Fell	Land at Main Street, Hartford, PE29 1XU	TL2599772909

Model Information

The following table shows a summary of all the model information relevant to the area of interest.

Model Code	Model Name	Release Date
EA052349	Lower Ouse	01/04/2016

Level Information

The following table shows modelled level information from the above models.

Node	Model	Easting	Northing	20% AEP	10% AEP	5% AEP	4% AEP	2% AEP	1.33% AEP	1% AEP	0.5% AEP	0.1% AEP
EA052349LO0116	EA052349_003	526233	272462	8.71	8.8	8.857	8.88	8.97	8.99	9.02	9.1	9.34
EA052349LO0117	EA052349_003	526051	272542	8.78	8.86	8.913	8.93	9.01	9.04	9.06	9.14	9.37
EA052349LO0118	EA052349_003	525873	272522	8.87	8.94	8.996	9.01	9.09	9.11	9.13	9.2	9.42
EA052349LO0119	EA052349_003	525659	272526	8.91	8.98	9.029	9.05	9.12	9.14	9.16	9.23	9.45
EA052349LO0120	EA052349_003	525474	272460	8.94	9.01	9.061	9.08	9.15	9.17	9.19	9.26	9.48

Levels Climate Change subform

The following table shows modelled level information from the above models.

Node	Model	Easting	Northing	1%(20%cc) AEP
EA052349LO0116	EA052349_003	526233	272462	9.13
EA052349LO0117	EA052349_003	526051	272542	9.17
EA052349LO0118	EA052349_003	525873	272522	9.23
EA052349LO0119	EA052349_003	525659	272526	9.26
EA052349LO0120	EA052349_003	525474	272460	9.28

Flow Information

The following table shows modelled flow information from the above models.

Node	Model	Easting	Northing	20% AEP	10% AEP	5% AEP	4% AEP	2% AEP	1.33% AEP	1% AEP	0.5% AEP	0.1% AEP
EA052349LO0116	EA052349_003	526233	272462	107.1	108.55	109.855	108.79	108.99	109.01	109.03	110.05	113.12
EA052349LO0117	EA052349_003	526051	272542	95.61	97.4	98.855	99.12	99.26	99.31	99.56	100.25	103.84
EA052349LO0118	EA052349_003	525873	272522	90.94	91.75	92.663	93.05	94.7	95.4	95.65	99.43	109.22
EA052349LO0119	EA052349_003	525659	272526	97.2	97.35	97.63	97.64	97.48	97.52	97.64	98.38	106.05
EA052349LO0120	EA052349_003	525474	272460	101.89	101.9	101.91	101.91	101.23	101.19	100.95	101.13	109.2

Flows Climate Change subform

The following table shows modelled flow information from the above models.

Node	Model	Easting	Northing	1%(20%cc) AEP
EA052349LO0116	EA052349_003	526233	272462	109.31
EA052349LO0117	EA052349_003	526051	272542	100.02
EA052349LO0118	EA052349_003	525873	272522	100.12
EA052349LO0119	EA052349_003	525659	272526	98.24
EA052349LO0120	EA052349_003	525474	272460	101.33

Historic Flooding Information

Code	Event	Start	Source	Cause
EA052199804	Easter 1998	08/04/1998	Main River	Channel Capacity Exceeded (no raised defences)
EA052194703	March 1947	13/03/1947	Main River	Channel Capacity Exceeded (no raised defences)


Informatives

Limited Modelled Extents Provided - We have only provided a limited number of modelled flood extents for clarity. If you require further AEP extents we will be happy to provide them.

Historic Flooding - The historic flood map is an indicative outline of areas which have flooded. Not all properties within this area will have flooded.

AEP - Annual Exceedance Probability - The probability of a given event to occur in any one year. Please note that this is not a return period.

Climate Change Allowances - Please note that the 1%+CC AEP flood level in the above table will be based on the 1% annual probability flood event including an additional 20% increase in peak flows to account for climate change impacts. We have released new guidance on climate change allowances for the purpose of flood risk assessments, which is available on our website at https://www.gov.uk/guidance/flood-risk-assessments-climate-change-allowances. You may need to undertake further assessment / modelling of future flood risk using different climate change allowances to ensure your assessment of future flood risk is based on the best available evidence.



© Environment Agency copyright and / or database rights 2018. All rights reserved. © Grown Copyright and database right. All rights reserved. Environment Agency, 100026380, 2018. Contact Us: National Customer Contact Centre, PO Box 544, Rotherham, S60 1BY. Tel: 03708 506 506 (Mon-Fri 8-6). Email: enquiries@environment-agency.gov.uk

Dear Emily,

Thank you for your enquiry of 17th January 2018 regarding Land at Main Street, Hartford, PE29 1XU (Product 4 request).

We are liaising with our technical teams to gather the information/data you have requested. Your enquiry has been allocated the reference number 73180.

We will aim to send you our response as soon as possible, but by no later than 14th February 2018, which is in accordance with the Freedom of Information Act (2000) and the Environment Information Regulations (2004).

In the meantime if we can be of further assistance, please contact us quoting the above reference number.

Kind regards,

Ethan Cross.

Customers & Engagement Officer, Customers & Engagement Team, East Anglia Area Environment Agency | Bromholme Lane, Brampton, Huntingdon, Cambridgeshire, PE28 4NE Environment Agency | Iceni House, Cobham Road, Ipswich IP3 9JD

Email team: <u>Enquiries_EastAnglia@enviornment-agency.gov.uk</u> Team Number: 020 3025 5472

Working days: Monday-Friday (part time) National Duty Communications Officer (24/7) | 0800 023 2522 National Duty Communications Manager | 0800 028 2411



Creating a better place for people and wildlife






Information in this message may be confidential and may be legally privileged. If you have received this message by mistake, please notify the sender immediately, delete it and do not copy it to anyone else.

We have checked this email and its attachments for viruses. But you should still check any attachment before opening it. We may have to make this message and any reply to it public if asked to under the Freedom of Information Act, Data Protection Act or for litigation. Email messages and attachments sent to or from any Environment Agency address may also be accessed by someone other than the sender or recipient, for business purposes. Click <u>here</u> to report this email as spam

TOPOGRAPHIC SURVEY OF THE SITE AND SURROUNDING ROAD NETWORK



INDICATIVE SITE LAYOUT



INDICATIVE DRIANAGE LAYOUT



MICRO DRAINAGE CALCULATIONS: INFILTRATION DISCHARGE

MTC Engineering Lt	d						Page 1
24 High Street		Ν	AIN STR	EET, HAR	FORD		
Whittlesford		L L	NFILTRA	TION - PH	RIVATE 2	AREAS	4
CB22 4LT		1	IN 100	YEAR PLU	JS 40%	C.C	Mission
Date 20/08/2018 11	:00	I	Designed	by M.J.H	3		
File 1506 - INFILT			Checked 1	-			Drainage
Micro Drainage				ontrol 20	17 1 2		
			Jource e	UNCIUS 20) _ / • _ • 2		
Summar	y of Resul	ts foi	r 100 ve	ar Retur	n Perio	d (+40%)	
<u>.5 unina 1</u>	<u>y or nesur</u>	<u>CS 101</u>	<u>100 yc</u>	ar necur		<u>a (1908)</u>	-
	Halt	E Drair	n Time : 3	321 minute	s.		
	Storm	Max	Max	Max	Max	Status	
	Event	(m)	(m)	filtratior (1/s)	(m ³)		
		(111)	(111)	(1/5)	(111)		
1	5 min Summer	8.153	0.153		97.6		
	0 min Summer				126.6		
	0 min Summer			5.3	152.0 170.5	0 K	
	0 min Summer 0 min Summer			5.3	175.3	ок ок	
	0 min Summer 0 min Summer				175.3		
	0 min Summer			5.3	168.4	ОК	
	0 min Summer			5.3	162.4	ОК	
60	0 min Summer	8.244	0.244	5.3	156.1	ΟK	
72	0 min Summer	8.234	0.234	5.3	149.5 136.5	O K	
	0 min Summer						
	0 min Summer				112.1		
	0 min Summer 0 min Summer			5.3	8 81.7 58.7	ОК	
	0 min Summer			5.3	33.3	0 K	
	0 min Summer			4.4	26.6	0 K	
	0 min Summer			3.8	22.5	ОК	
	0 min Summer				22.5 19.5		
	0 min Summer						
1	5 min Winter	8.174	0.174	5.3	111.0	ОК	
	Stor	m	Rain	Flooded T	ime-Peak		
		-					
	Even	L	(mm/hr)	Volume	(mins)		
	Even	L	(mm/hr)	Volume (m³)			
				(m³)	(mins)		
		Summer	143.954	(m³) 0.0	(mins) 18		
	15 min	Summer Summer	143.954 92.629	(m³)	(mins)		
	15 min 30 min	Summer Summer Summer	143.954 92.629 56.713	(m³) 0.0 0.0	(mins) 18 33		
	15 min 30 min 60 min 120 min 180 min	Summer Summer Summer Summer	143.954 92.629 56.713 33.583 24.424	(m ³) 0.0 0.0 0.0 0.0 0.0	(mins) 18 33 62 122 180		
	15 min 30 min 60 min 120 min 180 min 240 min	Summer Summer Summer Summer Summer	143.954 92.629 56.713 33.583 24.424 19.389	(m ³) 0.0 0.0 0.0 0.0 0.0 0.0	(mins) 18 33 62 122 180 240		
	15 min 30 min 60 min 120 min 180 min 240 min 360 min	Summer Summer Summer Summer Summer Summer	143.954 92.629 56.713 33.583 24.424 19.389 13.924	(m ³) 0.0 0.0 0.0 0.0 0.0 0.0 0.0	(mins) 18 33 62 122 180 240 292		
	15 min 30 min 60 min 120 min 180 min 240 min 360 min 480 min	Summer Summer Summer Summer Summer Summer	143.954 92.629 56.713 33.583 24.424 19.389 13.924 11.018	(m ³) 0.0 0.0 0.0 0.0 0.0 0.0 0.0 0.0	(mins) 18 33 62 122 180 240 292 354		
	15 min 30 min 60 min 120 min 180 min 240 min 360 min 480 min 600 min	Summer Summer Summer Summer Summer Summer Summer	143.954 92.629 56.713 33.583 24.424 19.389 13.924 11.018 9.182	(m ³) 0.0 0.0 0.0 0.0 0.0 0.0 0.0 0.0 0.0	(mins) 18 33 62 122 180 240 292 354 418		
	15 min 30 min 60 min 120 min 180 min 240 min 360 min 480 min	Summer Summer Summer Summer Summer Summer Summer Summer	143.954 92.629 56.713 33.583 24.424 19.389 13.924 11.018 9.182 7.908	(m ³) 0.0 0.0 0.0 0.0 0.0 0.0 0.0 0.0	(mins) 18 33 62 122 180 240 292 354		
	15 min 30 min 60 min 120 min 180 min 240 min 360 min 480 min 600 min 720 min	Summer Summer Summer Summer Summer Summer Summer Summer	143.954 92.629 56.713 33.583 24.424 19.389 13.924 11.018 9.182 7.908 6.245	(m ³) 0.0 0.0 0.0 0.0 0.0 0.0 0.0 0.0 0.0 0.	(mins) 18 33 62 122 180 240 292 354 418 486		
	15 min 30 min 60 min 120 min 180 min 240 min 360 min 480 min 600 min 720 min 960 min	Summer Summer Summer Summer Summer Summer Summer Summer Summer	143.954 92.629 56.713 33.583 24.424 19.389 13.924 11.018 9.182 7.908 6.245 4.471	(m ³) 0.0 0.0 0.0 0.0 0.0 0.0 0.0 0.0 0.0 0.	(mins) 18 33 62 122 180 240 292 354 418 486 618		
	15 min 30 min 60 min 120 min 180 min 240 min 360 min 480 min 600 min 720 min 960 min 1440 min 2160 min 2880 min	Summer Summer Summer Summer Summer Summer Summer Summer Summer Summer	143.954 92.629 56.713 33.583 24.424 19.389 13.924 11.018 9.182 7.908 6.245 4.471 3.197 2.518	(m ³) 0.0 0.0 0.0 0.0 0.0 0.0 0.0 0.0 0.0 0.	(mins) 18 33 62 122 180 240 292 354 418 486 618 882 1256 1612		
	15 min 30 min 60 min 120 min 180 min 240 min 360 min 480 min 720 min 960 min 1440 min 2160 min 2880 min 4320 min	Summer Summer Summer Summer Summer Summer Summer Summer Summer Summer Summer	143.954 92.629 56.713 33.583 24.424 19.389 13.924 11.018 9.182 7.908 6.245 4.471 3.197 2.518 1.796	(m ³) 0.0 0.0 0.0 0.0 0.0 0.0 0.0 0.0 0.0 0.	(mins) 18 33 62 122 180 240 292 354 418 486 618 882 1256 1612 2248		
	15 min 30 min 60 min 120 min 180 min 240 min 360 min 480 min 600 min 720 min 960 min 1440 min 2160 min 2880 min 4320 min 5760 min	Summer Summer Summer Summer Summer Summer Summer Summer Summer Summer Summer	143.954 92.629 56.713 33.583 24.424 19.389 13.924 11.018 9.182 7.908 6.245 4.471 3.197 2.518 1.796 1.413	(m ³) 0.0 0.0 0.0 0.0 0.0 0.0 0.0 0.0 0.0 0.	(mins) 18 33 62 122 180 240 292 354 418 486 618 882 1256 1612 2248 294		
	15 min 30 min 60 min 120 min 180 min 240 min 360 min 480 min 600 min 720 min 960 min 1440 min 2160 min 2880 min 4320 min 5760 min 7200 min	Summer Summer Summer Summer Summer Summer Summer Summer Summer Summer Summer Summer	143.954 92.629 56.713 33.583 24.424 19.389 13.924 11.018 9.182 7.908 6.245 4.471 3.197 2.518 1.796 1.413 1.172	(m ³) 0.0 0.0 0.0 0.0 0.0 0.0 0.0 0.0 0.0 0.	(mins) 18 33 62 122 180 240 292 354 418 486 618 882 1256 1612 2248 2944 3672		
	15 min 30 min 60 min 120 min 180 min 240 min 360 min 480 min 600 min 720 min 960 min 1440 min 2160 min 2880 min 4320 min 5760 min 7200 min 8640 min	Summer Summer Summer Summer Summer Summer Summer Summer Summer Summer Summer Summer	143.954 92.629 56.713 33.583 24.424 19.389 13.924 11.018 9.182 7.908 6.245 4.471 3.197 2.518 1.796 1.413 1.172 1.006	(m ³) 0.0 0.0 0.0 0.0 0.0 0.0 0.0 0.0 0.0 0.	(mins) 18 33 62 122 180 240 292 354 418 486 618 882 1256 1612 2248 2944 3672 4408		
	15 min 30 min 60 min 120 min 180 min 240 min 360 min 480 min 600 min 720 min 960 min 1440 min 2160 min 2880 min 4320 min 5760 min 7200 min 8640 min	Summer Summer Summer Summer Summer Summer Summer Summer Summer Summer Summer Summer Summer	143.954 92.629 56.713 33.583 24.424 19.389 13.924 11.018 9.182 7.908 6.245 4.471 3.197 2.518 1.796 1.413 1.172 1.006	(m ³) 0.0 0.0 0.0 0.0 0.0 0.0 0.0 0.0 0.0 0.	(mins) 18 33 62 122 180 240 292 354 418 486 618 882 1256 1612 2248 2944 3672		

MTC Engineering Lt	d						Page 2
24 High Street		M	MAIN STR	EET, HART	FORD		
Whittlesford		I	INFILTRA	TION - PR	IVATE 2	AREAS	4
CB22 4LT		1	IN 100	YEAR PLU	S 40% (C.C	Cu
Date 20/08/2018 11	• 0 0			by M.J.B			MICLO
			-	-			Drainage
File 1506 - INFILT	RATION.src		Checked	-			Brainage
Micro Drainage		5	Source C	ontrol 20	17.1.2		
Summar	<u>y of Resul</u>	ts fo	<u>r 100 y</u> e	ar Return	Perio	d (+40응)	
	0 to	Maria	Man	Man		C b a b a b a b a b a b a b a b a b a b a b a b a b a 	
	Storm Event	Max	Max Donth Tr	Max filtration	Max	Status	
	Event	(m)	(m)	(1/s)	(m ³)		
		(111)	()	(1/3)	(
3	0 min Winter	8.225	0.225	5.3	143.6 172.8	ОК	
6	0 min Winter	8.270	0.270	5.3	172.8	0 K	
	0 min Winter			5.3		O K	
	0 min Winter				201.8		
	0 min Winter				202.4	O K	
	0 min Winter			5.3			
	0 min Winter 0 min Winter			5.3			
	0 min Winter 0 min Winter			5.3 5.3		ОК	
	0 min Winter 0 min Winter			5.3			
	0 min Winter 0 min Winter			5.3			
	0 min Winter				68.9	0 K	
	0 min Winter			5.3	39.2	0 K	
	0 min Winter			4.2	25.3	ОК	
576	0 min Winter	8.031	0.031				
720	0 min Winter	8.026	0.026		20.1 16.6		
864	0 min Winter	8.022	0.022	2.4	14.2	0 K	
1008	0 min Winter	8.020	0.020	2.1	12.5	ОК	
	Stor	rm	Rain	Flooded Ti	me-Peak		
	Ever	nt	(mm/hr)	Volume	(mins)		
				(m³)			
				0.0			
			56.713		62		
			33.583		120		
			24.424		176		
			19.389 13.924		232 338		
			13.924		330 380		
			9.182		454		
	6()() min		2.102		101		
			7.908	0.0	530		
	720 min	Winter	7.908 6.245		530 676		
	720 min	Winter Winter	6.245	0.0			
	720 min 960 min	Winter Winter Winter	6.245 4.471	0.0	676		
	720 min 960 min 1440 min 2160 min 2880 min	Winter Winter Winter Winter	6.245 4.471 3.197 2.518	0.0 0.0 0.0 0.0	676 952		
	720 min 960 min 1440 min 2160 min 2880 min 4320 min	Winter Winter Winter Winter Winter	6.245 4.471 3.197 2.518 1.796	0.0 0.0 0.0 0.0 0.0	676 952 1320 1612 2248		
	720 min 960 min 1440 min 2160 min 2880 min 4320 min 5760 min	Winter Winter Winter Winter Winter Winter	6.245 4.471 3.197 2.518 1.796 1.413	0.0 0.0 0.0 0.0 0.0 0.0	676 952 1320 1612 2248 2992		
	720 min 960 min 1440 min 2160 min 2880 min 4320 min 5760 min 7200 min	Winter Winter Winter Winter Winter Winter Winter	6.245 4.471 3.197 2.518 1.796 1.413 1.172	0.0 0.0 0.0 0.0 0.0 0.0 0.0	676 952 1320 1612 2248 2992 3712		
	720 min 960 min 1440 min 2160 min 2880 min 4320 min 5760 min 7200 min 8640 min	Winter Winter Winter Winter Winter Winter Winter	6.245 4.471 3.197 2.518 1.796 1.413 1.172 1.006	0.0 0.0 0.0 0.0 0.0 0.0 0.0 0.0	676 952 1320 1612 2248 2992 3712 4408		
	720 min 960 min 1440 min 2160 min 2880 min 4320 min 5760 min 7200 min	Winter Winter Winter Winter Winter Winter Winter	6.245 4.471 3.197 2.518 1.796 1.413 1.172 1.006	0.0 0.0 0.0 0.0 0.0 0.0 0.0 0.0	676 952 1320 1612 2248 2992 3712		
	720 min 960 min 1440 min 2160 min 2880 min 4320 min 5760 min 7200 min 8640 min	Winter Winter Winter Winter Winter Winter Winter	6.245 4.471 3.197 2.518 1.796 1.413 1.172 1.006	0.0 0.0 0.0 0.0 0.0 0.0 0.0 0.0	676 952 1320 1612 2248 2992 3712 4408		
	720 min 960 min 1440 min 2160 min 2880 min 4320 min 5760 min 7200 min 8640 min	Winter Winter Winter Winter Winter Winter Winter	6.245 4.471 3.197 2.518 1.796 1.413 1.172 1.006	0.0 0.0 0.0 0.0 0.0 0.0 0.0 0.0	676 952 1320 1612 2248 2992 3712 4408		
	720 min 960 min 1440 min 2160 min 2880 min 4320 min 5760 min 7200 min 8640 min	Winter Winter Winter Winter Winter Winter Winter	6.245 4.471 3.197 2.518 1.796 1.413 1.172 1.006	0.0 0.0 0.0 0.0 0.0 0.0 0.0 0.0	676 952 1320 1612 2248 2992 3712 4408		
	720 min 960 min 1440 min 2160 min 2880 min 4320 min 5760 min 7200 min 8640 min	Winter Winter Winter Winter Winter Winter Winter	6.245 4.471 3.197 2.518 1.796 1.413 1.172 1.006	0.0 0.0 0.0 0.0 0.0 0.0 0.0 0.0	676 952 1320 1612 2248 2992 3712 4408		
	720 min 960 min 1440 min 2160 min 2880 min 4320 min 5760 min 7200 min 8640 min	Winter Winter Winter Winter Winter Winter Winter	6.245 4.471 3.197 2.518 1.796 1.413 1.172 1.006	0.0 0.0 0.0 0.0 0.0 0.0 0.0 0.0	676 952 1320 1612 2248 2992 3712 4408		

MTC Engineering Ltd		Page 3
24 High Street	MAIN STREET, HARTFORD	
Whittlesford	INFILTRATION - PRIVATE AREAS	Y
CB22 4LT	1 IN 100 YEAR PLUS 40% C.C	Micro
Date 20/08/2018 11:00	Designed by M.J.B	
File 1506 - INFILTRATION.srcx	Checked by	Diamaye
Micro Drainage	Source Control 2017.1.2	

<u>Rainfall Details</u>

Rainfall Model	FSR	Winter Storms Yes
Return Period (years)	100	Cv (Summer) 0.750
Region	England and Wales	Cv (Winter) 0.840
M5-60 (mm)	20.000	Shortest Storm (mins) 15
Ratio R	0.450	Longest Storm (mins) 10080
Summer Storms	Yes	Climate Change % +40

<u>Time Area Diagram</u>

Total Area (ha) 0.415

Time	(mins)	Area
From:	To:	(ha)

0 4 0.415

MTC Engineering Ltd		Page 4
24 High Street	MAIN STREET, HARTFORD	
Whittlesford	INFILTRATION - PRIVATE AREAS	L
CB22 4LT	1 IN 100 YEAR PLUS 40% C.C	Micro
Date 20/08/2018 11:00	Designed by M.J.B	
File 1506 - INFILTRATION.srcx	Checked by	Diamaye
Micro Drainage	Source Control 2017.1.2	1

<u>Model Details</u>

Storage is Online Cover Level (m) 9.000

Porous Car Park Structure

Infiltration Coefficient Base (m/hr)	0.01800	Width (m)	5.0
Membrane Percolation (mm/hr)	1000	Length (m)	426.0
Max Percolation (l/s)	591.7	Slope (1:X)	0.0
Safety Factor	2.0	Depression Storage (mm)	5
Porosity	0.30	Evaporation (mm/day)	3
Invert Level (m)	8.000	Cap Volume Depth (m)	0.320

MTC Engineering Ltd							Page 1
24 High Street		MAIN	ROAD, H	ARTE	FORD		
Whittlesford						OPT ROAD	4
CB22 4LT			100 YEA	-			1 mm
Date 20/08/2018 10:58	<u> </u>						— Micro
			gned by	M.J.	, В		Drainage
File 1506 - Infiltrat	tion - A		ked by				
Micro Drainage		Sour	ce Contr	01 2	2017.1.	.2	
					_		
Summary o	of Results	<u>for 10</u>	<u>0 year F</u>	<u>letu</u>	<u>rn Per</u>	iod (+40 ⁹	<u></u>
		mi	745				
	Hali Dr	ain Tim	e : 745 m	.inut	es.		
Stor	m Max	Max	Max		Max	Status	
Even	t Level	l Depth	Infiltra	tion	Volume		
	(m)	(m)	(l/s)		(m³)		
15 min	Summer 8.284	4 0.284		0.5	26.1	Flood Ris	k
	Summer 8.338					Flood Ris	
	Summer 8.385					Flood Ris	
120 min	Summer 8.422	2 0.422		0.7		Flood Ris	
	Summer 8.439			0.7		Flood Ris	
	Summer 8.44					Flood Ris	
	Summer 8.452					Flood Ris	
	Summer 8.452			0.7		Flood Ris	
	Summer 8.449			0.7		Flood Ris	
	Summer 8.447 Summer 8.441			0.7 0.7		Flood Ris Flood Ris	
	Summer 8.428			0.7		Flood Ris	
	Summer 8.400			0.7		Flood Ris	
	Summer 8.385			0.6		Flood Ris	
	Summer 8.348			0.6		Flood Ris	
5760 min	Summer 8.315	5 0.315		0.5	30.2	Flood Ris	k
7200 min	Summer 8.288	8 0.288		0.5	26.6	Flood Ris	k
	Summer 8.264			0.5		Flood Ris	
	Summer 8.242					Flood Ris	
15 min	Winter 8.309	9 0.309		0.5	29.3	Flood Ris	K
						_	
	Storm				Time-Pe		
	Event	(mm	/hr) Volu (m [:]		(mins)		
			(m	-)			
	15 min Sum	mer 143	.954	0.0		19	
	30 min Sum	mer 92	.629	0.0		34	
	60 min Sum			0.0		64	
	120 min Sum			0.0		22	
	180 min Sum			0.0		82	
	240 min Sum			0.0		42	
	360 min Sum			0.0		60 70	
	480 min Sum 600 min Sum			0.0		78 22	
	720 min Sum			0.0		22 84	
	960 min Sum			0.0		06	
	1440 min Sum			0.0		80	
	2160 min Sum			0.0	13		
	2880 min Sum			0.0	17		
	4320 min Sum	mer 1	.796	0.0	25	96	
	5760 min Sum	mer 1	.413	0.0	33	92	
	7200 min Sum			0.0	41		
	8640 min Sum			0.0	48		
1	15 min Sum			0.0	56		
	15 min Win	.uer 143	. >34	0.0		19	
	- 1 0 - 1	001=	XP Solu				

3	lltration - A hary of Resul Storm	IN 1 De CP Sc ts for	NFILTRA IN 100 esigned hecked } burce Co	ontrol 2	CS-ADO US 40% B	C.C 2	Micro Draina
CB22 4LT Date 20/08/2018 File 1506 - Infi Aicro Drainage <u>Summ</u>	lltration - A hary of Resul Storm	1 De CP Sc ts for	IN 100 esigned hecked b burce Co	YEAR PI by M.J. by ontrol 2	US 40% B	C.C 2	Micro Draina
Date 20/08/2018 File 1506 - Infi Micro Drainage <u>Summ</u>	lltration - A hary of Resul Storm	De CP Sc ts for	esigned hecked B burce Co	by M.J. by pntrol 2	B 2017.1.2	2	Micro Draina
File 1506 - Infi Aicro Drainage <u>Summ</u> 3 6	lltration - A hary of Resul Storm	De CP Sc ts for	esigned hecked B burce Co	by M.J. by pntrol 2	B 2017.1.2	2	Draina
File 1506 - Infi Aicro Drainage <u>Summ</u> 3 6	lltration - A hary of Resul Storm	Cr Sc ts for	necked b Durce Co	oy ontrol 2	2017.1.2		Draina
Aicro Drainage <u>Summ</u> 3 6	ary of Resul Storm	Sc ts for	ource Co	ontrol 2			
<u>Summ</u>	Storm	ts for					
3	Storm		100 ye	ar Retur	n Peri	od (+40%)	
6		Max Ma				<u>oa (+100)</u>	
6	Event L		ax	Max	Max	Status	
6		-	-	ltration			
6		(m) (1	m) ((1/s)	(m³)		
	30 min Winter 8	.366 0.1	366	0.6	37.4 1	Flood Risk	
12	50 min Winter 8	.416 0.4	416	0.7	45.1 1	Flood Risk	
	20 min Winter 8	.456 0.4	456	0.7	52.0 1	Flood Risk	
18	30 min Winter 8	.474 0.	474	0.8	55.2 1	Flood Risk	
24	10 min Winter 8	.483 0.4	483	0.8	56.9 1	Flood Risk	
	50 min Winter 8			0.8		Flood Risk	
	30 min Winter 8			0.8		Flood Risk	
	00 min Winter 8			0.8		Flood Risk	
	20 min Winter 8			0.8		Flood Risk	
	50 min Winter 8					Flood Risk	
	40 min Winter 8			0.7		Flood Risk	
	50 min Winter 8			0.7		Flood Risk	
	30 min Winter 8			0.7		Flood Risk	
	20 min Winter 8			0.6		Flood Risk	
	50 min Winter 8			0.5		Flood Risk	
	00 min Winter 8			0.5		Flood Risk	
	40 min Winter 8					Flood Risk	
	30 min Winter 8			0.4		Flood Risk	
	Stor		Rain	Flooded '		k	
	Even	t	(mm/hr)	Volume (m³)	(mins)		
	30 min	Winter					
			92.629	0.0	3	3	
	00 11111	Winter	92.629 56.713		3		
				0.0		2	
	120 min	Winter	56.713	0.0	6	2 0	
	120 min 180 min	Winter Winter	56.713 33.583	0.0 0.0 0.0	6 12	2 0 0	
	120 min 180 min 240 min	Winter Winter Winter	56.713 33.583 24.424	0.0 0.0 0.0 0.0	6 12 18	2 0 0 6	
	120 min 180 min 240 min 360 min	Winter Winter Winter Winter	56.713 33.583 24.424 19.389	0.0 0.0 0.0 0.0 0.0	6 12 18 23	2 0 0 6 0	
	120 min 180 min 240 min 360 min	Winter Winter Winter Winter Winter	56.713 33.583 24.424 19.389 13.924 11.018	0.0 0.0 0.0 0.0 0.0 0.0	6 12 18 23 35	2 0 0 6 0 2	
	120 min 180 min 240 min 360 min 480 min 600 min	Winter Winter Winter Winter Winter Winter	56.713 33.583 24.424 19.389 13.924 11.018	0.0 0.0 0.0 0.0 0.0 0.0 0.0	6 12 18 23 35 4 6	2 0 0 6 0 2 6	
	120 min 180 min 240 min 360 min 480 min 600 min 720 min	Winter Winter Winter Winter Winter Winter	56.713 33.583 24.424 19.389 13.924 11.018 9.182	0.0 0.0 0.0 0.0 0.0 0.0 0.0 0.0	6 12 18 23 35 46 56	2 0 0 6 0 2 6 8	
	120 min 180 min 240 min 360 min 480 min 600 min 720 min	Winter Winter Winter Winter Winter Winter Winter	56.713 33.583 24.424 19.389 13.924 11.018 9.182 7.908	0.0 0.0 0.0 0.0 0.0 0.0 0.0 0.0	6 12 18 23 35 46 56 65	2 0 0 6 2 6 8 4	
	120 min 180 min 240 min 360 min 480 min 600 min 720 min 960 min	Winter Winter Winter Winter Winter Winter Winter Winter	56.713 33.583 24.424 19.389 13.924 11.018 9.182 7.908 6.245 4.471	0.0 0.0 0.0 0.0 0.0 0.0 0.0 0.0	6 12 18 23 35 46 56 65 74	2 0 0 6 2 6 8 4 2	
	120 min 180 min 240 min 360 min 480 min 600 min 720 min 960 min 1440 min	Winter Winter Winter Winter Winter Winter Winter Winter Winter	56.713 33.583 24.424 19.389 13.924 11.018 9.182 7.908 6.245 4.471 3.197	0.0 0.0 0.0 0.0 0.0 0.0 0.0 0.0 0.0	6 12 18 23 35 46 56 65 74 105	2 0 0 6 2 6 8 4 2 6	
	120 min 180 min 240 min 360 min 480 min 600 min 720 min 960 min 1440 min 2160 min	Winter Winter Winter Winter Winter Winter Winter Winter Winter	56.713 33.583 24.424 19.389 13.924 11.018 9.182 7.908 6.245 4.471 3.197 2.518	0.0 0.0 0.0 0.0 0.0 0.0 0.0 0.0 0.0 0.0	6 12 18 23 35 46 56 65 74 105 149	2 0 6 2 6 8 4 2 6 2	
	120 min 180 min 240 min 360 min 480 min 600 min 720 min 960 min 1440 min 2160 min 2880 min	Winter Winter Winter Winter Winter Winter Winter Winter Winter Winter Winter	56.713 33.583 24.424 19.389 13.924 11.018 9.182 7.908 6.245 4.471 3.197 2.518 1.796	0.0 0.0 0.0 0.0 0.0 0.0 0.0 0.0 0.0 0.0	6 12 18 23 35 46 56 65 74 105 149 193	2 0 6 2 6 8 4 2 6 2 4	
	120 min 180 min 240 min 360 min 480 min 600 min 720 min 960 min 1440 min 2160 min 2880 min 4320 min	Winter Winter Winter Winter Winter Winter Winter Winter Winter Winter Winter Winter	56.713 33.583 24.424 19.389 13.924 11.018 9.182 7.908 6.245 4.471 3.197 2.518 1.796 1.413	0.0 0.0 0.0 0.0 0.0 0.0 0.0 0.0 0.0 0.0	6 12 18 23 35 46 56 65 74 105 149 193 276	2 0 6 2 6 8 4 2 6 2 4 8	
	120 min 180 min 240 min 360 min 480 min 720 min 960 min 1440 min 2160 min 2880 min 4320 min	Winter Winter Winter Winter Winter Winter Winter Winter Winter Winter Winter Winter	$56.713 \\ 33.583 \\ 24.424 \\ 19.389 \\ 13.924 \\ 11.018 \\ 9.182 \\ 7.908 \\ 6.245 \\ 4.471 \\ 3.197 \\ 2.518 \\ 1.796 \\ 1.413 \\ 1.172 \\ \end{array}$	0.0 0.0 0.0 0.0 0.0 0.0 0.0 0.0	6 12 18 23 35 46 56 65 74 105 149 193 276 356	2 0 0 6 0 2 6 8 4 2 6 2 4 8 8 8	

MTC Engineering Ltd		Page 3
24 High Street	MAIN ROAD, HARTFORD	
Whittlesford	INFILTRATION CALCS-ADOPT ROAD	L.
CB22 4LT	1 IN 100 YEAR PLUS 40% C.C	Micco
Date 20/08/2018 10:58	Designed by M.J.B	Desinado
File 1506 - Infiltration - A	Checked by	Diamaye
Micro Drainage	Source Control 2017.1.2	·

<u>Rainfall Details</u>

Rainfall Model	FSR	Winter Storms Yes
Return Period (years)	100	Cv (Summer) 0.750
Region	England and Wales	Cv (Winter) 0.840
M5-60 (mm)	20.000	Shortest Storm (mins) 15
Ratio R	0.450	Longest Storm (mins) 10080
Summer Storms	Yes	Climate Change % +40

<u>Time Area Diagram</u>

Total Area (ha) 0.098

Time	(mins)	Area
From:	To:	(ha)

0 4 0.098

MTC Engineering Ltd		Page 4
24 High Street	MAIN ROAD, HARTFORD	
Whittlesford	INFILTRATION CALCS-ADOPT ROAD	4
CB22 4LT	1 IN 100 YEAR PLUS 40% C.C	Micro
Date 20/08/2018 10:58	Designed by M.J.B	
File 1506 - Infiltration - A	Checked by	Diamaye
Micro Drainage	Source Control 2017.1.2	

Model Details

Storage is Online Cover Level (m) 8.500

Infiltration Basin Structure

Invert Level (m) 8.000 Safety Factor 2.0 Infiltration Coefficient Base (m/hr) 0.01800 Porosity 1.00 Infiltration Coefficient Side (m/hr) 0.01800

Depth (m) Area (m²) Depth (m) Area (m²)

0.000 61.5 0.500 190.5

MICRO DRAINAGE CALCULATIONS: GREENFIELD RUN OFF RATE

MTC Engineering Ltd		Page 1
24 High Street	MIN STREET, HARTFORD	
Whittlesford	GREENFIELD RUN OFF RATE	L.
CB22 4LT		Mirco
Date 20/08/2018 10:18	Designed by M.J.B	Desipago
File	Checked by	Diamage
Micro Drainage	Source Control 2017.1.2	

ICP SUDS Mean Annual Flood

Input

Return Period (years)	1		Soil	0.400
Area (ha)	0.513		Urban	0.000
SAAR (mm)	550	Region	Number	Region 5

Results 1/s

QBAR Rural 1.3 QBAR Urban 1.3

Q1 year 1.1

Q1 year 1.1 Q30 years 3.2 Q100 years 4.7

MICRO DRAINAGE CALCULATIONS: POSITIVE DISCHARGE

MTC Engineering Ltd							Page 1
24 High Street		MAIN	N STREE	T, HAI	RTFORD)	-
Whittlesford						FULL DEV	4
							M m
CB22 4LT			N 100 Y			5 C.C	Mirro
Date 20/08/2018 11:14	ł	Des	igned b	y M.J	.B		Desinance
File 1506 - Positive	Dischar	. Cheo	cked by				Diamage
Micro Drainage		Soui	rce Con	trol 2	2017.1	.2	
Summary o	f Results	for 1	00 year	Retu	rn Per	ciod (+40%)	
			-				
	Storm	Max	Max	Max	Max	Status	
	Event	Level	Depth Co	ontrol	Volume		
		(m)	(m)	(1/s)	(m³)		
15	min Summer	8 1 8 3	0 183	2.0	137.1	ОК	
	min Summer			2.0	175.7		
	min Summer			2.0			
	min Summer			2.0			
	min Summer			2.0			
240	min Summer	8.372	0.372	2.0	279.3	ΟK	
	min Summer			2.0			
	min Summer			2.0	299.9	O K	
	min Summer			2.0		ОК	
	min Summer			2.0			
	min Summer min Summer			2.0 2.0			
	min Summer min Summer			2.0			
	min Summer			2.0			
	min Summer			2.0			
	min Summer			2.0			
7200	min Summer	8.235	0.235	2.0	176.6	ОК	
8640	min Summer	8.204	0.204		153.3		
	min Summer			2.0	133.1	O K	
	min Winter			2.0	153.7	O K	
30	min Winter	8.263	0.263	2.0	197.0	ОК	
	Storm	Rain			-	ime-Peak	
E E	Ivent	(mm/hr)	Volume (m³)	Vol (m		(mins)	
			()	(111	,		
15	min Summer	143.954	0.0) 1	17.6	19	
	min Summer	92.629	0.0		47.3	34	
	min Summer	56.713) 2	206.3	64	
120							
	min Summer	33.583			242.9	124	
180	min Summer	24.424	0.0) 2	263.0	184	
180 240	min Summer min Summer	24.424 19.389	0.0) 2) 2	263.0 276.1	184 242	
180 240 360	min Summer min Summer min Summer	24.424 19.389 13.924	0.0 0.0 0.0) 2) 2) 2	263.0 276.1 292.1	184 242 362	
180 240 360 480	min Summer min Summer	24.424 19.389 13.924 11.018	0.0 0.0 0.0) 2) 2) 2) 3	263.0 276.1 292.1 300.9	184 242 362 482	
180 240 360 480 600	min Summer min Summer min Summer min Summer	24.424 19.389 13.924	0.0 0.0 0.0 0.0) 2) 2) 2) 3) 3	263.0 276.1 292.1	184 242 362	
180 240 360 480 600 720	min Summer min Summer min Summer min Summer min Summer	24.424 19.389 13.924 11.018 9.182	0.0 0.0 0.0 0.0 0.0) 2) 2) 2) 3) 3	263.0 276.1 292.1 300.9 304.2	184 242 362 482 602	
180 240 360 480 600 720 960	min Summer min Summer min Summer min Summer min Summer min Summer	24.424 19.389 13.924 11.018 9.182 7.908	0.0 0.0 0.0 0.0 0.0 0.0) 2) 2) 2) 3) 3) 3) 3	263.0 276.1 292.1 300.9 304.2 303.5	184 242 362 482 602 722	
180 240 360 480 600 720 960 1440	min Summer min Summer min Summer min Summer min Summer min Summer min Summer	24.424 19.389 13.924 11.018 9.182 7.908 6.245		0 2 0 2 0 2 0 3 0 3 0 3 0 2 0 2 0 2	263.0 276.1 292.1 300.9 304.2 303.5 296.1	184 242 362 482 602 722 960	
180 240 360 480 600 720 960 1440 2160 2880	min Summer min Summer min Summer min Summer min Summer min Summer min Summer min Summer min Summer min Summer	24.424 19.389 13.924 11.018 9.182 7.908 6.245 4.471 3.197 2.518) 2) 2) 2) 3) 3) 3) 3) 3) 3) 3) 3) 3) 3) 3) 4	263.0 276.1 292.1 800.9 804.2 803.5 296.1 279.3 432.6 452.0	184 242 362 482 602 722 960 1256 1624 2020	
180 240 360 480 600 720 960 1440 2160 2880 4320	min Summer min Summer	24.424 19.389 13.924 11.018 9.182 7.908 6.245 4.471 3.197 2.518 1.796) 2) 2) 2) 3) 3) 2) 3) 2) 2) 2) 4) 4	263.0 276.1 292.1 800.9 804.2 803.5 296.1 279.3 132.6 152.0 175.6	184 242 362 482 602 722 960 1256 1624 2020 2812	
180 240 360 480 600 720 960 1440 2160 2880 4320 5760	min Summer min Summer	24.424 19.389 13.924 11.018 9.182 7.908 6.245 4.471 3.197 2.518 1.796 1.413		D 2 D 2 D 2 D 3 D 3 D 2 D 2 D 2 D 4 D 4 D 5	263.0 276.1 292.1 300.9 304.2 303.5 296.1 279.3 132.6 152.0 175.6 518.5	184 242 362 482 602 722 960 1256 1624 2020 2812 3584	
180 240 360 480 600 720 960 1440 2160 2880 4320 5760 7200	min Summer min Summer	24.424 19.389 13.924 11.018 9.182 7.908 6.245 4.471 3.197 2.518 1.796 1.413 1.172		D 2 D 2 D 2 D 3 D 3 D 2 D 2 D 4 D 4 D 5 D 5	263.0 276.1 292.1 300.9 304.2 303.5 296.1 279.3 132.6 152.0 175.6 518.5 537.2	184 242 362 482 602 722 960 1256 1624 2020 2812 3584 4328	
180 240 360 480 600 720 960 1440 2160 2880 4320 5760 7200 8640	min Summer min Summer	24.424 19.389 13.924 11.018 9.182 7.908 6.245 4.471 3.197 2.518 1.796 1.413 1.172 1.006		0) 2 0) 2 0) 2 0) 3 0) 3 0) 3 0) 2 0) 4 0) 4 0) 4 0) 5 0) 5 0) 5	263.0 276.1 292.1 300.9 304.2 303.5 296.1 279.3 132.6 152.0 175.6 518.5 537.2 552.0	184 242 362 482 602 722 960 1256 1624 2020 2812 3584 4328 5096	
180 240 360 480 600 720 960 1440 2160 2880 4320 5760 7200 8640 10080	min Summer min Summer	24.424 19.389 13.924 11.018 9.182 7.908 6.245 4.471 3.197 2.518 1.796 1.413 1.172 1.006 0.884		D 2 D 2 D 2 D 3 D 3 D 2 D 2 D 4 D 4 D 5 D 5 D 5 D 5	263.0 276.1 292.1 300.9 304.2 303.5 296.1 279.3 432.6 452.0 475.6 518.5 537.2 552.0 562.9	184 242 362 482 602 722 960 1256 1624 2020 2812 3584 4328 5096 5760	
180 240 360 480 600 720 960 1440 2160 2880 4320 5760 7200 8640 10080 15	min Summer min Summer	24.424 19.389 13.924 11.018 9.182 7.908 6.245 4.471 3.197 2.518 1.796 1.413 1.172 1.006 0.884		2) 2 2) 2 2) 2 3) 3 3) 3 3) 2 2) 2 2) 2 2) 2 2) 2 2) 4 4) 4 5) 5 5) 5 5) 5 5) 5	263.0 276.1 292.1 300.9 304.2 303.5 296.1 279.3 132.6 152.0 175.6 518.5 537.2 552.0	184 242 362 482 602 722 960 1256 1624 2020 2812 3584 4328 5096	

24 High StreetMAIN STREET, HARTFORDWhittlesfordPOSITIVE DISCHARGE - FULL DEVCB22 4LT1 IN 100 YEAR PLUS 40% C.CDate 20/08/2018 11:14Designed by M.J.BFile 1506 - Positive DischarChecked byMicro DrainageSource Control 2017.1.2	
CB22 4LT1 IN 100 YEAR PLUS 40% C.CDate 20/08/2018 11:14Designed by M.J.BFile 1506 - Positive DischarChecked by	
Date 20/08/2018 11:14 Designed by M.J.B File 1506 - Positive Dischar Checked by	1
File 1506 - Positive Dischar Checked by	Mission
File 1506 - Positive Dischar Checked by	
	Drainage
<u>Summary of Results for 100 year Return Period (+40%)</u>	
Storm Max Max Max Max Status	
Event Level Depth Control Volume	
(m) (m) (1/s) (m ³)	
60 min Winter 8.319 0.319 2.0 239.4 O K	
120 min Winter 8.373 0.373 2.0 279.7 O K	
180 min Winter 8.401 0.401 2.0 300.9 O K	
240 min Winter 8.419 0.419 2.0 314.2 O K	
360 min Winter 8.439 0.439 2.0 329.5 O K 480 min Winter 8.452 0.452 2.0 338.7 O K	
600 min Winter 8.452 0.452 2.0 338.7 O K	
720 min Winter 8.462 0.462 2.0 346.7 O K	
960 min Winter 8.463 0.463 2.0 347.3 O K	
1440 min Winter 8.452 0.452 2.0 338.7 O K	
2160 min Winter 8.425 0.425 2.0 318.7 O K	
2880 min Winter 8.399 0.399 2.0 299.5 O K	
4320 min Winter 8.344 0.344 2.0 257.8 O K	
5760 min Winter 8.281 0.281 2.0 211.1 O K	
7200 min Winter 8.228 0.228 2.0 171.1 O K 8640 min Winter 8.183 0.183 2.0 137.0 O K	
10080 min Winter 8.146 0.146 2.0 109.5 O K	
Storm Rain Flooded Discharge Time-Peak Event (mm/hr) Volume Volume (mins)	
$(m^3) \qquad (m^3)$	
60 min Winter 56.713 0.0 230.5 64 120 min Winter 33.583 0.0 269.6 122	
120 min Winter33.5830.0269.6122180 min Winter24.4240.0289.9180	
240 min Winter 19.389 0.0 301.9 240	
360 min Winter 13.924 0.0 312.4 358	
480 min Winter 11.018 0.0 313.4 474	
600 min Winter 9.182 0.0 310.2 590	
720 min Winter 7.908 0.0 306.7 704	
960 min Winter 6.245 0.0 299.7 932	
960 min Winter6.2450.0299.79321440 min Winter4.4710.0285.91358	
960 min Winter6.2450.0299.79321440 min Winter4.4710.0285.913582160 min Winter3.1970.0483.31708	
960 min Winter6.2450.0299.79321440 min Winter4.4710.0285.91358	
960 min Winter6.2450.0299.79321440 min Winter4.4710.0285.913582160 min Winter3.1970.0483.317082880 min Winter2.5180.0503.82164	
960 min Winter6.2450.0299.79321440 min Winter4.4710.0285.913582160 min Winter3.1970.0483.317082880 min Winter2.5180.0503.821644320 min Winter1.7960.0518.831085760 min Winter1.4130.0581.039127200 min Winter1.1720.0602.14680	
960minWinter6.2450.0299.79321440minWinter4.4710.0285.913582160minWinter3.1970.0483.317082880minWinter2.5180.0503.821644320minWinter1.7960.0518.831085760minWinter1.4130.0581.039127200minWinter1.1720.0602.146808640minWinter1.0060.0619.05360	
960 min Winter6.2450.0299.79321440 min Winter4.4710.0285.913582160 min Winter3.1970.0483.317082880 min Winter2.5180.0503.821644320 min Winter1.7960.0518.831085760 min Winter1.4130.0581.039127200 min Winter1.1720.0602.14680	
960 min Winter6.2450.0299.79321440 min Winter4.4710.0285.913582160 min Winter3.1970.0483.317082880 min Winter2.5180.0503.821644320 min Winter1.7960.0518.831085760 min Winter1.4130.0581.039127200 min Winter1.1720.0602.146808640 min Winter1.0060.0619.05360	
960 min Winter6.2450.0299.79321440 min Winter4.4710.0285.913582160 min Winter3.1970.0483.317082880 min Winter2.5180.0503.821644320 min Winter1.7960.0518.831085760 min Winter1.4130.0581.039127200 min Winter1.1720.0602.146808640 min Winter1.0060.0619.05360	
960 min Winter6.2450.0299.79321440 min Winter4.4710.0285.913582160 min Winter3.1970.0483.317082880 min Winter2.5180.0503.821644320 min Winter1.7960.0518.831085760 min Winter1.4130.0581.039127200 min Winter1.1720.0602.146808640 min Winter1.0060.0619.05360	
960minWinter6.2450.0299.79321440minWinter4.4710.0285.913582160minWinter3.1970.0483.317082880minWinter2.5180.0503.821644320minWinter1.7960.0518.831085760minWinter1.4130.0581.039127200minWinter1.1720.0602.146808640minWinter1.0060.0619.05360	

MTC Engineering Ltd	Page 3	
24 High Street	MAIN STREET, HARTFORD	
Whittlesford	POSITIVE DISCHARGE - FULL DEV	Y
CB22 4LT	1 IN 100 YEAR PLUS 40% C.C	Micro
Date 20/08/2018 11:14	Designed by M.J.B	
File 1506 - Positive Dischar	Checked by	Diamaye
Micro Drainage	Source Control 2017.1.2	

<u>Rainfall Details</u>

Rainfall Model	FSR	Winter Storms Yes
Return Period (years)	100	Cv (Summer) 0.750
Region	England and Wales	Cv (Winter) 0.840
M5-60 (mm)	20.000	Shortest Storm (mins) 15
Ratio R	0.450	Longest Storm (mins) 10080
Summer Storms	Yes	Climate Change % +40

<u>Time Area Diagram</u>

Total Area (ha) 0.513

Time	(mins)	Area		
From:	To:	(ha)		

0 4 0.513

MTC Engineering Ltd						Page 4
24 High Street		MAIN ST	REET, HA	ARTFORD		
Whittlesford		POSITIV	E DISCHA	ARGE - FUL	L DEV	4
CB22 4LT		1 IN 10	O YEAR H	PLUS 40% C	.C	- Com
Date 20/08/2018 11:1	4	Designe	d by M.J	J.B		MILLO
File 1506 - Positive	Dischar					Urainage
Micro Drainage			=	2017.1.2		
J	Storage is C <u>Tank</u> Invo Depth (m) Ar 0.000 <u>Hydro-Brake@</u> Uni- Design	or Pond ert Level rea (m²) De 750.0 D Optimum t Reference gn Head (m Flow (1/s Flush-Flo ²	er Level <u>Structu</u> (m) 8.000 epth (m) 0.500 <u>Outflor</u> MD-SHE-) M Minimi e	<u>re</u> Area (m²) 750.0 <u>w Control</u> 0075-2000-04	0.475 2.0 lculated	
	utlet Pipe Dia ed Manhole Dia)) Flow (l/s)	8.000 100 1200	
	sign Point (C an Flow over	Flush-Flo™ Kick-Flo®	0.142	2 2.0		
The hydrological calcu the Hydro-Brake® Optim than a Hydro-Brake Opt invalidated Depth (m) Flow (l/s)	uum as specifi imum® be util	ed. Shoul	d anothe: these sto	r type of co orage routin	ntrol dev g calcula	ice other tions will be
0.100 2.0	1.200	3.1	3.000	4.7	7.000	7.0
0.200 2.0	1.400	3.3	3.500	5.0	7.500	7.3
0.300 1.8	1.600	3.5	4.000	5.3	8.000	7.5
0.400 1.9	1.800	3.7	4.500	5.6	8.500	
0.500 2.0	2.000	3.9	5.000	5.9	9.000	
0.800 2.2	2.200	4.0	6.000	6.5	2.000	0.2
1.000 2.8	2.600	4.4	6.500	6.8		
					9.500	8.2
	©1982	-2017 XP	Solutic	ons		



· · .*

James Lloyd Huntingdonshire District Council Pathfinder House St Mary's Street Huntingdon Cambridgeshire PE29 3TN Our ref: Your ref:

AC/2016/124826/01-L01 16/00597/FUL

Date:

06 September 2016

Dear Mr Lloyd

RESUBMISSION OF WITHDRAWN APPLICATION HDC REF 15/01172/FUL PROPOSED ERECTION OF TWO DETACHED DWELLINGS WITH GARAGES. 2 OLD HOUGHTON ROAD, HARTFORD

Thank you for referring the above application which was received on 18 August 2016.

A copy of the subsequent decision notice would be appreciated.

We have reviewed the FRA submitted and have the following comments to make:

The site is currently within defended flood zone 3 of the Environment Agency's Flood Map. However since we previously commented on this planning application in August 2015 we have completed and released the outputs to our Lower Ouse Modelling Project. The outputs of this modelling project now place the site into flood zone 1. The updated Flood Map will be published later this year to reflect these changes.

In light of these changes we have no objection on flood risk grounds to the proposed development in relation to main river flooding though would suggest raising the finished floor levels to 9.55m AOD as stated in the FRA.

All surface water from roofs shall be piped direct to an approved surface water system using sealed downpipes. Open gullies should not be used.

Only clean, uncontaminated surface water should be discharged to any soakaway, watercourse or surface water sewer.

Environment Agency (East Anglia area), Sustainable Places Team, Bromholme Lane, Brampton, Huntingdon, Cambridgeshire, PE28 4NE Email: planning_liaison.anglian_central@environment-agency.gov.uk Customer services line: 03708 506 506



Cont/d..

Where soakaways are proposed for the disposal of uncontaminated surface water, percolation tests should be undertaken, and soakaways designed and constructed in accordance with BRE Digest 365 (or CIRIA Report 156), and to the satisfaction of the Local Authority. The maximum acceptable depth for soakaways is 2 metres below existing ground level. Soakaways must not be located in contaminated areas. If, after tests, it is found that soakaways do not work satisfactorily, alternative proposals must be submitted.

Surface water from roads and impermeable vehicle parking areas shall be discharged via trapped gullies.

Anglian Water Services Ltd. should be consulted by the Local Planning Authority and be requested to demonstrate that the sewerage and sewage disposal systems serving the development have sufficient capacity to accommodate the additional flows, generated as a result of the development, without causing pollution or flooding. If there is not capacity in either of the sewers, the Agency must be reconsulted with alternative methods of disposal.

Site operators should ensure that there is no possibility of contaminated water entering and polluting surface or underground waters.

Yours sincerely

- - - **-**

Mrs Dawn Porter Sustainable Places Planning Advisor

Direct dial 020302 51819 Direct e-mail Planning_Liaison.Anglian_Central@environment-agency.gov.uk

Environment Agency (East Anglia area). Sustainable Places Team, Bromholme Lane, Brampton, Huntingdon, Cambridgeshire, PE28 4NE Email: planning_liaison.anglian_central@environment-agency.gov.uk Customer services line: 03708 506 506

